

# REQUEST FOR PROJECT/PROGRAMME FUNDING FROM THE ADAPTATION FUND

The annexed form should be completed and transmitted to the Adaptation Fund Board Secretariat by email or fax.

Please type in the responses using the template provided. The instructions attached to the form provide guidance to filling out the template.

Please note that a project/programme must be fully prepared (i.e., fully appraised for feasibility) when the request is submitted. The final project/programme document resulting from the appraisal process should be attached to this request for funding.

Complete documentation should be sent to:

The Adaptation Fund Board Secretariat 1818 H Street NW MSN P4-400 Washington, D.C., 20433 U.S.A

Fax: +1 (202) 522-3240/5

Email: afbsec@adaptation-fund.org

## **TABLE OF CONTENTS**

Table of contents2	
Abbreviations6	
PART I: PROJECT/PROGRAMME INFORMATION7	
Project Background and Context:	8
Project Overview	8
Background Context	9
Geographical Context	9
Economic Context	10
Climate Change Context	12
Current climate	12
Changing climate	13
Future climate	13
Climate Change impacts and habitability of low-lying atolls	15
Water Resources	16
Sanitation and Hygiene	19
Project focus area	21
Lessons learned and reflected in the Project design	25
Project Beneficiaries	26
Island coordination process	27
Beneficiaries	28
Project / Programme Objectives	30
Project / Programme Components and Financing	34
PART II: PROJECT / PROGRAMME JUSTIFICATION37	
A. Project Components	37
Component 1: Establishing the evidence-base for water and sanitation interventions at the island and village level	
Activity 1.1. Sea level rise, inundation and erosion hazard assessment and island/reef morphology data collection	44
1.1.1. Updating and expanding information on tides, sea-level variability and SLR, wind-waves and associated sea-level extremes	45
1.1.2. Collect high-resolution topographic and bathymetric data	45
1.1.3. Calculate current and future inundation and erosion hazards	45

1.1.4. Facilitate data inputs into a groundwater hydrological model	46
Activity 1.2. Climate change and impacts assessments	46
Activity 1.3. Implement a hydrological measurement, monitoring and risk assembled modelling program for the island	
1.3.1. Undertaking a data review	47
1.3.2. Hydrological measurement and monitoring programme	48
1.3.3. Data analyses and interpretation for water balances and conceptual	models48
Activity 1.4. Implementing a coordinated water quality monitoring framework .	49
1.4.1. Assessment of current water quality monitoring and reporting including setting	_
1.4.2. Develop improved evidence on contamination sources and contamin options	
Activity 1.5. Collating evidence and analysing options for water management	52
Activity 1.6. Weather and climate services to strengthen climatic conditions in	formation53
Component 2: Water harvesting and supply systems in the outer islands	58
Activity 2.1: Assessing current water harvesting and supply systems and imp 'early win' interventions	
2.1.1. Assessment and survey of water and sanitation infrastructure and co	onditions61
2.1.2. Securing safe water through improving current water infrastructure	61
Activity 2.2. Implementation of long-term options for water harvesting and sup the target islands	
Activity 2.3. Determining the sustainability of water and sanitation programme change adaptation	
Component 3: Piloting sanitation approaches in the outer islands	64
Activity 3.1. Identifying, testing and evaluating culturally appropriate sanitation	
Activity 3.2. Implementing approaches aimed at inducing long-term changes and practices in water, sanitation and hygiene	
Component 4: Strengthening coordination mechanisms for water resource man Government, Island and Village level	
Activity 4.1. Empowering community and government in joint decision-making	g70
4.1.1 Baseline mapping of decision-making practices in previous projects	72
4.1.2. Co-design of the decision-making framework	72
4.1.3. Piloting and evaluation of the collaborative decision-making approac  Outer Islands	

	4.1.4. Establishing a Government of Kiribati monitoring framework of water needs a the outer islands	
	Activity 4.2. Developing Outer Island Drought Response Plans	
	Activity 4.3. Developing Outer Island Water Safety Plans	
	Activity 4.4. Developing Outer Island Asset Management Plans	80
С	component 5: Facilitating the sustainability of project outcomes into the outer islands a	
th	ne national level	82
	Activity 5.1. Embedding gender and social inclusion across all project activities	82
	Activity 5.2. Community engagement, Knowledge Management and Outreach	83
	Activity 5.3. Establishing effective data management mechanisms	84
В	Economic, social and environmental benefits	85
	Economic Benefits	85
	Social Benefits	86
	Environmental Benefits	87
	Project Compliance with the Environment and Social Policy of the Adaptation Fund	87
С	Cost Effectiveness	88
D	Consistency with national strategies	89
Е	Technical Standards	91
F	Project Duplication	94
G	6. Learning and Knowledge Management	95
Н	I. Stakeholder Consultative Process	96
I.	Justification for Funding Request	97
J.	. Sustainability	98
K	Environmental and Social Impacts and Risks	99
PAF	RT III: IMPLEMENTATION ARRANGEMENTS106	
Α	. Project Implementation Arrangements	106
	Project Institutional and Implementation Arrangements	106
	Project Implementing Agency	106
	Project Executing Agency	106
	Project Management Unit	106
	Implementation Partners	109
	Implementation of Activities within the Outer Islands	109
	Project Forums	110
G	Sovernance Structure	110

Project Steering Committee	110
Island Councils	111
Project administration mechanisms	112
Financial Management and Disbursements	112
B. Financial and Project Risk Management	114
C. Environmental and Social Risk Management	114
D. Monitoring and evaluation arrangements	116
Monitoring and Evaluation Approach	116
M&E Roles and Responsibilities	121
M&E Budget	122
E. Project Results Framework	122
M&E Implementation Plan and Reporting	132
F. Alignment of the Project with the AF Results Framework	132
G. Project Budget	134
H. Disbursement Schedule	145
PART IV: ENDORSEMENT BY GOVERNMENT AND CERTIFICATION BY THE	4.40
IMPLEMENTING ENTITY	
ANNEXES	
Annex A. Gender Strategy and Action Plan	
Annex B. Key policies and Project linkages	
Annex C. Environmental and Social Management Plan	
Annex D. Risk Management Plan	
Annex E. Key Evaluation Questions	
Annex F. Indicative Methods for Complexity-Aware Monitoring	
Annex G. Indicative Reporting Template	
Annex H. Government of Kiribati 'No objection letter'	
Bibliography	. 260

## **ABBREVIATIONS**

ADB	Asian Development Bank
AF	Adaptation Fund
BOM	Australian Bureau of Meteorology
CFD	Climate Finance Division, Ministry of Finance
CLTS	Community-led total sanitation
CSIRO	Commonwealth Scientific and Industrial Research Organisation
ENSO	El Niño-Southern Oscillation
GCF	Green Climate Fund
GDP	Gross Domestic Product
GS&AP	Gender Strategy and Action Plan
IPCC	Intergovernmental Panel on Climate Change
KIRIWATSAN	Kiribati Water and Sanitation Project
KM	Knowledge Management
KV20	Kiribati Vision 2020
LDC	Least Developed Countries
MDG	Millennium Development Goals
MISE	Ministry of Infrastructure and Sustainable Energy
MELAD	Ministry of Environment, Lands and Agricultural Development
MoH	Ministry of Health
MWYSA	Ministry of Women, Youth and Social Affairs
OD	Open defecation
ODF	Open defecation free
RERF	Kiribati Revenue Equalization Reserve Fund
SPCZ	South Pacific Convergence Zone
SPREP	Secretariat of the Pacific Regional Environment Programme
SST	Sea surface temperature
UNDP	United Nations Development Programme
WASH	Water and Sanitation, Hygiene
WHO	World Health Organisation



## PROJECT/PROGRAMME PROPOSAL TO THE ADAPTATION FUND

### PART I: PROJECT/PROGRAMME INFORMATION

Project/Programme Category: Regular Project

Country: Republic of Kiribati

**Title of Project/Programme**: Enhancing the resilience of the outer islands of

Kiribati

Type of Implementing Entity: Regional Implementing Entity

Implementing Entity: Secretariat of the Pacific Regional Environment

Programme

**Executing Entity/ies**: Ministry of Infrastructure and Sustainable

Energy, Republic of Kiribati

**Amount of Financing Requested**: USD 9,974,655

## **Project Background and Context:**

Provide brief information on the problem the proposed project/programme is aiming to solve. Outline the economic social, development and environmental context in which the project would operate.

## **Project Overview**

The Republic of Kiribati is located in the Central Pacific and is one of the smallest, most remote, geographically dispersed and climate vulnerable Least Developed Countries (LDC). Comprised of 33 atolls in three groups (Gilbert Islands, Line Islands and the Phoenix Islands), these far-flung atolls are mostly less than two metres above sea level, lack surface water and soil, have fragile groundwater systems and limited terrestrial biodiversity, and are vulnerable to the impacts of climate change.

Water supply issues in Kiribati are amongst the most complex in the world, and feature among the key priorities in the Government's Kiribati Vision 2020 (KV20). Water resources in Kiribati are very vulnerable, limited and scattered and have to be protected and utilised carefully. Households in the outer islands rely on groundwater and rainwater harvesting to provide for their daily water needs including drinking, cooking and washing. However, groundwater resources and rainwater water supply are critically dependent on weather conditions, climate variability and even seawater inundation during extreme sea level events arising from a combination of high tides, storm waves and elevated regional sea levels, affecting water quality and having an increasingly negative impact on health.

Kiribati is among the Pacific Island Countries that did not attain the MDG sanitation target to "halve, by 2015, the proportion of people without sustainable access to safe drinking-water and basic sanitation". The World Health Organisation's most recent analysis of the status of sanitation, drinking water, and hygiene in the Pacific Island Countries concludes that few basic principles should orient the water and sanitation sector in the years to come. First, water and sanitation solutions need to be sustainable, safe, and not adversely impact fragile water resources. Second, more needs to be done to empower small, isolated and informal communities to safely and sustainably manage their own drinking-water, sanitation and hygiene. Third, a significant increase in support is required to strengthen the capacity of Pacific island governments, utilities and communities to manage sustainable water and sanitation services in the face of human and financial resource constraints. Finally, safe and sustainable water and sanitation solutions are vital to strengthen and maintain the resilience of Pacific communities to the increasing threats of climate variability, climate change and natural hazards<sup>1</sup>.

This Adaptation Fund project incorporates these principles into the design in order to strengthen the resilience of the outer island communities to the threats of climate change and natural hazards. In particular, the proposal focuses upon: the implementation of evidence-based driven interventions aimed at delivering equitable access to sustainable and safe water and; developing and implementing mechanisms designed to empower outer island communities and the Government of Kiribati to make joint decisions on water resources and sustainably manage and maintain the water resources and sanitation.

https://iris.wpro.who.int/bitstream/handle/10665.1/13130/9789290617471\_eng.pdf

8

<sup>&</sup>lt;sup>1</sup> Source: WHO, UNICEF, SPC and UN Habitat. 2015. Sanitation, drinking-water and health in Pacific island countries: 2015 update and future outlook.

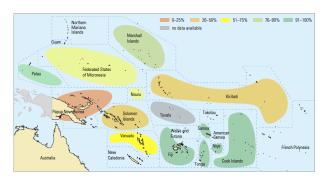


Figure 2. Improved sanitation coverage in the Pacific region (2015)

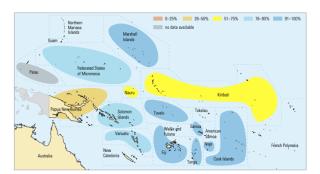


Figure 2. Improved drinking water coverage in selected rural areas of the Pacific region (2015)

## **Background Context**

## **Geographical Context**

The Republic of Kiribati is comprised of 33 atolls in three groups – the Gilbert Islands, Line Islands and the Phoenix Islands (Figure 3), totaling 811 square kilometres of land distributed over 3.5 million square kilometres of ocean. The islands are mostly less than two metres above sea level, vulnerable to the impacts of climate change, lack surface water, have fragile groundwater systems, and have no soil and limited terrestrial biodiversity.

Of the 33 islands, 21 are inhabited with more than half of the population residing in the Gilbert Islands. In 2015 the population of Kiribati was 110,136 people and 17,772 households, with the average size of households of six people. Males comprise 54,096 and females 56,040 of the population. Of this, approximately 57 percent or 63,017 people live in the main atoll of Tarawa (i.e. North Tarawa, South Tarawa and Betio) in the Gilbert Group<sup>2</sup>.

The island atolls of Kiribati support a rich culture that relies heavily on a diverse and healthy marine environment for its survival. As self-contained systems, islands are living laboratories for evolution – each one holds an irreplaceable piece of Kiribati's natural inheritance. Because of their isolation these islands support more rare and endangered species per capita than most other places in the world. Kiribati's ocean waters are amongst the most productive and least polluted on earth, it has one of the largest stocks of tuna and related pelagic species that underpins its national economy<sup>3</sup>.

Since it was first settled, the people of Kiribati have relied on their natural resources for survival. An estimated 80 percent of the population primarily lives a subsistence life style, a dependency on the marine environment for food, transport, traditional practices and economic opportunity. On atolls the terrestrial environment is more limited but it is essential for water, food and shelter<sup>4</sup>.

9

<sup>&</sup>lt;sup>2</sup> 2015 Population and Housing Census

<sup>&</sup>lt;sup>3</sup> Integrated Environment Policy 2012, Government of Kiribati

<sup>&</sup>lt;sup>4</sup> Ibid

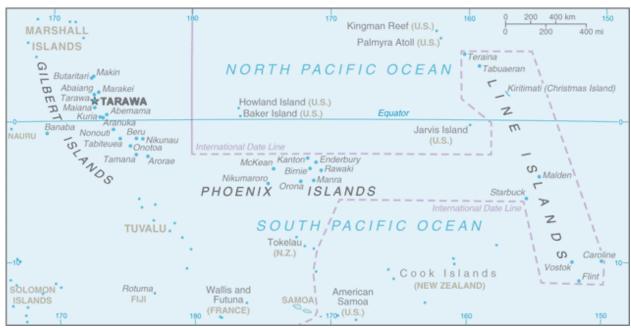


Figure 3. Republic of Kiribati map

The capital of Kiribati is South Tarawa, which provides opportunities for cash employment and consumption, as well as access to higher education and specialist social services not available elsewhere in Kiribati. This has led to population growth of 5.2 percent in recent years into both North and South Tarawa. Due to the geography of the narrow and low-lying Tarawa atoll, the entire population and most of the infrastructure is concentrated along the coast, making it directly exposed to climatic threats such as global-warming induced sea level rise. Kiribati faces significant challenges due to its remoteness, lack of scale and vulnerability to external shocks and environmental stress.

Kiribati relies heavily on fishing revenue and remittances from citizens employed abroad, mainly seafarers. A UNDP study of poverty in Kiribati showed the highest incidence of basic needs poverty occurred in South Tarawa, affecting 18.3 percent of households and 24.2 percent of the population. This is the highest poverty rate in the Pacific. Moreover, as much as 66 percent of the population is at risk of falling into extreme poverty, and this risk is amplified by the effects of climate change on freshwater supply, health and sanitation and coastal infrastructure. With a Gini coefficient of 0.39, inequality in Kiribati is relatively low in international comparison. Expenditures of the richest quintile of households are 4.7 times expenditures of the poorest quintile.

#### **Economic Context**

Kiribati faces significant economic and service delivery challenges. In addition to being one of the most vulnerable countries in the world, and one of the most affected by climate change, other challenges stem from a highly dispersed population, remoteness to major markets, lack of arable land, a narrow economic base and the dual problems of sparse outer island communities and heavy overcrowding in the capital<sup>5</sup>. The revenue of Kiribati is drawn primarily from five main sources: (i) the sale of fishing licenses with revenue from access fees increasing from US\$29.1 million in 2011 or 17 percent of GDP to US\$197.8 million in 2015 or 88 percent of GDP<sup>67</sup> (Figure

10

\_\_\_

<sup>&</sup>lt;sup>5</sup> Webb, J., 2019, Kiribati: 2019 economic survey

<sup>&</sup>lt;sup>6</sup> The value of a purse seine fishing day license increased from US\$1,350 in 2011 to US\$8,000 in 2016 (Webb 2019)

<sup>&</sup>lt;sup>7</sup> Webb, J., 2019, Kiribati: 2019 economic survey

4); (ii) official development assistance; (iii) The Kiribati Revenue Equalization Reserve Fund (RERF); (iv) general taxation; and, (v) tariffs paid by households for services. Again, the high dependency on donor contributions and vulnerability to external economic and environmental factors add to the challenges faced by the country, and more specifically the infrastructure sector.

In terms of the overall economy, reliance on fishing dominates, accounting for 26.1 percent of the Kiribati economy, with government consumption accounting for 25.7 percent and construction at 20.7 percent – the latter two funded through increases in fisheries revenue and donor programs<sup>8</sup>.

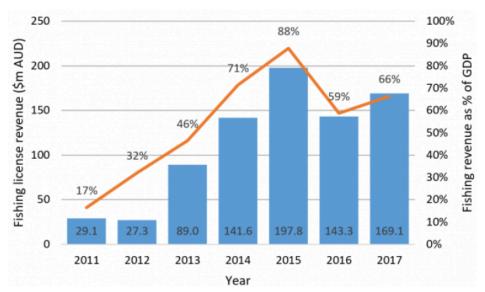


Figure 4. Fishing license revenue in Kiribati 2011-2017 Source: Kiribati's unique economic structure (Webb 2019)

The role of the public sector in Kiribati is an important driver, accounting for more than half of the estimated gross domestic product (GDP). The general level of demand is largely determined by the government's recurrent budget, half of which is funded by access license fees paid by foreign fishing vessels to catch tuna in Kiribati's exclusive economic zones and by earnings of Kiribati's reserve fund invested in overseas financial markets. Total demand draws in close to \$100 million of imports yearly, while yearly exports of goods are valued at around \$5 million<sup>9</sup>. The balance of payments current account is sustained by factor income from abroad (i.e., tuna vessel fishing licenses, seafarers" remittances, and investment earnings) and grants received by government, churches, and other non-government organizations.

A whole-of-island approach is being pursued by the government to address the impacts of climate change and related sea-level rise and environmental issues in Kiribati. The effects of climate change are major challenges against developmental efforts which will require capacity building at all levels to manage and improve environmental, social and economic sustainability. In order to build island resilience to the adverse impacts and extreme events of climate change and in parallel with achieving the common development goals of Kiribati, the country relies mostly on external

11

<sup>&</sup>lt;sup>8</sup> Webb, J., 2019, Kiribati: 2019 economic survey

<sup>&</sup>lt;sup>9</sup> Ibid

aid (donors) to finance its adaptation measures towards climate change as the country is unable to meet the costs of adaptation on its own.

An economic evaluation of the costs of climate change related risks has been estimated to be 35% of Kiribati GDP. The estimate considers only the potential impacts of climate change on the coastal zone (US\$7-\$13 million a year) and water resources (US\$1-\$3 million a year)<sup>10</sup>.

## **Climate Change Context**

#### Current climate<sup>11</sup>

### **Temperature**

Kiribati has a hot, humid tropical climate, with air temperatures very closely related to the temperature of the oceans surrounding the small islands and atolls. Across Kiribati the average temperature is relatively constant year-round. Changes in the temperature from season to season are no more than about 1°C.

#### Rainfall

The driest and wettest periods in the year vary from location to location. At Tarawa, in the west, the driest six-month period begins in June, with the lowest mean rainfall in October. The wet season usually lasts from around November to April. At Kiritimati, 2000km to the east, the wet season is from January to June and it is much drier than Tarawa.

Rainfall in Kiribati is affected by the movement of the South Pacific Convergence Zone and the Intertropical Convergence Zone. They extend across the South Pacific Ocean from the Solomon Islands to the east of the Cook Islands, and across the Pacific just north of the equator, respectively (Figure 3). These bands of heavy rainfall are caused by air rising over warm water where winds converge, resulting in thunderstorm activity.

### Year-to-year variability

Kiribati's climate varies considerably from year to year due to the El Niño-Southern Oscillation. This is a natural climate pattern that occurs across the tropical Pacific Ocean and affects weather around the world. There are two extreme phases of the El Niño-Southern Oscillation: El Niño and La Niña. There is also a neutral phase. Across Kiribati, El Niño events tend to bring wetter, warmer conditions than normal. In the wettest years Tarawa has received more than 4000 mm, while in the driest years as little as 150 mm of rain has fallen.

#### **Droughts**

Droughts can be very severe and are usually associated with La Niña events. Average annual rainfall in Tarawa is approximately 2100mm with just over 900mm received between May and October. From July 1988 to December 1989 only 205 mm of rain fell, while from August 1998 to February 1999 total rainfall was 95 mm. The recent drought from April 2007 to early 2009 severely affected water supplies in the southern Gilbert Islands and Banaba. During this period groundwater became brackish and the leaves of most plants turned yellow.

Past La Niña events have shown that the impacts of droughts can be very severe in Kiribati. For example, in 1971, 1985, 1998 and 1999, annual rainfall was less than 750mm. The recent drought from April 2007 to early 2009 severely affected the southern Kiribati islands and Banaba. During this period, copra production significantly declined, depressing the outer island economies which

-

<sup>&</sup>lt;sup>10</sup> Webb, J., 2019, Kiribati: 2019 economic survey

<sup>&</sup>lt;sup>11</sup> PACCSAP 2015

rely on copra as the main income source. The groundwater also turned brackish and the leaves of most plants turned yellow. During the 1970–1971 drought, a complete loss of coconut palms was reported at Kenna village on Abemama in central Kiribati.

## Changing climate<sup>12</sup>

Annual and seasonal maximum and minimum temperatures have increased steadily in Tarawa since the 1950s, with maximum temperatures having increased at a rate of 0.13°C per decade. These temperature increases are consistent with the global pattern of warming.

Rainfall data in the current climate shows a high degree of variability across Kiribati, with a clear increasing trend in wet season rainfall in Kiritimati, but no clear trend at Tarawa. Indeed, there has been substantial variation in rainfall from year to year at both sites since the 1940s. The risk of major disruption to Pacific rainfall due to El Niño–Southern Oscillation (ENSO) variability has already increased, and this risk increases further this century, even if global warming is restricted to 2°C (Cai et al, 2015; Power et al 2017; Wang et al 2017). More specifically according to Liu et al (2017), climate change is driving increased variability in the Central Pacific ENSO, including hydrological impacts, and it is plausible that the extreme ENSO events of the first two decades of the 21st century will continue. Climate change will thus bring a more extreme and unpredictable climate to the communities in Kiribati.

Other impacts of climate change include increasing sea-level rise. As ocean water warms it expands causing the sea level to rise. The melting of glaciers and ice sheets also contributes to sea-level rise. Satellite data indicate the sea level has risen across Kiribati by 1–4 mm per year since 1993, compared to the global average of 2.8–3.6 mm per year. It is also noted that sea-level rise naturally fluctuates from year to year and decade to decade as a result of phenomena such as the El Niño-Southern Oscillation.

Ocean acidification has also been increasing in the Pacific, including around Kiribati. About one-quarter of the carbon dioxide emitted from human activities each year is absorbed by the oceans. As the extra carbon dioxide reacts with sea water it causes the ocean to become slightly more acidic. This impacts the growth of corals and organisms that construct their skeletons from carbonate minerals. These species are critical to the balance of tropical reef ecosystems, and coral reefs also provide critical protection from coastal erosion and inundation due to storm events and wind-driven waves. Data show that since the 18th century the level of ocean acidification has been slowly increasing in Kiribati's waters.

#### Future climate<sup>13</sup>

Projections for all greenhouse gas emissions scenarios indicate that the annual average air temperature and sea-surface temperature will increase in the future in Kiribati. By 2030, under a very high emissions scenario (so-called 'business as usual'), this increase in temperature is projected to be in the range of 0.5–1.2°C. Later in the century the range of projected temperature increase under the different scenarios broadens. Increases in average temperatures will also result in a rise in the number of (temperature extremes) hot days and warm nights and a decline in cooler weather (see Table 1 for the Gilbert Islands).

-

<sup>&</sup>lt;sup>12</sup> PACCSAP, 2015

<sup>&</sup>lt;sup>13</sup> PACCSAP, 2015

Table 1. Projected changes in the annual average surface air temperature for Kiribati

Gilbert Islands	2030 (°C)	2050 (°C)	2070 (°C)	2090 (°C)
Very low emissions scenarios	0.4-1.0	0.6-1.5	0.5-1.4	0.6-1.5
Low emissions scenario	0.4-1.2	0.6-1.7	0.8-2.1	1.1-2.5
Medium emissions scenario	0.4-1.0	0.7-1.6	0.9-2.3	1.1-2.9
Very high emissions scenario	0.6-1.2	1.0-2.2	1.5-3.5	2.1-4.5

Note: Values represent 5-95% of the range of the models and are relative to the period 1986-2005.

Almost all of the global climate models project an increase in average annual and seasonal rainfall over the course of the 21st century. This increase is projected to be greater in the Gilbert Islands and lower in the Line Islands. However, there is some uncertainty in the rainfall projections and not all models show consistent results. Droughts are projected to become less frequent throughout this century and projections show extreme rainfall days are likely to occur more often and be more intense.

Sea level is expected to continue to rise in Kiribati. By 2030, under a very high emissions scenario, this rise in sea level is projected to be in the range of 7–17 cm (see Table 2 for the Gilbert Islands). The sea-level rise combined with natural year-to-year changes will accentuate the impact of storm surges and coastal flooding. As there is still much to learn, particularly how large ice sheets such as Antarctica and Greenland contribute to sea-level rise, scientists warn larger rises than currently predicted could be possible.

Table 2. Sea-level rise projections for Kiribati

Gilbert Islands	2030 (cm)	2050 (cm)	2070 (cm)	2090 (cm)
Very low emissions scenarios	7-17	13-29	18-44	23-59
Low emissions scenario	7-16	13-30	20-47	27-66
Medium emissions scenario	7-16	13-29	19-46	28-67
Very high emissions scenario	7-17	16-33	26-56	38-87

Note: Values represent 5-95% of the range of the model results and changes are relative to the average of the period 1986-2005.

According to the Pacific Regional Environment Programme (SPREP), two small uninhabited Kiribati islets – Tebua Tarawa and Abanuea – disappeared underwater in 1999. The recent Intergovernmental Panel on Climate Change's *Global warming of 1.5°C* special report, predicts that increasing warming amplifies the exposure of small island, low-lying coastal areas and deltas

to the risks associated with sea level rise for many human and ecological systems, including increased saltwater intrusions, flooding and damage to infrastructure (IPCC 2018).

Under all four emissions scenarios the acidity level of sea waters in the Kiribati region will also continue to increase over the 21st century, with the greatest change under the very high emissions scenario. The impact of increased acidification on the health of reef ecosystems is likely to be compounded by other stressors including coral bleaching, storm damage and fishing pressure.

## Climate Change impacts and habitability of low-lying atolls <sup>14</sup>

The key climate features and variables that will particularly impact on the habitability of Kiribati as a result of climate change are:

- Changes to large-scale drivers of climate variability for the islands of Kiribati, particularly more
  extreme swings of ENSO and an intensification of the rainfall associated with ENSO, and
  possible shift in the position of the South Pacific Convergence Zone (SPCZ), which can alter
  the patterns of rainfall and drought, and bring extreme weather and more frequent intense and
  damaging rainfall events (CSIRO et al 2015);
- Increased sea surface temperatures (SSTs) and ocean acidification levels which combined will stress the coral reefs, marine ecosystems and the ecosystem services they provide which are critical to the habitability of the islands (Lenton et al 2018; Evenhuis et al 2015);
- Nonlinear interactions between sea-level rise and wave dynamics, including from distantsource waves, will lead to island overwash and severe inundation in low-lying communities of Kiribati and other low-lying Pacific atolls (Storlazzi et al 2018); and
- More extreme temperature events (BOM and CSIRO 2014), which will, directly and indirectly, impact on food and water security and human health (WHO 2015).

The IPCC (Nurse et al 2014) finds that "extreme events superimposed on a rising sea level baseline are the main drivers that threaten the habitability of low-lying islands as sea levels continue to rise". Up-to-date research points to damaging annual wave-driven overwash events by 2050, particularly under higher sea level rise scenarios (Storlazzi et al 2018). This has urgency for low lying Pacific atolls such as Kiribati as country populations are coastal, and inland retreat is not an option.

Damage from overwash and inundation will affect infrastructure, crops, gardens and fresh groundwater, and be too frequent for groundwater lens recovery. Where human activities have significantly stressed the coral reef ecosystems or the resources that underpin food and water security, environmental thresholds for habitability may be passed earlier due to the effects of climate change. This has relevance for small atoll nations such as Kiribati where the inland retreat is not an option.

Climate change will further challenge the water security goals of Kiribati as increases in temperature lead to increased demand, more frequent extreme rainfall events damage supply infrastructure, and rising sea levels and wave events lead to salt-water impacting on groundwater sources (White and Falkland 2010; Kinrade 2014). Storm-surge or wave-driven overwash is now recognised as a growing risk to groundwater lenses with rising sea levels, and research shows that lens recovery may take many months or years (Terry and Falkland 2010). A detailed PACCSAP study of the vulnerability of the Bonriki freshwater lens in Kiribati found that inundation from extreme events will impact the lens that requires 2-5 years for recovery depending on rainfall,

-

<sup>&</sup>lt;sup>14</sup> PACCSAP, 2015

but that threats from over-extraction and low rainfall recharge are more critical to the condition of the lens (Mack 2015).

The combined impacts of natural climate variability and climate change on extreme temperatures and rainfall variability will likely further stress natural resources and livelihoods of local communities, particularly in terms of water security and sanitation issues, in the outer islands.

Notwithstanding these impacts and associated modifications, the physical integrity of atoll islands more generally in the Pacific are however expected to be maintained through this century, and for some possibly increase in size as weakened and eroded coral reefs provide sediment for island-building. Dynamic changes to shorelines will occur in this timeframe, often including both accretion and erosion in one island, particularly on small, unconsolidated elongated islands and where communities have 'hardened' the coastline or removed rubble for construction purposes.

Knowledge of island landform resilience, together with likely physical climate change impacts, and thresholds of habitability informs development and adaptation in these islands. On-ground adaptation action to build climate resilience in the atoll islands has been very limited to date, and there is urgency now to enhance adaptive capacity and governance, as well as for integrated (rather than piecemeal) and long-term measures. Delayed action will only result in even more complex challenges being faced by mid-century, with increased impacts and higher costs of interventions.

### **Water Resources**

Water supply issues in the Republic of Kiribati are amongst the most complex in the world. The vulnerable, limited and scattered water resources supply more than 160 villages and two densely populated and growing urban areas<sup>15</sup>. In most islands, freshwater is limited, demand is increasing, and the quality is deteriorating under the pressure of human activities, and the uncontrolled presence of animals. Droughts are common and freshwater is often scarce, so water resources have to be protected and used carefully<sup>16</sup>.

Fresh water supplies to Outer Island households are already a growing cause for concern that the government is eager to address. Households rely on groundwater and rainwater harvesting to provide for their daily water needs including drinking, cooking and washing<sup>17</sup>. However, groundwater resources and rainwater supply are critically dependent on weather conditions, climate variability and even seawater inundation during extreme sea level events arising from a combination of high tides, storm waves and elevated regional sea levels, affecting water quality and having an increasingly negative impact on health, especially for women and infants.

There is limited food production and supplies oscillate because a significant proportion of household food supplies arrive from elsewhere by boat. Poor diets characterized by deficiencies in Vitamin A, iron and other micronutrients, result in significant health issues. Non-communicable diseases linked to poor diet, such as diabetes, are on the rise in throughout the country as in the Pacific region generally. The impact of inadequate fresh water and food supplies on households is compounded by their limited awareness of links between potable drinking water, sanitation, diet and health.

\_

<sup>&</sup>lt;sup>15</sup> National Water Resources Policy 2008, Government of Kiribati

<sup>16</sup> Ibid

<sup>&</sup>lt;sup>17</sup> Of the 11 outer islands in the Gilbert Island chain considered under this proposal, 3,466 households rely on well or groundwater and 950 households rely on rainwater for their main source of drinking water (2015 Census)

The absence of lakes and rivers makes Kiribati dependent on rainfall to maintain supplies of fresh water for the health and well-being of its citizens. On the small islands of Kiribati, water is sourced primarily from rainwater stored in tanks, and from water well extraction from the small underground freshwater aquifers beneath coral atolls. During periods of low rainfall, ground water supplies can be reduced, and there may be a significant risk of saltwater intrusion into the freshwater lens<sup>18</sup>.

As communities on outer islands in Kiribati live predominantly in traditional houses with thatched roofs, they have not been used to collecting rainwater for their domestic water supply and rainwater harvesting and storage remains an under-utilized option to provide access to safe drinking water<sup>19</sup> (UNICEF 2014).

I-Kiribati depend mostly on potable groundwater in shallow wells for their drinking water needs. For many i-Kiribati, the amount of water available for daily household use is limited to 10-15 litre per person. However, this supply of water is increasingly under threat by climate change and water quality is already compromised due to pollution from inadequate sanitation practices.

Kiribati has one of the highest rates of under-five mortality and diarrhoea in the region, mostly affecting children. Water-borne diseases are increasingly common, especially among the elderly, the young and other susceptible population groups. Diarrhoeal diseases are endemic, outbreaks of typhoid occur annually, and the country has the highest infant mortality rate in the Pacific region<sup>20</sup>.

Thin lenses of fresh groundwater floating over seawater comprise the major source of fresh water in Kiribati. Groundwater is extremely vulnerable to frequent El Nino Southern Oscillation (ENSO) related droughts, and salinization due to extreme sea-level events and sea-level rise<sup>21</sup>. The quality of the groundwater lens with respect to salinity depends on precipitation and the width of the land. Climate change will affect precipitation and the width of the land through erosion and accretion and these, in turn, determine the availability of the lens. The northern atolls have higher rainfall than those at the south, but the more southerly islands tend to be wider. Additional characteristics of atolls that affect the quality of the groundwater lens include geo-physical and biological aspects of land formation which vary from site to site.

Ideally ground water wells need to be sited away from the villages to minimize exposure to contamination. However, people find it convenient to have ground water wells within the village and households prefer to have a well dug out at or near their own house plot. Unprotected wells will always be contaminated from runoff during heavy rain. The alternative of having to fetch water from a well outside the village area will not be attractive nor is it in all cases practical. This is because sources of good ground water lenses in the vicinity of the village or over much of the island are not generally known.

Some villages are located on sites that do not have ground water lenses, either because the land is too narrow or that the water lens is very polluted as is the case on South Tarawa. For South Tarawa piped water system has been installed, distributing water throughout the stretch of about

<sup>&</sup>lt;sup>18</sup> Kiribati Adaptation Programme. Phase II: Information for Climate Risk Management – High-intensity rainfall and drought 2008

<sup>&</sup>lt;sup>19</sup> UNICEF 2014, 'Harvesting Rainwater to Improve Access to Safe Drinking Water and Adapt to Climate Change: Spotlight on Kiribati', UNICEF

<sup>&</sup>lt;sup>20</sup> National Sanitation Policy 2010, Government of Kiribati

<sup>&</sup>lt;sup>21</sup> UNICEF 2014, 'Harvesting Rainwater to Improve Access to Safe Drinking Water and Adapt to Climate Change: Spotlight on Kiribati', UNICEF

35 km from protected water galleries. However, not all households are provided from this source, and wells are still used. Leakage in the water supply system is high and water charges are not based on metered consumption. The management system needs to be maintained and strengthened. On outer islands various water systems have been tried in the past. Remnants of these systems are found on islands where they were installed. The most common water supply technology is currently solar pumps and overhead tanks near the villages. The costs of installing and maintaining such systems may limit their application to certain villages and atolls.

In anticipating climate change impacts on the ground water lens, it is important to know the extent of available and sustainable yields of ground water resources on the islands and to use this knowledge in planning adaptation measures for water resources.

Kiribati's equatorial location is largely outside the tropical cyclone belts and the islands are rarely directly impacted by cyclones. Kiribati is impacted by swell waves from distant tropical cyclones and from northern and southern hemisphere mid-latitude storms, and frequently experiences significant annual and interannual sea level changes (often associated with El Nino/La Nina). This combined with the typical low, narrow atoll island morphology means high exposure to coastal erosion and inundation during high tides, storm waves and strong winds. This is destroying key areas of land and wave overtopping contaminates the fresh groundwater lens vital for water security. Sea-level rise and exacerbated natural disasters such as drought and weather fluctuations pose significant and direct additional threats to the water and other sectors and resources central to human and national development. By 2050, up to 80 percent of the land in Buariki, North Tarawa, and up to 50 percent of the land in Bikenibeu, South Tarawa could become inundated by sea-level rise and increasing storm surge, resulting in greater salinity of the water lenses, incremental loss of freshwater supply, damage to buildings and infrastructure, and increasing incidences of diseases and epidemics<sup>22</sup>.

Droughts accompany the La Nina phenomenon, which occurs approximately every 6-7 years. Changes in rainfall, sea level rise, and changes in evapo-transpiration due to increased temperatures could result in a 19-38 percent decline in the thickness of the groundwater lens in Tarawa (White et al 1999). Prolonged droughts and groundwater salination directly impact human wellbeing and agricultural productivity and exacerbate the situation of extreme water shortage. The impact of climate change and sea level rise is also expected to be especially severe on coastal land and infrastructure, water resources, human health, agriculture, ecosystems and fisheries.

The growing impacts of human settlements and those of climate variability and change on freshwater resources and the linkage between development, poverty alleviation and water availability require a commitment by the community and continued determination and leadership by the national government to protect and use wisely the nation's scarce water resources<sup>23</sup>.

In the past, the water supply was, and in some outer islands still is, the responsibility of the *kaianga*<sup>24</sup>. In recent times, especially in urban areas, population pressure due to inward migration and natural population growth has contaminated local groundwater sources, causing an increase in water-borne diseases and forcing households to rely on water delivered from government-managed water supply schemes pumped from distant, safer groundwater sources<sup>25</sup>.

<sup>&</sup>lt;sup>22</sup> Tarawa, K, 2017, Impact of Climate Change on Low Islands: The Tarawa Atoll, Kiribati (Chapter 4)

<sup>&</sup>lt;sup>23</sup> National Water Resources Policy 2008, Government of Kiribati

<sup>&</sup>lt;sup>24</sup> Family estate

<sup>&</sup>lt;sup>25</sup> National Water Resources Policy 2008, Government of Kiribati

Water resource issues affect the entire population and span the responsibilities of many Ministries. They require an integrated and coordinated whole-of-government approach that engages communities, clearly specifies responsibilities and accountabilities and encourages and directs actions from the village through the island to the national level<sup>26</sup>.

## Sanitation and Hygiene

The lack of proper sanitation and toilet facilities contributes to the contamination of ground water as toilets, have in many cases, being built poorly and too close to water sources. Unsafe hygiene and sanitation practices are causing contamination of tank water, ground water and lagoon water. The consumption of contaminated water has led to serious health problems for those living in the outer atolls.

The disease statistics relating to water, sanitation and hygiene issues are at all-time highs, with more than 35,000 cases annually reported during 2010 - 2012, including diarrhoea, dysentery, conjunctivitis, rotavirus, giardia and fungal infections such as ringworm<sup>27</sup>. Furthermore, Kiribati has one of the highest rates of infant mortality in the Pacific region, with a reported 60 deaths per 1,000 births (Kiribati Development Plan 2016-2019).

Open defecation rates in Kiribati are some of the highest in the Pacific sub-region. In 2015, 40 percent of the population of Kiribati had access to improved sanitation with 36 percent defecating in the open<sup>28</sup>. Figures for 2018 continue to highlight Kiribati as having the highest open defecation rate in the Pacific with 28 percent<sup>29</sup> of the population practicing open defecation. In rural areas and the outer islands, the rates are even higher – open defecation is practiced by nearly half of the rural population (49 percent) and by more than 70 percent in some outer islands<sup>30</sup>. The ADB's Economic Costs of Inadequate Water and Sanitation Report in 2014 also highlights the following:

- Underinvestment in water supply and sanitation infrastructure, and inadequate operations and maintenance.
- High rates of open defecation, with around 60 percent of the population reportedly using the beach, ocean, or lagoons.
- Total annual economic burden of poor water and sanitation on South Tarawa is estimated to be A\$3.7–A\$7.3 million.
- The annual economic cost of A\$553-A\$1,083 per household, or 2-4 percent of the country's nominal 2013 Gross Domestic Product.
- Girls have a higher likelihood of suffering from diarrhoea and dysentery than boys.
- Households with no latrines are more likely to suffer from diarrhoea and dysentery and in villages with high rates of open defecation.

Ending open defecation has been identified as a top priority for reducing global inequalities in WASH and is explicitly referenced in SDG target 6.2. Between 2000 and 2017, open defecation rates declined in all SDG regions except Oceania<sup>31</sup>.

<sup>&</sup>lt;sup>26</sup> Ihid

<sup>&</sup>lt;sup>27</sup> Kiribati Development Plan 2016-2019

<sup>&</sup>lt;sup>28</sup> UNICEF/WHO Joint Monitoring Programme data (2015)

<sup>&</sup>lt;sup>29</sup> World Bank 2018, https://data.worldbank.org/indicator/SH.STA.ODFC.ZS

<sup>30</sup> ADB 2014, Economic Costs of Inadequate Water and Sanitation Report, Asian Development Bank

<sup>&</sup>lt;sup>31</sup> WHO 2017, Progress on drinking water, sanitation and hygiene: Updates and SDG baselines, WHO and UNICEF

Kiribati has unique challenging physical and social environments which significantly affect achievement and sustainability water and sanitation interventions. For example, open defecation in the ocean or on the beach is a deeply entrenched social norm on all Outer Islands. In the village lifestyle, open defecation is not only socially acceptable, but it is a social activity. There are also the issues of distance and remoteness. The country is made up of 33 small islands and coral atolls spread out across a distance greater than the width of India. Getting the right technical expertise to the Outer Islands is a challenge due to their remoteness, infrequent boat and flight schedules and the cost and time required to visit these islands. Continuous monitoring, follow-up and verification are critical to sustaining behaviour change, however this is not easy to do in Kiribati.

The most serious challenge is posed by the relationship between sanitation and drinking water. The usual logic in community-led total sanitation (CLTS) is that stopping open defecation helps protect drinking water sources, but in Kiribati stopping open defection by building and using toilets can actually harm drinking water sources. Many people living in coral atolls rely on shallow groundwater reserves, referred to as freshwater lenses, to provide drinking water. These lenses are very fragile and with porous coral soils, pollutants from human waste and other sources easily enter the groundwater lens, threatening public health.

Raising awareness of the risks of pit latrines and pour-flush toilets has had an unintended consequence. The people who built toilets in the early stages of CLTS in Kiribati have since learnt that they are contributing to ground water pollution. Many stopped using their toilets and reverted to open defecation, but they do this covertly by hiding in the bushes. Although the extent is not yet measured, the wrong sanitation solution has caused slippage in open defecation free (ODF) achievements. In Kiribati there are few right choices for sanitation. UNICEF have trialed dry latrines in some outer islands (e.g. Kuria) and promote this as the only option<sup>32</sup>. Finding a technology that is affordable, and acceptable to communities' demands and preferences is problematic. There is an interest in composting toilets as a solution, especially from the Ministry of Environment, Lands and Agricultural Development which sees that there could be ways of using sanitation technology to improve agriculture through composting<sup>33</sup>. However, experiences in the KIRIWATSAN project highlight community acceptance and usage of composting toilets remains a challenge.

Another difficulty is that common, basic water quality testing methods such as detection of faecal indicator bacteria (e.g., *E. coli*) and nutrients such as nitrates cannot distinguish between human and animal contamination sources (as well as any other potential non-animal contamination such as refuse dumps). Relying on these basic water quality parameters can make it difficult to identify high-risk contamination sources such as human faecal contamination, as well as complicating any remediation activities to reduce or remove contamination of water. There is a need to gain a better understanding of the sources of contamination of the fresh water on the islands of Kiribati. Improved data will not only enable the authorities to develop better processes to control water quality on the different island, but also help inform the local island communities so they understand where contamination is coming from and they can therefore, be active participants in developing mechanisms to remove or relocate these contamination sources away from at-risk freshwater sources.

Addressing water and sanitation issues has therefore been identified as being essential in improving the living standards and health of i-Kiribati, as well as being necessary for development

33 https://www.communityledtotalsanitation.org/country/kiribati

-

<sup>32</sup> https://www.communityledtotalsanitation.org/country/kiribati

and poverty alleviation throughout the nation. Past water and sanitation-related projects have sought to address water and sanitation challenges however, they were met with bottlenecks. Experiences from the Water Supply Improvement project on Kiritimati (AusAID), 1998-2000 and the Outer Islands Community Water Supply Project in the 1990s (UNCDF) raised the following as gaps when responding to water and sanitation needs and priorities:

- Supply and Donor driven
- Technology-focused Hardware vs behaviour
- Lack of community engagement and demand
- Lack of an effective maintenance program, trained operators and community ownership
- No link to a policy framework
- No model for replication and up-scaling
- Limited options for low-cost latrines

Both the EU-funded Kiribati Water and Sanitation (KIRIWATSAN) project: Phase I (2011-2016, UNICEF, 3.2 M Euro) and Phase II (2014-2017, SPC/SOPAC, 3.3 M Euro) attempted to address these gaps and thus were incorporated into the design of the two projects which focused on outer islands. However, the results as seen from site observations and discussions with stakeholders, suggest that the results have been less than successful.

The KIRIWATSAN projects (Phase I & II) provided an opportunity for replicating and upscaling the interventions in villages and outer islands that were not covered under previous projects. While the KIRIWATSAN Phase I project has ended, lessons from the KIRIWATSAN Phase II project are currently not available as the project only ended in August 2019. Stakeholder consultations on two of the outer islands reveal the sanitation solutions provided under the project (i.e. compost toilets) are not being utilised due to cultural sensitivities, poor siting of the toilets, and a lack of training and understanding of maintenance requirements.

## **Project focus area**

The original concept note submitted to the Adaptation Fund Board in October 2018 indicated the project would increase the resilience to climate change of 50 villages in 11 of the outer islands of Kiribati within the Gilbert Islands (Figure 5) by targeting water, health and sanitation sectors. Detailed consultations with national and island stakeholders and with staff of previous projects operating across these sectors in the outer islands, has illustrated a need for a reduction in the scale and scope of the proposal under the Adaptation Fund.

This Adaptation Fund project will focus on three of the outer islands to ensure an effective and realistic implementation and project outcomes. The islands and villages to be included in the Adaptation Fund project will be determined by the Government of Kiribati during the inception phase<sup>34</sup> (Refer Table 3). Possible guidance for determining the focus islands under the Adaptation Fund grant may include:

a. **Inclusion of different types of islands**: At least one reef island (i.e. ~round like Kuria) as well as at least one coral atoll (i.e. long narrow string of islets like Abaiang). This is an important factor for choice of water supply and the hydrology of the islands.

<sup>&</sup>lt;sup>34</sup> These villages and islands are referred to in this proposal as the "targeted" villages and islands

- b. **Rainfall focus**: Inclusion of at least one high relative rainfall island and one low relative rainfall island. This also has important considerations for choice of water supply.
- c. Consideration of scale: Scale will be important to ensure the project remains within budgetary constraints, particularly given logistics, as well as the size and population of islands.
- d. Previous projects implemented: At least one island not participating in the KIRIWATSAN project, and at least one where KIRIWATSAN project was active. For example, it will be important to build on existing data as well as to how to start from the beginning without the data/models/options from KIRIWATSAN. This will provide relevant experiences for scaling up across all islands.
- e. **Vulnerability of islands**: Where possible, select a (subjectively) high as well as (subjectively) low relative vulnerability to sea-level rise, due to exposure to winds/currents/storms. Drought vulnerability should also be a consideration.
- f. Lack of available science-based evidence (data/information): At scale and socially contextualised to facilitate/inform on ground adaptation planning and associated decisionmaking.
- g. **Potential for Success**: Based on commitment/readiness by the outer islands and/or earlier work undertaken in communities by NGOs or established Ministry networks demonstrating a willingness by communities to participate.
- h. **Degree of Risk**: Based on frequency, intensity and probability of impacts from climate change (extreme events, drought, cyclones, seasonal changes).

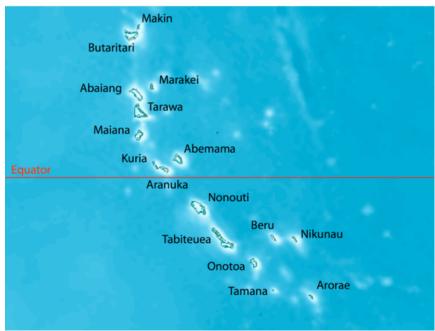


Figure 5. Outer Islands in the Gilbert Group, Kiribati

Table 3. Outer islands and villages identified as possible recipients of the AF project

Island	Villages Identified	
Makin	Makin	
Butaritari	Kuuma, Keuea, Tanimainiku, Tabonuea, Taubukinmeang, Temanokunuea, Onomaru, Ukiangang	
MARAKEI	Rawannawi, Temotu, Buota, Bwainuna, Norauea, Antai	
Abaiang	Nuotaea, Takarano, Ubwanteman, Borotiam, Koinawa, Morikao, Taburao, Tebero, Tabwiroa, Tanimaiaki, Tebwanga, Aoneaba, Tabontebike	
Maiana	Tekaranga, Tebwanga, Tebwangetua, Teitai	
Nonouti	Benuaroa, Teuabu, Temanoku, Rotuma, Autukia, Temotu	
BERU	Rongorongo, Eriko, Taboiaki	
Nikunau	Manriki, Tabomatang	
Тав South	Tewai, Taungaeaka, Buariki, Nikutoru, Katabanga, Takuu	
Опотоа	Tekawa, Tanaeang, Buariki, Temao, Otoae, Aiaki, Tabuarorae	
Kuria	Oneeke, Marenaua, Tabontebike, Buariki, Norauea, Bouatoa	

Whilst the number of islands and villages will be reduced in this project, recent discussions with the Green Climate Fund (GCF) in August 2019 have indicated the potential of co-funding for the remaining islands and villages through a GCF grant. A GCF proposal would align with this Adaptation Fund proposal and enable the scaling up of activities across the remaining eight islands and villages indicated in the original concept note.

This scaled approach to ensure the outer islands are equipped with access to water and sanitation is outlined in Figure 6. The proposal enables:

- 1. Acknowledgement of the lessons learned from previous projects including the need to be cognizant of the operating environment in terms of cost and challenges of working in these sectors in remote and geographically challenging environments.
- 2. Will enable the original intent of all 11 islands and 50 villages to have access to safe water and sanitation.
- 3. Will enable a staged approach in which the evidence-base needed to assess the water resources and future climate projections will determine options for water resources across each of the islands.
- 4. Enable piloting of water and sanitation options prior to scaling up across the islands.
- 5. Enables the project to incorporate lessons learned from the activities into both the implementation under the Adaptation Fund and into the scaling up of activities under the Green Climate Fund.

Overall, this approach aims to bring about the transformation needed to provide the outer islands with sustainable, long-term access and use of safe water and culturally appropriate sanitation facilities in the face of climate change impacts.

Four stages of the Outer Islands water project

#### **Adaptation Fund Green Climate Fund** Stage 4 Scaling up Stage 3 activities to all 11 outer Scaling up Stage 2 islands activities to all 11 outer Piloting Paradiam Stage 1 activities in 3 islands shift outer islands Establishing platform Early win interventions

Figure 6. Scaling-up approach under the AF and GCF

## Lessons learned and reflected in the Project design

The 'Enhancing the resilience of the outer islands of Kiribati' project builds on the lessons learned from a number of precursor projects including: Kiribati Water and Sanitation Project (KIRIWATSAN), Phase I and II; USAID Abaiang Drought Management Plan; Water Supply Improvement Project (Kiritimati) and; Outer Islands Community Water Supply Project.

A number of distinctive experiences and recommendations from these projects have been considered and have either guided the development of the plan, or being captured in the project design, complementing the lessons and information garnered by the project planning team through consultations with both national government and outer island communities during the planning phase.

These relate to experiences in scale and scope of projects, stakeholder engagement and consultations, infrastructure design and construction, capacity building, information and knowledge sharing, and behavioural change relating to water safety and sanitation and hygiene.

Some of the key lessons acquired from previous project experiences include the following and have been incorporated into the Project design:

- a. Scale and Scope: Lessons from the KIRIWATSAN project illustrate the importance of realistic project design and carefully estimating the number of islands and villages which can be provided with water and sanitation facilities for the funds available. Both the size of the funding envelope and the relatively short timeframe limited KIRIWATSAN's delivery targets for water and sanitation facilities to 35 villages on eight outer islands. The number of islands and villages selected under projects needs to reflect both funding availability and timescale.
- b. **Funding activities:** Activities need to be appropriately costed and funded to ensure effective delivery. The costs for delivering water and sanitation facilities to outer islands are very high both in monetary and time terms (i.e., the cost of undertaking evidence-base e.g. water resource assessments, materials, transportation, travel.
- c. Project setup: Time needs to be incorporated into project designs to include project set-up. Given the challenging environment, this enables projects time to finalise implementation arrangements, establish the platforms needed for island engagement, and establish effective logistical and procurement mechanisms.
- d. **Selection criteria for islands and villages**: A clear set of selection criteria for determining which islands and villages needs to be in place and clearly agreed with all stakeholders i.e. Government, Island Councils and communities.
- e. **Linking science to interventions**: Establishing the scientific assessments relating to freshwater lenses and climate projections is important to inform the options available for infrastructure interventions. Additionally, it is critical to engage with the community early in the process and share the findings with them, so as to ensure an understanding of the water availability and options.
- f. **Community consultation**: Comprehensive engagement and inclusive consultations are required with key stakeholder groups (women, men, youth, disabled and other vulnerable groups, churches etc) on the outer islands, not just with the governing /

decision-making bodies (i.e. Island Councils and elders or *Unimwane*). Engagement with all key groups enables ownership and 'buy-in' at the community level and enables all groups to be partaking in any decisions impacting on them.

- g. Information and knowledge sharing: A commitment to the incorporation of community feedback into the design of interventions e.g. water harvesting and supply facilities, sanitation is critical. The feedback process needs to ensure that information sharing and feedback to the community are timely and consistent. Knowledge and information should also be shared widely, rather than just with a few key decision-makers people within the communities. Different techniques (e.g. social media) should also be considered alongside the traditional mechanisms such as meeting in the maneaba. Furthermore, messaging to the communities needs to be consistent. Multiple messages may confuse people and make it harder to absorb information.
- h. **Sustainability**: Projects need to design for the sustainability of activities and infrastructure beyond the life of the project. This should include the strengthening and support to existing governance structures (e.g. island councils, village systems, Government processes).
- i. Build capacity: Building capacity for infrastructure construction and maintenance and a commitment to the follow-up of progress on each Outer Island through the Island Council, is critical to the sustainability of water and sanitation facilities. Projects will need to incorporate the engagement of communities in practical, hands-on learnings and exchanges to ensure sustainability.
- j. **Behavioural Change**: Projects need to develop activities for changing targeted behaviours complement activities aimed at interventions that require long-term, sustained use, maintenance and support. However, it is also recognised that behavioural change takes time and can be generational.
- k. Local customs: Traditional practices and culturally appropriate solutions need to be considered particularly in bringing about change in the use and maintenance of facilities.
- I. Accountability: There is a need for regular monitoring and reporting involving the island water technicians, Island Councils and MISE to ensure that infrastructure and facilities are being maintained correctly and that water supply and quality are adequate. Consultations suggested that accountability mechanisms within islands are either not well established or carried out on an ad hoc basis. For example, the island water technicians report to the Island Council but do not necessarily report back up through the Ministry of Infrastructure and Sustainable Energy who fund their positions. Reporting on water supply, infrastructure and water quality is not a regular practice, reducing the information available at the Ministry level to further support actions required in the outer islands

## **Project Beneficiaries**

The Project recognises the complexity of working in the outer islands of Kiribati, and the requirement to be cognisant of and work through the formal coordination and decision-making mechanisms. Whilst the primary beneficiaries of the project will be the local communities in the target islands and villages, there is a need to engage and coordinate the project implementation

through the established outer island governance processes to ensure respect for island culture. It follows this will require targeted engagement by the project with a series of secondary (or 'intermediate') beneficiaries who will be the target users of the Project outputs in the first instance. They will be the agents advocating practice change by local communities and their role is crucial for the project to successfully address its stated objectives.

### The project will facilitate:

- i. Mainstreaming of new evidence-based decision-making processes to inform planning and management of water resources and sanitation practices in the outer islands, and
- ii. More effective ownership and uptake of the project outputs by local communities, thereby ensuring a sustainable path-to-impact for the project investment over the longer term.

## Island coordination process

The project team will engage with, and coordinate the implementation of activities, through the established decision-making mechanisms on each island (Figure 7) as detailed in the Community Engagement Plans (Activity 5.2). In all cases, the formal decision-making mechanism will be the Island Councils, established under the Local Government Act 1984. The Island Councils are elected every four years by registered electors for any ward of an electoral district constituted by the provisions of the Elections Ordinance 1977 which lies within the area of authority of the Council. Each ward is represented by a Councilor elected by that ward. The Mayor is elected from among the Councilors by the Whole Islander electoral district. The Island Councils also include representatives of the *unimwane* (old men) and have established a rotating seat for either a woman or youth representative.

The Island Councils are overseen by the Ministry of Internal Affairs and engagement with the outer islands must be arranged through the Local Government Division who will also facilitate the logistics for outer island meetings i.e. meeting with Island Councils. The Ministry of Internal Affairs will be represented on the Project Steering Committee and be expected to report on any issues or feedback from the outer islands concerning this project through this mechanism and directly to the project management unit.

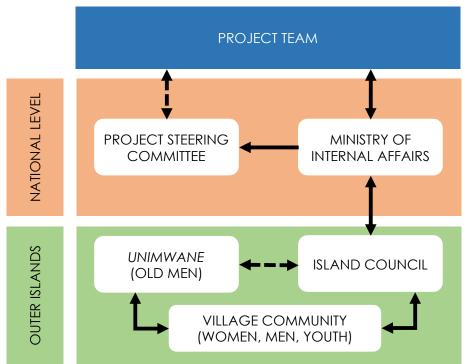


Figure 7. Overview of the project engagement process with decision-makers at the national and island level to undertake implementation in the outer islands

Once permission has been established to operate at the island and village level, and an agreed-to mechanism established with the Island Councils and *Unimwane* on how the project members will work directly with the collaborators / partners and primary beneficiaries, this will be reflected in the Community Engagement Plans.

#### **Beneficiaries**

Whilst there are various beneficiaries who will be impacted by the project, both directly during implementation and indirectly over the medium to longer-term, (see below), it is envisaged all information and resources will be made available for dissemination and access by the Executing Agency / Project Management Unit to any interested stakeholder as required.

As previously stated, the primary beneficiaries of the project are the Government of Kiribati and the local communities in the outer islands. This is based on the end-of-project outcomes:

- 1. Government of Kiribati and local communities are mainstreaming the use of evidence to inform policy and make decisions to enhance resilience under future climate.
- 2. Joint decision-making between the Government of Kiribati and Island Councils to determine water facilities based on evidence.
- 3. Practices of the Government of Kiribati and outer island communities are consistent with the protection and, sustainable and equitable use of water.
- 4. Village-led, culturally appropriate, sanitation facilities are in use in the targeted sites.

Three core groups of beneficiaries have been identified who will be impacted by the project over the short-medium term (within the term of the project), and over the medium-longer term (within and beyond the term of the project):

- 1. Direct project partners who will advocate for behavior change among primary beneficiaries. These partners will be directly involved operationally in the delivery of the project working closely with the project team. They include Old men (unimwane), Island councils, water technicians, and island-level groups and organisations (women, youth and church groups); Government of Kiribati staff from key ministries (Ministry of Internal Affairs; Ministry of Infrastructure and Sustainable Energy; Ministry of Women, Youth and Social Affairs; Ministry of Health; Ministry of Environment, Lands and Agricultural Development).
- 2. **Primary Beneficiaries in Island villages**<sup>[1]</sup>: The island villages consist of a number of social groups women, men, youth, elderly, vulnerable. All of these social groupings are considered primary beneficiaries of the project through: (i) receiving benefits from the installation of water and sanitation infrastructure and / or; (ii) receiving benefit from collaborating directly with the project on the implementation of activities (e.g. designing and testing sanitation solutions; constructing and maintaining facilities) and / or; (iii) receiving information or training from the project.
- 3. **Government of Kiribati**: The Government of Kiribati will be a beneficiary of the project through a number of mechanisms: (i) the outcomes directly assist the Government in achieving the KV20 goal; (ii) Ministries will have access to scientific knowledge on a range of issues e.g. climate change projections, coastal inundation, water resource assessments which can be utilised in future planning processes and; (iii) a number of Ministries (MISE, KMS, MoH) will benefit directly from capacity building and training.

\_

<sup>[1]</sup> In the outer islands, there consists villages and wards. In most cases, the term 'village' is used to denote the number of wards. For consistency, the term village will be used here and will directly correlate to the villages / wards outlined in Table 3.

## **Project / Programme Objectives**

List the main objectives of the Project.

The Project responds directly to the Government of Kiribati's KV20 vision for all Kiribati households to have access to potable water and suitable sanitation facilities by 2036. In contributing towards this broad vision, the Project has two core **objectives**:

- 1. People in the targeted villages in the outer islands have equitable access to water facilities.
- 2. People in the targeted villages in the outer islands are; (a) using the facilities and, (b) trained in the maintenance of the facilities.

These objectives will be achieved through the four complementary end-of-project outcomes and six intermediate project outcomes:

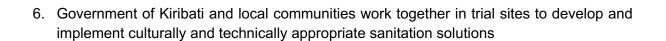
### **End-of-Project Outcomes:**

- 1. Government of Kiribati and local communities are mainstreaming the use of evidence to inform policy and make decisions to enhance resilience under future climate.
- 2. Joint decision-making between the Government of Kiribati and Island Councils to determine water facilities based on evidence.
- 3. Practices of the Government of Kiribati and outer island communities are consistent with the protection and, sustainable and equitable use of water.
- 4. Village-led, culturally appropriate, sanitation facilities are in use in the targeted sites.

It is recognised a series of interim steps and monitoring 'markers' will be required to evaluate the success of the project against these end-of-project outcomes. Intermediate project outcomes will assist the project team to determine whether the project is on track to meet the project goals.

### **Intermediate Project Outcomes:**

- 1. Government of Kiribati and local communities are aware of available evidence, options and resources, and using these in decision-making and planning
- 2. Government of Kiribati and local communities are motivated and given opportunities to mainstream the evidence, options and resources into decision-making and planning
- 3. Government of Kiribati and Island Councils have in place enhanced governance arrangements to facilitate accountability and decision-making
- 4. Government of Kiribati and Island Councils have in place an enhanced knowledge management system to enable access of data and information when needed
- 5. Government of Kiribati and local communities have mechanisms for achieving behaviour change in water, sanitation and hygiene



The results framework for the proposed project is presented in Figure 8 below.

Vision

#### All Kiribati households have access to potable water and suitable sanitation facilities by 2036 (KV20)

#### Project Objectives

#### Objective 1:

People in the targeted villages in the outer islands have equitable access to water facilities

#### Objective 2:

People in the targeted villages in the outer islands are; (a) using the facilities, and (b) trained in the maintenance of facilities

#### **End of Project** Outcomes

Outcome 1: Government of Kiribati and local communities are mainstreaming the use of evidence to inform policy and make decisions to enhance resilience under future climate

#### Outcome 2:

Joint decision-making between Government of Kiribati and Island Councils to determine water facilities based on evidence

#### Outcome 3:

Practices of the Government of Kiribati and outer island communities are consistent with the protection and sustainable and equitable use of water

#### Outcome 4:

Village-led, culturally appropriate sanitation facilities are in use in the targeted sites

Outcome 6:

#### Intermediate Outcomes

Outcome 1: Government of Kiribati and local communities are aware of available evidence, options and resources, and using these in decision-making and planning

Outcome 2: Government of

Kiribati and local communities are motivated and given opportunities to mainstream the evidence, options and resources into decision-making and planning

#### Outcome 3:

Government of Kiribati and Island Councils have in place enhanced governance arrangements to facilitate accountability and decision-making

#### Outcome 4: Government of

Kiribati and Island Councils have in place an enhanced knowledge management system to enable access of data and information when needed

#### Outcome 5: Government of

Government of Kiribati and local Kiribati and local communities have communities work mechanisms for together in trial achieving sites to develop behaviour change and implement in water, sanitation culturally and and hygiene technically appropriate sanitation solutions

#### Direct and **Primary** Beneficiaries

Target villages on 3 outer islands: Unimwane Island Councils Water Technicians Island-level groups and organisations Target villages on 3 outer islands: Women

> Men Youth Elderly Vulnerable

Government of Kiribati:

MISE MoH **KMS** MELAD MIA

#### Project Outputs

Canacity development undertaken at Government and Island level 5.1. Gender and social inclusion embedded across activities and within outer island consultations and trainings 5.2. Knowledge products developed and utilised by targeted stakeholders

5.3. Centralised and coordinated data management 2.4. Socio-economic benefit analysis

- 1.1. Sea level rise and coastal hazard assessments developed to inform impacts on groundwater supply, infrastructure design and planning
- 2.1. Assessment of current water and sanitation infrastructure
- 3.1. Analysis of factors influencing behaviour, attitude, constraints and incentives towards sanitation in the outer islands
- 4.1. Coordinated water and sanitation decision-making model for Government of Kiribati and outer islands

- 1.2. Assessment of climate change impacts on future water security
- 2.2. Early water safety interventions e.g. covering of wells and installation of pumps in identified villages under the assessment
- 3.2. Village designed sanitation options developed
- 4.2. Drought response plans developed and implemented

- 1.3. Hydrological measurement. monitoring and risk assessment developed for outer islands
- 2.3. Selected villages have water harvesting and supply facilities installed in line with climate change projections
- 3.3. WASH programme delivered across all community groups in the outer islands
- 4.3. Water safety plans developed and implemented

- 1.4. Coordinated and low cost water quality monitoring system implemented in the outer islands
- 1.5. Collation of the evidence and analysis of options
- 1.6. Strengthened weather and

4.4. Asset management plans developed and implemented

- Continuity of personnel
- Loss of key personnel train people; they move
- Change of government priorities
- Political interference and lack of transparency
- Decision-making politics

Risks

Assumptions

- Contracts: delivery needs to be timely, good quality Financial risk of underbudgeting activities An experienced and capable PCU is not established

- A major natural disaster or weather related events provide set backs to the project High/increasing transport costs
- A severe drought over the lifetime of the project would shift priorities during the project and change the baseline Plans may take four years to prepare this could lead to drops in motivation
- Community engagement can be completed during the scoping phase
- Transportation can be organised and implemented in an efficient and timely manner All communities want WATSAN and will welcome the project
- It will be possible to do interventions (the evidence may indicate that nothing will work)

- The project is able to identify the factors that could derail infrastructure
  The project will have sufficient flexibly to be able to correct course
  The Project team will have the political/social nous needed for a complex project
  The project will be able to maintain motivation of the team over time despite the difficult working conditions
  The project will be scaled up through other funding sources
  The political project will be scaled up through other funding sources The early interventions identified for the project (e.g. covering wells, putting in emergency water storage tanks) are achievable
- Communities want to and will be actively engaged in training Suitable technology is available: rainfall gauges, LIDAR< telemetry ocean buoys
- Capacity to prepare plans and do the assessments exists in Kiribati Assumption that existing national plans will be implemented
- Communities need the plans now but it may take four years to prepare them (risk) this could lead to drops in motivation (mitigation: this is the reason we need to start with low hanging fruit - to maintain momentum and motivation during the inception/assessment phase of the project) Motivation can be maintained over the life of the project

Figure 8. Proposed project results framework

## **Project / Programme Components and Financing**

Project Components	Expected Outputs	Expected Outcomes	Amount (US\$)
Establishing the evidence-base for water and sanitation interventions at the island and village level	1.1. Sea level rise and coastal hazard assessments developed to inform impacts on groundwater supply, infrastructure design and planning  1.2. Assessment of climate change impacts on future water security  1.3. Hydrological measurement, monitoring and risk assessment developed for outer islands  1.4. Coordinated and low-cost water quality monitoring system implemented in the outer islands  1.5. Collation of the evidence and analysis of the options  1.6. Strengthened weather and climate services	Outcome 1: Government of Kiribati and local communities are mainstreaming the use of evidence to inform policy and make decisions to enhance resilience under future climate	3,748,680
2. Water harvesting and supply systems in the outer islands	2.1. Assessment of current water and sanitation infrastructure  2.2. Early water safety interventions e.g. covering of wells and installation of pumps in identified villages under the assessment  2.3. Selected villages have water harvesting and supply facilities installed in line with climate change projections  2.4. Socio-economic benefit analysis	Outcome 1: Government of Kiribati and local communities are mainstreaming the use of evidence to inform policy and make decisions to enhance resilience under future climate  Outcome 2: Joint decision- making between Government of Kiribati and Island Councils to determine water facilities based on evidence	1,892,550

3. Piloting sanitation approaches in the outer islands	3.1. Analysis of factors influencing behaviour, attitude, constraints and incentives towards sanitation in the outer islands  3.2. Village designed sanitation options developed  3.3. WASH programme delivered across all community groups in the outer islands	Outcome 4: Village-led, culturally appropriate sanitation facilities are in use in the targeted sites	381,895
4. Coordinated planning for water resource management at Government, Island and Village level	<ul> <li>4.1. Coordinated water and sanitation decision-making model for Government of Kiribati and outer islands</li> <li>4.2. Drought response plans, water safety plans and asset management plans developed and implemented</li> </ul>	Outcome 2: Joint decision- making between Government of Kiribati and Island Councils to determine water facilities based on evidence  Outcome 3: Practices of the Government of Kiribati and outer island communities are consistent with the protection and sustainable and equitable use of water	1,412,400
5. Facilitating the sustainability of project outcomes into the outer islands and at the national level	<ul> <li>5.1. Gender and social inclusion embedded across activities and within outer island consultations and trainings</li> <li>5.2. Knowledge products developed</li> <li>5.3. Centralised and coordinated data management</li> </ul>	Outcome 3: Practices of the Government of Kiribati and outer island communities are consistent with the protection and sustainable and equitable use of water	961,710
6. Project/Programme	Execution cost		796,000
7. Total Project/Progra			9,193,235
applicable)	e Cycle Management Fee charge	ed by the Implementing Entity (if	781,420
Amount of Financing Requested			9,974,655

## **Projected Calendar:**

Indicate the dates of the following milestones for the proposed project/programme

Milestones	Expected Dates
Start of Project/Programme Implementation	July 2020
Mid-term Review <sup>35</sup>	July 2022
Project/Programme Closing	December 2024
Terminal Evaluation	March 2025

 $<sup>^{35}</sup>$  The Project will be undertaking real-time monitoring and continual evaluation as part of the M&E Plan. Any need for mid-term review will be determined in 2022.

#### PART II: PROJECT / PROGRAMME JUSTIFICATION

#### A. Project Components

Freshwater is a vital, strategic national resource in Kiribati on which island communities and their economic growth are founded, and whose security of supply and quality needs to be assured<sup>36</sup> (Kiribati National Water Resources Policy 2008). In most islands, the quantity of freshwater is limited, demand is increasing, and the quality of water is especially vulnerable.

This Adaptation Fund project will implement on-the-ground, coordinated adaptation approaches and technologies to water resources and sanitation to assist the Government of Kiribati to achieve the KV20 vision – 100 percent of households in Kiribati have access to potable water and suitable sanitation facilities by 2036.

In assisting the Government to meet the targets outlined in the KV20, the project addresses the challenge(s) facing the water and sanitation sector in the outer islands through a 'stepped approach' consisting of developing a robust preparation platform (i.e. socially inclusive engagement with Outer Island communities, coordinated planning across villages, islands and government, and investigations on the Outer Islands to develop a strong evidence base for the interventions). Following preparation, implementation of water harvesting and supply systems and the identification and piloting of appropriate sanitation solutions in the targeted islands will take place —achieving the end-of-project outcomes and ultimately leading to a scaling-up of the project approach across all the outer islands in the Gilbert Island chain.

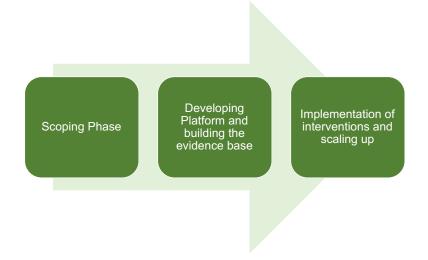


Figure 9. Approach across project phases

In implementing the components and their activities, the project will undertake a phased approach (Figure 9) of (a) scoping and preparation, (b) developing the platform of evidence and, (c) implementation of interventions.

\_

<sup>&</sup>lt;sup>36</sup> National Water Resources Policy 2008, Government of Kiribati

#### a. Scoping Phase

Learning from previous projects the scoping phase is designed to ensure a more effective implementation roll-out of project activities and enable the project team to undertake a full assessment of the target islands and how the activities will be implemented, as well as fill any gaps.

The phase will include, but is not limited to:

- The establishment of the Project Management Unit.
- Finalising the contractual arrangements between the Adaptation Fund, Implementing Agency, Executing Agency and technical implementation partners.
- Procurement of additional contracting, goods and services for the first 12 months.
- Establish the permissions required to undertake the project in the outer islands.
- Revision of the project plan and budget leading to the development of the Project Implementation Plan (PIP). The PIP will include clarity around how the activities will be implemented on-ground and by whom, revised workplans and phasing of activities and a revised budget.
- Undertaking all stakeholder consultations at the target outer islands and with Government Ministries to develop the implementation plan, establish 'rules of engagement' and commence initial roll-out of activities.
- Island consultations and commencement of activities for the evidence-base activities e.g. water resource assessments, climate projections, behavioural change approaches.
- Undertake the island assessments to prepare for implementation of activities e.g. infrastructure assessments.
- Planning of activities and establishing the mechanisms to enable the implementation.
- Development of relevant plans e.g Outer Island Engagement Plans, Gender Action Plan, review ESM Plan, Communication Strategy etc.
- Planning the logistical requirements needed to undertake activities on the outer islands.

### b. Developing the evidence-base and outer island platform for water and sanitation interventions

This phase will undertake early interventions to secure village water safety i.e. cover wells and install pumps, and install rainwater harvesting systems in drought vulnerable villages.

The phase will continue to build the knowledge base needed to determine: (i) which freshwater lenses can be accessed under different climate scenarios; (ii) development of climate change projections and; (iii) the data required to link into the interventions and the community plans i.e. drought response, water safety, asset management. Additionally, engagement with communities will also be undertaken to: (i) develop culturally appropriate sanitation

approaches for the outer islands; (ii) develop behavioural change approaches to address the equitable access, use and maintenance of the water and sanitation facilities.

### c. Implementation of the water harvesting and supply interventions in the outer islands

The third phase will implement water harvesting and supply interventions in collaboration with the island communities; test the options for sanitation in island communities; undertake the development of drought response plans, water safety plans, and asset management plans; (iv) undertake further training of communities on water, sanitation and hygiene approaches.

In progressing through the three phases, the project will undertake a number of activities under five components designed to:

- 1. Expand the scientific knowledge base for the water and climate sectors to increase understanding and inform planning and decisions.
- 2. Increase social and cultural knowledge through working with communities on the most appropriate and culturally acceptable interventions.
- 3. Create and test options for island and culturally appropriate water and sanitation interventions based on the scientific and social knowledge base.
- 4. Build institutional capacity and knowledge at both Government and island / village level to ensure the long-term sustainability of clean and safe water supplies.

The phasing of project activities will enable the complexities and challenges of the project and its operating environment to be fully understood and managed in a coordinated and integrated approach across the many implementing partners and government ministries who will be working together to achieve the project objectives.

Furthermore, the phasing of activities will enable the monitoring of activities and the results and lessons learned from the implementation to be embedded into the next stage of activities and roll-out across the three islands, thereby increasing success in the application and reducing delays. The approach will also allow for the project team to react to any unexpected issues which may arise and provide the time for these issues to be resolved.

This approach is summarised in the theory of change below (Figure 10).

#### Kiribati Outer Island **Water Security Project** Theory of Change Kiribati 20 Year Vision: All households have access to potable water and suitable sanitation facilities by 2036 Practices changes by Outer Government consistent with the protection and sustainable, Viillage-led, culturally ACHIEVE Government to determine water Design and install Identify and pilot Adaptive management water harvesting sanitation solutions Real-time monitoring and supply systems 3 Outer Islands on 3 Outer Islands Gender & social inclusion Environmental and social safeguards IMPLEMENT resource management by national government الله 💆 PREPARE with Outer Island Shifting focus from technology to Achieving Creating community behaviour regular demand, engagement Limited options maintenance and ownership for low-cost Creating latrines links to policy CHALLENGES Establishing a Legacy of Complex unsuccessful model for context scale-up projects

Figure 10. Theory of Change for the project

To achieve the approach outlined in Figure 10, five components have been developed:

Component 1	Establishing the evidence base for water and sanitation investigations at the island and village level
Component 2	Water harvesting and supply systems in the outer islands
Component 3	Piloting sanitation approaches in the outer islands
Component 4	Strengthening coordination mechanisms for water resource management at Government, Island and Village level
Component 5	Facilitating the sustainability of project outcomes into the outer islands and at the national level

These Components all play key roles in achieving the project outcomes, illustrating the connectedness and integrative nature of the project approach (Figure 11). Outputs from the evidence-based activities (Component 1) will direct the options for the water and sanitation interventions and approaches (Component 2 and 3). Joint decision-making mechanisms (Component 4) will assist the Government and Outer Islands in determining the optimum options for water harvesting and supply interventions and sanitation approaches. Cross-cutting elements such as gender, knowledge and data management will support engagement activities and delivery of knowledge products and learning.

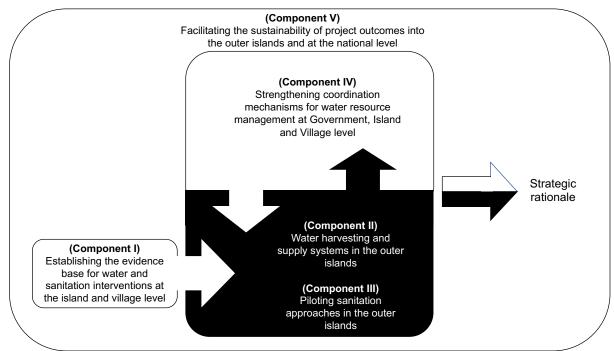


Figure 11. Synergies and linkages between project components

## Component 1: Establishing the evidence-base for water and sanitation interventions at the island and village level

# Outcome 1: Government of Kiribati and local communities are mainstreaming the use of evidence to inform policy and make decisions to enhance resilience under future climate change

To reach the goal of eventually achieving universal water and sanitation access across the populated Gilbert Island chain in Kiribati, there are a number of knowledge gaps that need to be first addressed. These relate in particular to the following questions:

- What are the threats from the progress of climate change and sea level rise on these islands? In particular, what are the risks to water and sanitation from these threats?
- How much water can be extracted from groundwater resources in the Gilbert Islands, now and into the future? To what extent are groundwater resources sustainable in light of population growth and climate change?
- What are the main contamination sources, and the best contamination control measures?
- Which types of water supply options are realistically available on the Gilbert Islands? Are there additional supply augmentation options that should be considered in addition to those that are already being used?
- How can the Government of Kiribati agencies and local communities best monitor and manage the water resources in the islands?
- What is the current state of water and sanitation in the Gilbert Islands?
- Will the intervention suffice to ensure water security in future?

With these knowledge gaps, a sound knowledge base of the sector is essential for informed planning and decisions. Lack of baseline, accessible information, irregular reporting and lack of analysis of information exacerbate the problems. The gaps in knowledge at the country level span many different facets such as hydrology, meteorology, health, water quality, environment, finance, community attitudes, service performance, laws and regulations, and these issues cut across ministerial boundaries. It requires improvements in information systems, better coordination and ensuring that there is free access to information, regular analysis of data and reporting of information. There are significant gaps in knowledge on the quantities of groundwater and rainwater available for use and their quality in urban and rural areas and on Outer Islands. As well, water use patterns by households, businesses and institutions in both urban and non-urban locations are poorly known. In addition, early warning systems to advise governments on extreme climatic events, including droughts need to be built into government planning and operations and into a public communications strategy.

Previous documentation has indicated that water quality and sanitation is a major problem in Kiribati with high levels of waterborne disease with ramifications for the young and elderly. Much of this problem is linked to inadequate protection of the quality of the essential groundwater resources.

All of the activities in this proposal are more or less connected to achieve the outcomes that we seek (Figure 12).

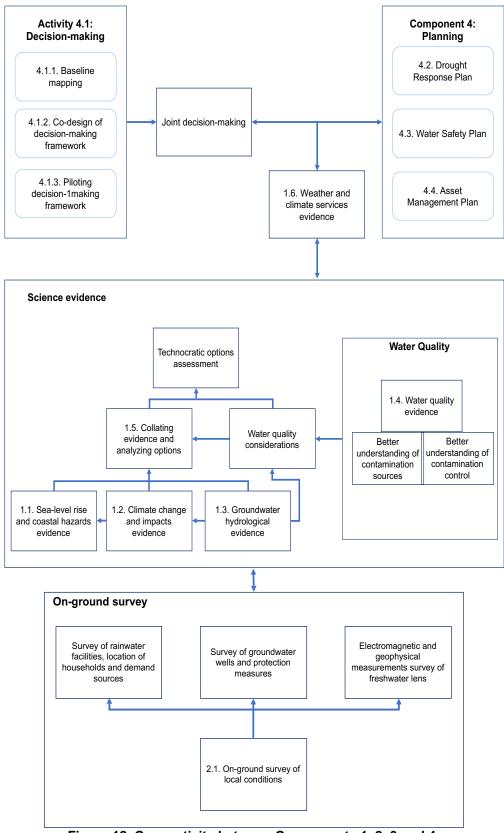


Figure 12. Connectivity between Components 1, 2, 3 and 4

The design, development and implementation of all activities within this Component will be undertaken collaboratively with the appropriate Ministry personnel and/or local consultants where appropriate and possible. In this way, the project will provide opportunities for formal/informal colearning, training and mentoring, which in turn will facilitate the potential for sustainability of the project outcomes. Attention to capacity building and project sustainability are among the key lessons acquired from previous project experiences, described earlier, and hence need to be addressed in this Project.

The proposed approach is to conduct activities firstly in one island to facilitate co-learning between project specialists and Government of Kiribati staff / local consultants. Next, the specialists will work together in the second island with emphasis on providing opportunity for "learning-by-doing" training for the locals. Then, the collaborative work will continue on the third island with emphasis on the specialists providing mentoring opportunity to the locals (Figure 13).

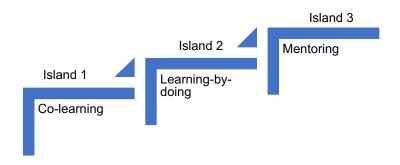


Figure 13. Proposed approach in building the evidence base. The approach facilitates colearning, 'learning-by-doing' and mentoring

### Output 1.1: Sea level rise and coastal hazard assessments developed to inform impacts on groundwater supply, infrastructure design and planning

## Activity 1.1. Sea level rise, inundation and erosion hazard assessment and island/reef morphology data collection

The impacts of sea level rise (SLR) and associated risks to infrastructure and water resources will not be uniform. Inundation and erosion events occur through combinations of high tides, high sea level and storm waves/storm surge. There is significant range in sea level variability, tidal range and wave climate throughout Kiribati, and local reef and island morphology determine how these factors combine to create extreme water levels, coastal hazards and associated impacts. Therefore, the islands and villages of Kiribati have a large range in their vulnerability to the impacts of SLR. Detailed local information on tides, local sea level variability and wave climate, as well as bathymetry and topography (morphology) are required to perform local coastal hazard analyses, and appropriately inform estimates of impacts to groundwater supply, infrastructure design and planning.

Tides, sea level variability and wave climate information for Kiribati, as well as SLR projections, were delivered through the Pacific-Australia Climate Change Science Adaptation Planning (*PACCSAP*) program (CSIRO and BoM, 2014). However, this information is at regional scale, and/or based on tide gauge data from Tarawa and Kiritimati and is not sufficiently detailed to

provide an appropriate (village or at least island-scale) evidence-base at other islands. Furthermore, topographic and nearshore bathymetric data has not been collected for the vast majority of islands in Kiribati and is of insufficient accuracy or resolution in most locations where it has been collected.

Activity 1.1 will establish an appropriate evidence-base of current and future inundation and erosion hazards to be utilised in the decision-making for appropriate options for water resource interventions. Sub-activities will include:

### 1.1.1. Updating and expanding information on tides, sea-level variability and SLR, wind-waves and associated sea-level extremes

Sub-activity 1.1.1. will update and expand information on tides, sea-level variability and SLR, wind-waves and associated sea-level extremes at island scale for all of Kiribati. These analyses will draw upon historical sea level variability, tide and wave hindcasts developed through PACCSAP, including performing statistical and/or dynamical downscaling, and evaluating future changes to these processes, e.g. through the Coordinated Ocean Wave Climate Project (COWCLIP, <a href="https://cowclip.org/">https://cowclip.org/</a>). This sub-activity will also update the SLR projections for Kiribati, currently provided through PACCSAP and based on the IPCC 5<sup>th</sup> Assessment Report (AR5), to projections based on the 6<sup>th</sup> Assessment Report (AR6), as they become available.

#### 1.1.2. Collect high-resolution topographic and bathymetric data

Sub-activity 1.1.2. will collect high-resolution topographic and bathymetric data at resolutions appropriate to island and village scale inundation and erosion hazard assessments, at three selected islands in the Gilbert Chain. This will be preferable accomplished through airborne LIDAR surveys, however it is acknowledged the financial and time constraints under this AF grant will not enable this to occur. Therefore, other methods (e.g. satellite remote sensing) will be explored and utilised to achieve a similar result. Part of this data collection will require on-ground surveys for geodetic control at each of the selected islands.

#### 1.1.3. Calculate current and future inundation and erosion hazards

Sub-activity 1.1.3 will calculate current and future inundation and erosion hazards, at the sub-island/village scale, in three selected islands. These analyses will be performed through the synthesis of the extreme sea level information (sub-activity 1.1.1), reef and island morphology information (sub-activity 1.1.2) and state-of-the-art island coastal inundation and erosion prediction methods. These methods will require some level of verification (ground-truthing), either from data collected by wave and water level instrumentation and/or analysis of previous inundation and erosion events.

As part of this sub-activity, wave buoys will be deployed by the Kiribati Meteorological Service (KMS) in the appropriate outer islands to collect the bathymetry data. The deployment of the wave buoys and subsequent data can also inform the development of an inundation early warning system (EWS).

Furthermore, the activity will improve the Kiribati Meteorological Service's (KMS) capacity in terms of monitoring and forecasting on coastal inundation risks, contributing to the early warning system. Building the capacity within KMS for on-going coastal monitoring will be developed in conjunction with Activity 1.6.

#### 1.1.4. Facilitate data inputs into a groundwater hydrological model

Sub-activity 1.1.4 will facilitate requisite data inputs from Component 2 into a groundwater hydrological model (Activity 1.4) to assess future viability of freshwater resources on three islands.

These analyses will be synthesized into maps indicating the vulnerability of communities and infrastructure to inundation (coastal flooding) and erosion now and under a range of future climate/sea level rise scenarios for each of the three islands.

## Output 1.2: Assessment of climate change impacts on future water security Activity 1.2. Climate change and impacts assessments

The latest information on current and future climate variability and climate change is available for the national level through the Pacific-Australia Climate Change Science Adaptation Planning (*PACCSAP*) program (CSIRO and BoM, 2014). However, this information is at regional scale. The report shows that rainfall variability and trends vary with places (e.g. between Tarawa and Kiritimati). There is a need to update and expand this knowledge for the outer islands and use the new knowledge to conduct water resource assessments and developing adaptation measures for the islands as required. The activity will be conducted collaboratively with the relevant Ministry staff (e.g. KMS and MISE) and/or local consultants where appropriate and possible as mentioned previously.

Activities to address this need will involve:

- a. **Update existing knowledge** on the historical and future variability, trends and changes for key climate variables (e.g. rainfall, temperature and evapotranspiration) and extremes (e.g. drought) pertinent to sustaining climate sensitive water supply in the outer islands. The analysis will be undertaken building on the approach used in PACCSAP (CSIRO and BoM, 2014<sup>37</sup>) and the NextGen Climate Projections for the Pacific (CSIRO and SPREP, 2019<sup>38</sup>) with input from the most updated observed and modelled climate data available. The observed data could include those obtained through Activity 2.5 and 2.7 as well as new global/regional reanalysis climate data such as HadCRUT4 (Cotwan and Wa, 2014<sup>39</sup>) and BARRA (bom.gov.au). A review of existing data and knowledge will be conducted during the scoping phase.
- b. As part of this sub-activity, the project will develop methods/tools for drought assessment specific for the outer islands. To do so, the project will utilize results from Activity 1.3 1.6. The developed methods/tools will subsequently be used to update the KMS capability to support the implementation of DRP (refer Activity 1.6).

46

<sup>&</sup>lt;sup>37</sup> Australian Bureau of Meteorology and CSIRO (2014). Climate Variability, Extremes and Change in the Western Tropical Pacific: New Science and Updated Country Reports. Pacific-Australia Climate Change Science and Adaptation Planning Program Technical Report, Australian Bureau of Meteorology and Commonwealth Scientific and Industrial Research Organisation, Melbourne, Australia.

<sup>&</sup>lt;sup>38</sup> CSIRO and SPREP. 2019. NextGen Climate Projections for the Western Tropical Pacific. Resource Document #1: Preliminary Guidance Materials. Unpublished Report, July 2019.

<sup>&</sup>lt;sup>39</sup> Cowtan, K. and Way, R.G. (2014). Coverage bias in the HadCRUT4 temperature series and its impact on recent temperature trends. *Quarterly Journal of the Royal Meteorological Society* 140: 1935-1944.

- c. Develop and deliver climate change scenarios data sets, which will be tailored and can be used for climate change impacts and vulnerability assessment, including for water and sanitation assessment for the outer islands. The analysis will use tools/techniques most suitable and robust for the island condition. The project will endeavor to enable the KMS to develop and deliver the same data sets even after the project finish.
- d. **Update rainwater harvesting guidelines based on climate scenarios**: There is a need to undertake analysis of the reliability of rainwater harvesting and appropriate sizing (5kL or 10kL etc) under different (rainfall) climate scenarios. This will be developed and delivered as a spreadsheet tool and in tabular form, to help Government of Kiribati staff to choose an appropriate size of rainwater harvesting system under different conditions, depending on island, number of households serviced, expected usage for water and drinking only or otherwise, etc.
- e. Assess climate change impacts on future water security, focusing on the balance between future water supply and water demands, firstly through a rapid assessment approach at island level. The assessment will use the hydrological model developed through Activity 1.5 as well as the WATSAN result from Component 2. Subsequent detailed/micro assessment may need to be undertaken, depending on the results from the rapid assessment. The results will be presented in a fit for purpose formats to inform interventions as appropriate.

### Output 1.3: Hydrological measurement, monitoring and risk assessment developed for outer islands

## Activity 1.3. Implement a hydrological measurement, monitoring and risk assessment modelling program for the island

Groundwater is the main source of water in the Outer Islands, but there is currently only limited understanding about how much available water there is, and to what extent groundwater is a sustainable and reliable water source under various climate and population growth scenarios. This activity addresses this knowledge gap.

This activity will be conducted across three islands to be used as 'case studies' before settling on the best hydrological model to be taken forward and applied to other islands at risk of water shortages. This activity requires a step-wise approach involving: (i) a data review, (ii) the establishment of a strategic measurement and monitoring programme (iii) data analysis and interpretation for developing water balances and conceptual models (iv) development of a hydrological risk assessment model and (v) evaluation of 'possible' groundwater extraction rates considering the risk of saltwater intrusion, as well as future climate impacts on recharge.

#### 1.3.1. Undertaking a data review

An extensive review of all previous available data and reports from previous studies is required to identify key data gaps required to be addressed prior to developing a hydrological model for a given island. This exercise will help inform if enough baseline water infrastructure and data exist to practically undertake a water resource assessment, but also for establishing a strategic hydrological measurement and monitoring program required to collate enough data to proceed with building a hydrological risk assessment model. Key data include geological information, groundwater levels, elevation data, hydraulic properties of aquifers, groundwater and seawater

chemistry data and climate data (tidal level data, precipitation and evapotranspiration). Therefore, this activity will have a dependency on acquiring data from Activity 1.1 and 1.2.

With particular reference to geological data, if no data is available from existing mapping (no lithological data is likely to exist from installation of groundwater wells), general observations from previous studies indicate the presence of two major geological units, namely surficial, poorly sorted and unconsolidated gravelly-silty coral sands unconformably overlying an older well-indurated, weathered, and moderately fractured and porous limestone. Previous studies by Falkland (2004) suggest for Kiribati islands that unconsolidated Holocene sediments unconformably overlying the more-permeable Pleistocene limestone. The thickness of the unconsolidated sediments and the depth to the unconformity on the more porous limestone is not known with confidence without further drilling of investigation boreholes. However, there are existing assumptions for geological layers already assumed that can be used, as well as information obtained from either existing electromagnetic measurements or new measurements to be undertaking in this project. This activity will also have a dependency for acquiring data from Activity 2.1.1.

#### 1.3.2. Hydrological measurement and monitoring programme

This activity will build on the monthly salinity and pH monitoring programme already established under MISE. Working in conjunction with island water technicians as well as Government of Kiribati staff, a hydrological measurement and monitoring programme will be implemented on three islands. This would involve strategically selecting target groundwater wells to install data loggers for high-resolution (hourly) groundwater level and salinity measurements. This would also include training of the outer island water technicians and Tarawa MISE staff to undertake monthly manual water level measurements using a down-hole electrical water level meter (this is important for ensuring reference values for the data loggers, but also training for a future monitoring programme after the project ceases). In addition, this activity would have dependencies on Activity 2.1.1 where it would both obtain existing measurements but also co-design any further electromagnetic spatial measurements of the thickness of the freshwater lenses and mapping of the freshwater-saltwater interface (FWSWI) that needs to be implemented. The hydrological monitoring program would also need to feed into the development of the Water Safety Plans and any associated water quality monitoring or infrastructure investment as well as from the outputs of Activity 1.4.

This activity would also include some targeted field sampling for general groundwater chemistry, as well as environmental tracers for characterising and quantifying recharge and residence times of groundwater flow. The general chemistry while often routine sampling is often not carried out correctly and should be carried out appropriately to evaluate the changes in ionic composition (i.e. evolution) of the groundwater from the centre of the freshwater lenses towards the FWSWI. The environmental tracer sampling will assist by providing another means of estimating 'long-term' mean annual recharge rates, as well as residence times of groundwater flow from recharge to discharge areas (i.e. the FWSWI).

#### 1.3.3. Data analyses and interpretation for water balances and conceptual models

Desktop analyses of groundwater levels, elevation data, groundwater and seawater chemistry and tidal influences integrated with geological and geophysical data will be undertaken to develop new or refine existing water balances and hydrogeological conceptual models. The occurrence of freshwater underlying atoll islands has been well documented elsewhere (Falkland 2003). Falkland (2003), presented a generally accepted conceptual model for groundwater occurrence

in atolls, with the expected position and stratified nature of the freshwater lens relative to basal seawater and the transitional zone.

Water balance estimation will require data from Activity 1.2 including long-term precipitation and evapotranspiration data. Estimates of annual rainfall recharge and available water for Kiribati islands had also been made by previous studies, where a simple relationship between annual rainfall and annual recharge can be made based on water-balance studies on several islands, UNESCO (1991). The first estimate of recharge using data collected from recharge studies for several atolls and coral islands, including Tarawa has derived an empirical relationship between mean annual rainfall and calculated mean annual recharge for several low-lying islands. Falkland (2003), in using this approach, developed a spreadsheet based on the resulting polynomial equation from the plotted data to allow the estimation of recharge 'Rainfall vs Recharge.xls' for the islands of Kiribati. Falkland (2003) has also developed a conservative assessment of the amount of available water over time, based on a relationship between available yield and recharge, whereby the available yield increases as the percentage of recharge increases, and is based on modelling studies in high rainfall areas and a study of Christmas Island in 1993.

The current study will develop a more transparent, consistent and robust methodology for determining the extent of available water resources in on the island, including guidance on:

- A methodology for addressing existing knowledge gaps including: (i) the data review method required to identify new data needs, (ii) which data types (i.e. geology, groundwater level or chemistry, aquifer properties, climate etc.) are worth investing time and dollars acquiring, (iii) a range of methods for estimating the recharge component of the water balance as opposed to a the simple precipitation vs evapotranspiration methods;
- how the amount of available water in the freshwater lens as determined by using groundwater models changes based on changes in cumulative groundwater extraction rates, as well as changes in the water balance due to climatic affects (i.e. reductions in recharge)
- An evaluation of the new estimates of water resources with those previously used (Falkland 2003) as necessary to meet the levels of extractive use (current security of supply and actual use).
- If the water resource does not have a current plan for which the levels of extractive
  use are not clear, these parameters will be inferred where possible using existing
  information and any assumptions clearly stated. Inputs to the groundwater model can
  be varied based on existing data and other assumption so that a range of plausible
  outputs can be reported. Significant stakeholder engagement would be required with
  government and locals to determine the best model approach to adopt.

### Output 1.4: Coordinated and low-cost water quality monitoring system implemented in the outer islands

#### Activity 1.4. Implementing a coordinated water quality monitoring framework

Kiribati has some of the highest rates of water-related illness and lack of adequate sanitation and water sources in the Pacific<sup>40</sup>. This makes the provision of water and sanitation an urgent task.

-

<sup>&</sup>lt;sup>40</sup> National Sanitation Policy 2010, Government of Kiribati

The main reason for the high rate of illness is the state and lack of protection of the groundwater sources on which most people on the Outer Islands rely.

Sound knowledge of the performance of water supply and sanitation systems is critical for informing water management decisions and planning and this requires systematic monitoring, analysis and reporting. Many past water and sanitation projects in Kiribati identified this as a critical element for having sustainable water supply and sanitation systems. However, water related monitoring and analysis activities undertaken by MISE, MELAD and the Ministry of Health have been less consistent in the outer islands than in South Tarawa, with high transport costs and lack of resources noted as key challenges to reaching outer islands.

Apart from the need to provide means that increase and broaden the monitoring of water resources across the islands of Kiribati, another major challenge is that all of the important monitoring is undertaken by different Kiribati Ministries and the data gathered is not stored centrally, or shared, reducing the impact of the sampling undertaken. In addition, the reports from the KIRIWASTAN project also noted that testing on many of the islands is limited due to a lack of appropriate resources (White, 2010).

It is noted that the Ministry of Health and MELAD have responsibility for the majority of the health-related monitoring that is undertaken, and it is proposed that much of the interactions relating to water quality will be with staff from these ministries to maximise transfer of knowledge and skills. Despite this, it will remain important to also work and partner with MISE and the Kiribati Meteorological Service as their data and analyses will be also important to the overall determination of water quality and quantity on the different islands, as well as for the development of improved data collection and sharing.

As obtaining data and information for baseline and ongoing monitoring requires a coordinated effort across the Ministries responsible for water quality monitoring this project component will work to establish the baselines and longer-term water quality monitoring programme across the ministries to create a coordinated effort and centralised, on-line information and data repository system.

### 1.4.1. Assessment of current water quality monitoring and reporting including baseline setting

An initial rapid assessment will be undertaken to assess what is already in place, what coordination mechanisms are in place amongst the responsible Ministries, exploration of how data is collected, analysed, reported and stored, and any gaps in the current structure. This would also include a review of the 'Groundwater and Rainwater Monitoring Guideline' and ascertain its appropriateness to build upon as the framework operating under this Project.

Recommendations from the rapid assessment will assist the guidance of the implementation of a coordinated water quality and quantity monitoring framework and the development of a centralised, on-line storage and reporting data repository.

### 1.4.2. Develop improved evidence on contamination sources and contamination control options

Previous reports have noted there is a persistent water quality issue on the Islands in Kiribati with it being documented that >90% of groundwater wells and rainwater tanks on Abaiang being positive for *E. coli*, a microorganism commonly used to indicate the potential presence of faecal contamination. This has been linked to the contamination via poorly constructed wells, roaming

animals on and around the islands, the shallowness of the freshwater lenses, and importantly, the near complete lack of adequate sanitation.

Previous reports have there is a persistent water quality issue on the Islands in Kiribati with it being documented that >90% of groundwater wells and rainwater tanks on Abaiang being positive for *E. coli*, a microorganism commonly used to indicate the potential presence of faecal contamination. This has been linked to the contamination via poorly constructed wells, roaming animals on and around the islands, the shallowness of the freshwater lenses, and importantly, the near complete lack of adequate sanitation.

Understanding whether contamination comes from humans or animals can be vital in determining the relative risk. Human faecal contamination is a higher health risk to humans than establishing appropriate mitigation and water safety practices. The detection of *E. coli* in drinking water remains a cornerstone for indicating there is a potential problem. For non-drinking water sources, the detection of *E. coli* is more problematic as there are multiple sources of *E. coli* as this bacterium is present in the intestines of most warm-blooded animals. Thus, in environmental waters the presence of *E. coli* is of limited use to determine water quality risks.

There are now more modern methods becoming developed that are based on the detection of microorganisms that are found only in specific animals. An example if the *Bacteroides* HF183 strain that is only present in human intestines. There are other specific microorganisms for pigs, dogs, birds, goats and many more. These animal-specific microorganisms are termed Microbial Source Tracking (MST) microbes. By detecting one or more of these specific MST microbes in a water source, an improved level of risk from microbial pathogens can be made compared to just the use of *E. coli* (with the risk from contamination by human faeces being the highest).

The other advantage in using MST microorganisms is that new molecular techniques are commonly used which is quicker, more sensitive and has a higher level of accuracy. Recent advances in molecular technologies now means that this detection method can be used in remote locations. The technology to be used in this project in Kiribati is produced by the company Biomeme (<a href="https://biomeme.com/">https://biomeme.com/</a>). This technology is already being demonstrated in remote areas of Africa and other areas. The operational costs are only approximately three times more than the current *E. coli* method used in Kiribati and provide a quantitive result on several organisms rather than the simple presence/absence results obtained by the current coliform testing. The system is simple enough that the procedure should be able to be operated by on-island water technicians. The consumables are also provided in a dehydrated form that does not need sophisticated storage or cooling which can enable longer term storage of consumables which helps with issues relating to infrequent supplies to the outer islands<sup>41</sup>.

The intent is to provide a PCR unit to each of the three islands used in this initial phase of the work. The local island water technicians and relevant Ministry staff will be trained in how to operate the system, after which the units will be left with the nominated Island Technicians for on-going use.

-

<sup>&</sup>lt;sup>41</sup> An additional benefit of the Biomeme real-time PCR system is that it is designed for the results to be uploaded to an internet-based data storage system as well as being easily visualised by local communities. By uploading the data to a centralized, internet-based data storage. Using this as a central pillar that can be used towards the development of a central data site that holds all Kiribati water quality and quantity data

There may also be a need, to be determined during scoping stage, to explore the transport rate of materials through the groundwater using a preliminary onsite rhodamine-based tracer test, backed up by more detailed laboratory analysis of groundwater age and chemistry.

The data of the sources of groundwater contamination along with information on groundwater residence times can be used to develop appropriate Water Safety Plans (which is part of Component 2) as well as being direct evidence for the local communities on why and how water quality in wells can be protected.

The development of workable Water Safety Plans (refer Activity 4.3) will require the input of sound, evidence-based information on the types and sources of contamination in water sources (both groundwater and tank water). Assuming most islands are similar in respect of water quality, this activity aims to establish evidence that can be used to **infer water quality risks** associated with contamination sources and contamination control options in the development of water safety plans in the 11 islands. However, this evidence collection activity will only be undertaken in three islands.

This activity will include the following and be undertaken in three targeted outer islands:

- Water quality sampling and testing
- · Surveys of physical conditions associated with sampling sites will be evaluated
- Preliminary Water residence and water travel time assessments
- Testing of remote monitoring of targeted water quality parameters
- Development of an on-line Data storage system

#### Output 1.5: Collation of the evidence and analysis of the options

#### Activity 1.5. Collating evidence and analysing options for water management

Evidence is used to guide subsequent management action. Therefore, this activity proposes to utilise available evidence to guide what type of options that could be used to improve access to safe, equitable and reliable water supply in the Outer Islands (refer Component 2). A risk and reliability-based approach will be adopted for analysing the different options. The activity will be undertaken in collaboration with MISE staff and water technicians as much as appropriate and feasible in order to train staff "on-the-job" and later through mentoring.

Options that may require further explorations include: demand management; rainwater harvesting; seasonal pumping strategies; community water supply augmentation; vegetation management; and use of infiltration galleries etc. There is also a need to estimate the amount of water lost through evapotranspiration in order to estimate the benefits of strategies like vegetation clearance on groundwater reserves.

Another option would be to use real-time hydrological information to adapt pumping strategies, or to strategically choose locations from which to pump water over distances. All these options will require further explorations before they can be 'on the menu' for Component 4.2 - 4.4 (planning), and Activity 4.1 (decision making).

Assessment of options for the improved water supply may include assessment of:

• The potential of the aquifer to accept additional recharge. This will require determining if there is enough storage capacity available during the wet season. This will be done

- by using information gathered in the Activity 1.3 on water levels and aquifer characteristics.
- The potential for rainwater harvesting to provide reliable and safe water supply, including design guidelines that define the expected level of supply reliability, as a function of tank volume, catchment size, expected demand and available rainfall.
- The potential use of in-stream or flow interruption structures such as check dams and
  or use of infiltration galleries to enhance recharge. This activity is quite well
  established for islands (e.g. Dahlqvist et al. 2019) but options may be limited on atoll
  islands. This will be done in conjunction with Activity 1.3 (Hydrological modelling)
  when a groundwater model is established.
- The potential for vegetation management or thinning to enhance recharge (e.g. Hejizian et al. 2017). This will be done in conjunction with Activity 1.3 (Hydrological modelling) when a groundwater model is established.
- The potential to conjunctively use rainwater tanks with aquifer recharge to maximise water security on municipal or community buildings. This will be done in conjunction with the climate rainfall analysis.
- The potential for alternative configurations (e.g. centralisation of borefields towards the centre of the freshwater lens) and use of seasonal pumping strategies of the community water supply to maximise water security. This will be done in conjunction with Activity 1.3. Currently much of the pumping is close to the freshwater/saltwater interface. If the pumping could be moved more towards the centre of the freshwater lens there may be large gains not only in water security but also for Activity 1.4 (water quality testing) in terms of groundwater quality and management.

The activity will produce a report on the feasibility of different options.

#### Output 1.6. Strengthened weather and climate services

### Activity 1.6. Weather and climate services to strengthen climatic conditions information

Although there are a number of completed and ongoing projects in Kiribati to improve weather and climate data collection to support early warning and climate change adaptation, there remain areas which require further support in terms of improving early warning systems and providing the necessary data to strengthen climate adaptation. Kiribati's geographical location (i.e. islands scattered across 3.5 million square kilometres of ocean), requires an efficient communication system especially when it comes to real time analysis and transmission of weather, climate and ocean observed data.

The need for an improved communication system in the outer islands is highlighted through a number of Government strategies including:

- The NAPA report (January 2007) identified the upgrading of the Meteorological Services as number five in a list of nine key priority actions. The current status of the National Meteorological Services (NMS) has been in disrepair for a substantial length of time due to inadequate equipment and staffing, particular for the outer islands observing stations.
- The Kiribati Vision 2020 (KV20) Pillar 2 highlights the need to modernize the management and monitoring of weather and climate in the country for a secure, safer and peaceful Kiribati.
- Strategy 2 in the KJIP on improving knowledge and information generation highlights the need to improve and strengthen the capacity of the KMS in terms of collecting, managing

data and information on weather, and the establishment of an effective monitoring system to improve early warning for all hazards.

Strengthening weather and climate services on the outer islands is challenging due to the lack of systems on these islands integrated with the national system based in South Tarawa. For example, out of the 18 inhabited islands, only five islands have an operational manual station – Tarawa, Butaritari, Beru, Kanton and Kiritimati. These stations report on weather conditions every six hours via vhf radio and email except for the stations on Tarawa and Kiritimati Islands where international airports are located, and part of the requirement is to provide hourly weather updates.

A number of previous projects have provided the funding for procuring and installing a number of automatic weather stations. For example,

- The LDCF Food Security Project funded and installed three additional automatic weather stations on Maiana, Abemana and Nonouti, putting the number of operational weather stations in Kiribati at eight in total. The three new automatic weather stations transmit hourly data directly via satellite to Kiribati Meteorological Service (KMS) with a monthly reasonable fee.
- The UNDP RESPAC Project agreed to expand the automatic weather station installation to another five islands Butaritari, Tabiteuea Meang, Nikunau, Arorae and Banaba.
- The Atoll Water Security Project provided support in funding the installation of nine datalogger rain gauges on nine selected outer islands in the Gilbert Group (refer Table 4) which already have weather stations. The type of rain gauge installed will automatically store rainfall data in the datalogger and this will be downloaded every month and posted to KMS's main office in Tarawa. The newly installed rain gauges may improve the quality of rainfall observations, however, downloading and datalogging from the outer islands to KMS and vice versa remains a challenge.

The project will need to ensure reliable and updated information on weather and climate is available to support the strengthening of planning and decision-making in the outer islands of Kiribati. Whilst the information collected through this activity has broader implications across Kiribati and for the Government, under this project, this activity will be instrumental in determining options on water resource interventions in the islands. The information will also be used to strengthen the coordination mechanisms between the Government and the outer islands, with the data received to be directly linked to the work undertaken on climate projections (Activity 1.2), the drought response plans (Activity 4.2) and the water safety plans (Activity 4.3).

To support strengthening the collection of reliable data and updated weather and climate information in the outer islands, the activity will include:

- Upgrading at least four of the nine selected datalogger rain gauges to add a cost-effective telemetry system that can transmit real-time rainfall data via either an internet or telephone network. The system is already installed and operational across a number of Pacific Island countries and abroad and has been found to be effective in terms of early detection of possible hazards caused by rain.
- Equipping the weather forecasting unit within the Kiribati Meteorological Service (KMS) to improve the timeliness and quality of weather forecast provided for the nation. This includes the provision of visual weather software which will enable forecasters to visualise, analyse and incorporate weather observations from all stations into weather forecast

preparations. The improved capability will strengthen the coordination mechanisms between the national Government and the outer islands. The software will also let KMS provide weather forecast aviation which is currently provided by Fiji Meteorological Service (FMS). There are a number of staff currently completing meteorologist trainings in Australia and New Zealand, but limitations in forecasting tools is a key challenge to improving weather services. Extreme weather events are expected to become more severe and frequent in the future and supporting this forecasting need will also contribute towards Kiribati's early warning system.

3. Whilst KMS personnel are completing meteorological training overseas, there is a need to improve the capacity of KMS personnel who are working at the national headquarters. The project will provide capacity building opportunities (both formal and informal) to KMS personnel on drought outlooks, collection, analysis and reporting of data from the equipped deployed under Activity 1.6 and Activity 1.1, and maintenance of the equipment procured and deployed under the project.

Table 4. Kiribati: Summary of meteorological / climate / groundwater monitoring

Island (Inhabited)	Historic monthly rain data	Synoptic stations (Manual station)	Aviation Weather stations (Manual and Automatic)	Telemetered AWS	AWS potentially funded under RESPAC	Groundwater	Atoll Islands Water Security Project (NZAID) Rain gauge + data logger	AF Proposal	Tide gauges	Wave buoy
Makin	1955-1990						✓	V		
Butaritari	1945- Present	<b>√</b>			V			V		
Marakei	1954-1995						<b>√</b>	V		
Abaiang	1950-1992						<b>√</b>	V		
North Tarawa										
South Tarawa	1947- Present	✓ (Bet)	<b>√</b> (Bon)	<b>√</b>		<b>√</b> (Bon)			✓ (DFAT)	✓ (Bon)
Maiana	1955-1988			<b>✓</b>				V		
Abemama	1944-1997			<b>✓</b>						
Kuria	1955-1994						<b>√</b>	V		
Aranuka	1955-1995						V			
Nonouti	1953-1991						<b>√</b>	V		
Tabiteuea (North)	1958-1991				<b>√</b>					
Tabiteuea (South)	1960-1991						V	V		
Beru	1944- Present	<b>√</b>						V		
Nikunau	1955-1992				V			V		
Onotoa	1953-1996							V		
Tamana	1950-1996									

Arorae	1950-2002			✓			
Banaba	1904-1998			V	<b>√</b>		
Kanton	1937- Present	<b>V</b>				<b>√</b> (UH)	
Teraina	1947-1990				<b>✓</b>		
Tabuaeran	1931-2002						
Kiritimati	1949- Present	(Banana)	<b>√</b> (Banana)			<b>√</b> (UH)	

#### Synoptic stations:

3 hourly manual weather recording, daily rainfall

#### Rain gauge, data logger and manual download:

- ✓ (ws) installed under water security project,
- ✓ (ws) supplied under water security project but yet to be installed (as of August 2019). \*Note if AWS for Banaba funded under RESPAC the rain gauge at Banaba will be relocated to Abaiang.
- ✓ Other (Bonriki water gallery/Airport and KMS compound in Betio).

#### **Telemetered AWS:**

- Airport AWS at Bonriki and Cassidy (KMS does not get access to the data at present)
- ✓ AWS (no rainfall) at Seaframe gauge at Betio Port / 3 AWS installed by NIWA on the Food Security project (all telemetered).

#### **RESPAC** project:

7 AWS initially requested. May be reduced to 5 so Kanton and Tabuaeran would not go ahead.

#### AF Project:

Potential for telemetry on existing rain gauges

No current automatic rain gauge or telemetry

## Component 2: Water harvesting and supply systems in the outer islands

Outcome 1: Government of Kiribati and local communities are mainstreaming the use of evidence to inform policy and make decisions to enhance resilience under future climate change

### Outcome 2: Joint decision-making between Government of Kiribati and Island Councils to determine water facilities based on evidence

The National Water Resources Plan highlights a number of priorities for water harvesting and storage including:

- Water pumps/pipes to get water from good sources to settlements and homes
- Protect water wells
- Assess and locate available water on the islands
- Water conservation at home (including awareness raising)
- Improve sanitation, construct toilets
- Water conservation in piping systems
- Install rainwater tanks

However, it has been demonstrated in Kiribati that for each new water and sanitation strategy, whilst the technological solution may seem simple and straightforward, there are generally many considerations that need to be accounted for in order to make it work. For example:

- Groundwater is readily accessed with the construction of simple shallow wells, with many households owning their own wells to provide their domestic water needs. There are many advantages to maintaining groundwater as the dominant water source in the outer islands. These include its accessibility; the people's historical reliance and cultural acceptance of it; its relatively low access costs, and its inherent resilience to drought. However, there are concerns over water quality when groundwater is accessed through poorly constructed wells. A review by the KIRIWATSAN Project of well survey data for some outer islands taken in correlation with well construction features indicates that many are subjected to contamination due to poor construction, unsanitary methods of water access, as well as inappropriate location issues.
- Rainwater harvesting has been limited in its application primarily due to the predominant use of natural roofing materials such as pandanus and coconut, which are unsuitable for rainwater harvesting. The cost and accessibility of permanent roofing materials and rainwater harvesting infrastructure (tanks and guttering) is often prohibitive for general use of rainwater harvesting by the householder. Rainwater harvesting is therefore limited to churches and maneabas. Discussions with village communities, during the water resources assessments, indicate there is a preference for rainwater, which is considered to be of a higher quality than groundwater.

Studies<sup>42</sup> show a number of factors which also need to be considered for successful outcomes including:

Water resource action	Important factors for promoting successful outcomes
Management of water reserves, i.e. protection of freshwater lens from pollution and over-extraction	<ul> <li>Community agreement</li> <li>Government of Kiribati institutional commitment and strength</li> <li>Monitoring of outcomes</li> <li>Employing a culturally and sensitive process for engagement</li> </ul>
Rainwater harvesting for the purpose of drinking and cooking water	<ul> <li>Sense of ownership for infrastructure by those who use the water.</li> <li>Having an adequate design that can withstand cyclones and which can maintain the physical integrity of the system and thereby ensure good water quality and taste.</li> <li>Enough skills and funds available to manage the systems</li> <li>Adequate sizing of systems so that reliability can be ensured even during times of droughts</li> </ul>
Desalination	<ul> <li>There are no better sources of water available, i.e. it's the last resort.</li> <li>There are enough funds to pay for ongoing maintenance and operation.</li> <li>There is a reliable energy source.</li> <li>There is a preventative maintenance schedule in place.</li> <li>There is good access to source water.</li> <li>Spare parts can be readily sourced</li> <li>Operators are trained and skilled</li> </ul>

Furthermore, several lessons learned from previous projects (captured in the National Sanitation Policy 2010) highlight a number of areas for consideration including:

- Local customs and traditional practices in South Tarawa have dictated a less-thaneffective and a higher-cost approach to sanitation;
- Water, sanitation and land tenure issues are interlinked;
- The information is not getting to the local island communities in a way that enables them to become active participants in setting up remedial activities to improve sanitation and water quality;
- Multi-dimensional projects require effective coordination;
- · Organisational and attitudinal change requires time;
- Service improvement requires sufficient human resources and the direct involvement of the local communities; and

4

<sup>&</sup>lt;sup>42</sup> Moglia, M., P. Perez, and S. Burn, *Assessing the likelihood of realizing idealized goals: The case of urban water strategies.* Environmental Modelling and Software, 2012. **35**: p. 50-60; Moglia, M., P. Perez, and S. Burn, *Modelling an urban water system on the edge of chaos.* Environmental Modelling & Software, 2010. **25**(12): p. 1528-1538

Simple and least costly solutions will be the most appropriate and sustainable.

These considerations were reinforced during stakeholder consultations and site visits to the outer islands during the planning process. A number of areas where highlighted to be included into the project implementation of interventions:

- Agreement with the island councils and *Unimwanes* in the choice of water and sanitation solutions is of critical importance, and notions of fairness needs to be taken seriously in discussions.
- Agreements about who undertakes the required labor needs to be resolved as there
  needs to be a recognition that those who work will likely forego alternative income from
  fishing or otherwise. The work may also sometimes be quite hard.
- Community members need to be involved in the design of solutions, and this needs to include all the relevant stakeholders, i.e. youth groups and women. This will ensure that designs are fit for purpose.
- Any new infrastructure needs to be able to withstand storms, cyclones and any other weather-related events.
- Sanitation still presents challenges in terms community acceptance and adoption. It is common that new sanitation facilities remain unused. This indicates a behaviour change challenge that needs to be resolved before new infrastructure is being installed.
- Rainwater harvesting now seems to be largely accepted by the community, and it is widely adopted and used. This is a very positive sign that should be built upon as this would be the primary alternative to using the increasingly vulnerable groundwater resources.
- Ensuring ongoing operation and maintenance is critically important and without it, any
  infrastructure investment will fail. There needs to be clarity of roles and responsibilities
  in this regard, and the Government of Kiribati needs to ensure that staff are adequately
  trained and resourced to be able to carry out assigned roles. Inevitably, community
  members will also play a key role in the operation and maintenance of infrastructure,
  but this relies on community agreement.
- Standardisation of technologies and materials will assist in the implementation and sustainability of the action. Standardisation enables materials and parts to be more commonly accessible, and skills, expertise and experience to be more easily shared and transferred. The issue of standardisation was also raised as a priority consideration by the Ministry of Infrastructure and Sustainable Energy during the project stakeholder consultations.
- The project will ensure that appropriate wages will be paid per assigned task. This is particularly important in the case of requiring community members to provide construction labour free of charge as has been the case in previous projects on the outer islands. Core labour rights on gender, respect, work hours and national labour standards will be respected.

Building these lessons and considerations into the decisions and implementation of water and sanitation infrastructure, the Project will undertake the installation of interventions in two approaches: (i) in the scoping phase of the project, an assessment of current water harvesting and supply systems will take place, including quick solutions aimed at immediately improving the water safety and water access for target communities and; (ii) utilising the results from Component

1, work with communities to develop options for the best solutions to deliver long-term water access.

#### Output 2.1. Assessment of current water and sanitation infrastructure

## Output 2.2. Early water safety interventions e.g. covering of wells and installation of pumps in identified villages under the assessment

### Activity 2.1: Assessing current water harvesting and supply systems and implementation of 'early win' interventions

Activity 2.1 aims to build upon the current platform of water infrastructure in the outer islands with a particular focus on water safety. This will be undertaken through the implementation of simple, cost-effective solutions to secure safe water on current village wells and provide drought-vulnerable villages with access to rainwater harvesting facilities in the early stages of the project. The following activities will be undertaken to meet this objective:

#### 2.1.1. Assessment and survey of water and sanitation infrastructure and conditions

To underpin scientific evidence base around climate change, sea level rise, groundwater systems and water quality, another key part of understanding the local context is about knowing exactly what is available in each of the islands, in terms of water supply, sanitation and available resources. Together with the scientific evidence, this activity is a mapping of baseline physical conditions provides the basis for planning activities (Component 4) and decision-making (Component 1).

This activity will involve a survey of the physical water and sanitation related conditions across the three selected islands (e.g. Tab South, Kuria and Onotoa). This will include a survey of villages and populations, mapping wells, including their condition and type, as well as identifying and mapping out any infiltration galleries and associated pipes and pumps, desalination facilities, as well as rainwater harvesting capacity, conditions and potential. It will record numbers and locations of wells and rainwater harvesting systems as well as a range of other parameters. The results will inform other activities within Component 2 directly and within Component 1 and 4 indirectly.

The activity will involve a full physical survey in the three targeted islands. The results of the assessment will be developed into recommendations for undertaking actions to secure water safety in these islands through early intervention (refer sub-activity 2.1.2). Depending on the results of the monitoring and evaluation assessments as to the success of the early interventions, further assessments on the remaining eight islands may be undertaken.

#### 2.1.2. Securing safe water through improving current water infrastructure

Guided by the results and recommendations from the assessment / survey undertaken in sub-activity 2.1.1, the project will work with communities in the three outer islands to undertake:

- i. The covering of wells and installation of pumps e.g. Tamana or Abaiang pumps. These pumps are utilised throughout the outer islands and are effective and inexpensive to install and maintain.
- ii. Install rainwater harvesting systems in drought-vulnerable villages in the target islands. The installation of initial rainwater systems will enable the communities to

access rainwater whilst the project is progressing with undertaking the information and data assessments required to meet their future needs.

The implementation of these early wins will be assessed as part of the 'real time' monitoring and evaluation programme to ascertain the success of this initial set of interventions. Depending upon the results from the M&E assessment, the early interventions may be scaled up across the remaining outer islands.

## Output 2.3. Selected villages have water harvesting and supply facilities installed in line with climate change projections

### Activity 2.2. Implementation of long-term options for water harvesting and supply systems in the target islands

The findings and recommendations from Component 1 will lead to viable and feasible options for long-term water harvesting and supply systems in the target outer islands being developed for consultation with the outer islands and Government of Kiribati. Lessons from previous projects illustrate the need to not pre-empt what the options may be, however, the findings from Component 1 will review groundwater, rainwater and desalination options to assess viability. The full work programme and budget for Activity 2.2 will be developed in the latter phases of the project.

#### Output 2.4. Socio-economic benefit analysis

## Activity 2.3. Determining the sustainability of water and sanitation programmes in climate change adaptation

To assist in determining the sustainability of water and sanitation programmes in climate change adaptation, the Project will undertake a formal, systematic socio-economic benefit analysis.

This analysis will be at multiple levels, from national economy (GDP) scale to householder level within the island villages who are the primary beneficiaries of the project. The outputs of this analysis will provide estimates of 'return on investment' using a combination of standardised quantitative econometrics and related qualitative metrics comparing the current state, with no intervention (counter-factual) to one or more future states, following project interventions. It is expected the outputs will provide the economic rationale for future/ongoing investment in support of on-ground interventions to enhance long-term resilience of the outer islands of Kiribati in relation to climate change impacts on water security and sanitation. In summary this activity will include:

- Implementation of the Pacific Cost-Benefit Analysis Framework for Climate Information Services for Pacific Island Countries, as developed for GCF Vanuatu Project, including economy to household scale analysis of the impacts of project interventions
- Analysis of project adaptation scenarios compared with counterfactual scenarios without intervention, using General Equilibrium Analysis approach modified to suit Kiribati outer islands
- Data inputs from other activities in Component 1, to address triple bottom line (economic, social and environmental) outcomes as appropriate

Complementing the socio-economic benefit (SEB) analysis, the project will also collect and analysis additional information as needed through a series of focus studies, monitoring programme and data collection. The results of the SEB analysis, focus studies and the broader monitoring programme implemented by the project will be shared with stakeholders and made publicly available through communication channels the project will establish.

#### **Component 3: Piloting sanitation approaches in the outer islands**

### Outcome 4: Village-led, culturally appropriate sanitation facilities are in use in the targeted sites

Projects conducted by international donors over the past decade have included water and sanitation infrastructure improvements and associated educational programmes to raise awareness of the importance of safe potable water supplies and adequate sanitation among l-Kiribati. However, many of these programmes in developing infrastructure have not taken into account the cultural appropriateness when addressing sanitation matters. Whilst composting toilets have been built under previous projects e.g. KIRIWATSAN, in many cases these are disused due to installation in the wrong location, and cultural sensitivities in their use and the handling the waste compost etc.

Donor funded projects have traditionally been designed with an approach that allows limited community involvement during project design and implementation. Site visits to three outer islands in Kiribati during the planning phase highlighted the importance of community consultation and buy-in to ascertain the most appropriate sanitation facilities which are culturally appropriate and acceptable.

A community-based approach to enable communities to fully engage in deciding their priorities, weighing the different options, appropriate levels of service in relation to costs, acceptability of the proposals, and monitoring of improvements will be essential for successful and sustainable outcomes of this project.

This project will build upon the lessons learned from previous projects and working with current programmes (e.g. WASH), will undertake a programme of community engagement in developing viable, culturally appropriate options for sanitation.

The Component will be structured around a two-pronged approach:

- 1. Develop a pilot programme working with targeted villages to determine the most environmentally and culturally appropriate approaches to sanitation solutions and testing these approaches.
- 2. Support the implementation of the UNICEF WASH Programme across the outer islands. The WASH programme will be scaled-up to incorporate all sectors of the village community i.e. schools, medical facilities, women's groups, youth groups, men's groups and vulnerable people.

### Output 3.1. Analysis of factors influencing behaviour, attitude, constraints and incentives towards sanitation in the outer islands

#### Output 3.2. Village designed sanitation options developed

### Activity 3.1. Identifying, testing and evaluating culturally appropriate sanitation approaches

Understanding how people in the outer islands relate to sanitation options and what the barriers and constraints are to effective implementation of options is critical for the long-term sustainability of any proposed sanitation solutions. Furthermore, any proposed solutions must be driven and developed by the community itself in order to ensure ownership or buy-in into the process and the motivation to undertake the change in practices needed. Lessons from the Pacific region in the implementation of sanitation approaches has demonstrated the broad-based approach to sanitation of 'one size fits all' is not effective in changing practices at the broad scale, and more individualised approaches driven by the community itself, may be needed.

This activity aims to work with targeted villages in the outer islands to develop culturally appropriate sanitation approaches based on an island approach. To begin, the activity involves the undertaking of a sociological survey (in conjunction with Activity 4.1) with the aim to understanding the following:

- 1. Community-level collection of qualitative data on existing sanitation practices and how sanitation practices are embedded in cultural, social, economic and geographic contexts:
  - Existing sanitation practices (time, place) and how these differ according to demographic characteristics such as gender, age, social status etc;
  - How sanitation practices are associated with livelihood practices, cultural norms, perceptions of water and health, and roles and responsibilities of community members;
  - Perceptions of past sanitation interventions
  - Perceptions of the role of individuals, households, island organisations (e.g. church), national government, national civil society, donors in sanitation interventions.
- 2. Identification of behavioural as well as broader contextual factors which contribute to the persistence of poor sanitation practices.

Utilising the results from the survey, a 'menu', based on review of internal best practice of culturally appropriate sanitation behaviour approaches will be developed, with the most promising approaches selected for trialling.

The process would start with a desk-top based review of best practice, and the output would be a report and communications materials that could then be used in rapid appraisal process with photos and communications materials. The interview process using rapid appraisal methodologies with the Government of Kiribati stakeholders and experts will help to make sure assumptions about appropriateness will be evaluated.

To be able to collect data from local communities about the appropriateness of different sanitation solutions, Q-methodology will also be used to elicit tacit knowledge. Q-methodology is based on visual representations of issues and ranking, and the benefit of the approach is that it is particularly suitable for participants with low levels of literacy.

Building on appropriate community engagement, design and training, community-driven options will be installed in select locations and the project will monitor the following outcomes through follow up visits:

- 1. Use of facilities: to what extent have the facilities prompted behaviour change
- 2. Operation and maintenance of facilities: the condition of the facilities over time
- 3. Roles and responsibility: understanding of who does what in relation to the new infrastructure
- 4. Self-reported householder benefits of the new facilities
- 5. Monitoring of any changes in the contamination of freshwater lenses.

When positive results can be demonstrated, these will then be scaled up as appropriate into other outer islands.

### Output 3.3. WASH programme delivered across all community groups in the outer islands

### Activity 3.2. Implementing approaches aimed at inducing long-term changes to behaviours and practices in water, sanitation and hygiene

Activity 4.3 will complement the approaches to community development on sanitation facilities by focusing on continued education and training of communities in the WASH principles (also linked to the water safety plans under Component 5). The importance of the education and awareness-raising of sanitation and hygiene is critical in reducing illness. A review undertaken by Bosch et al 2013<sup>43</sup>, illustrates hygiene interventions such as handwashing and hygiene education in childcare centres significantly contribute to reducing diarrhoeal disease.

Activity 4.3 therefore, focuses upon value-adding to already established programmes through: (i) working with current programmes i.e. UNICEF's WASH programme to continue to educate at the school and health facilities under WASH's new Outer Island programme; (ii) supporting established mechanisms in place in the Outer Islands as conduits for educating other sectors of the community i.e. women island officers, and; (iii) working with the UNICEF WASH to train the additional conduits (e.g. women's island officers) in the WASH techniques to ensure there is consistent messaging within the community. Through these mechanisms, the WASH programme will be rolled out to <u>all</u> sectors of the community.

The Project will work with already established networks to ensure the messaging is consistent and information outputs are relevant and appropriate for each audience. Collaborating with already established mechanisms and programmes will also ensure the continuity of the programme beyond the life of this project.

Ensuring these networks function efficiently will depend on two key factors. The first of these is the level of buy-in and involvement from the local communities across the islands and in the villages under the Project. To this end, these networks need to include dynamic feedback loops whereby the communities provide regular feedback into the training programmes and the

66

<sup>&</sup>lt;sup>43</sup> Bosch et al, 2013, 'Water and Sanitation' (Chapter 23) in Jeni Klugman (ed), *A sourcebook for Poverty Reduction Strategies (Vol. 2): Macroeconomic and sectoral approaches*, The World Bank Group

programmes are adjusted to ensure appropriateness. To elicit sustained and sustainable institutional and community involvement, there must be room for real stakeholder engagement throughout the Project.

The second factor is the efficient use of funds. The present budget for the Project demands significant strategizing to make the most of the limited resources. Where possible, the resources will need to be linked to other programmes to maximise the benefit. In this sense, the Project will collaborate with UNICEF to cost-share the implementation of the WASH programmes in schools and health facilities, and the training of outer island facilitators (e.g. women island officers) to ensure a more cost-effective approach to enable a greater application across the target islands.

The partnership arrangements to implement WASH across the target islands, therefore, focuses upon:

a. UNICEF WASH Programmes: Schools are important users of freshwater and education, particularly of children, plays a fundamental role in water conservation and protection. The Project will partner with UNICEF WASH to value-add and support their WASH programmes being implemented in the Outer Islands for schools and health facilities.

Kiribati has a specific WASH in Schools Policy (2015) that includes water supply, sanitation & hygiene facilities upgrade but fails to mention CCA or DRM. Other relevant WASH documents include island-specific water plans or drought plans, which vary in content and type, but often don't explicitly identify climate change. In general, the Kiribati WASH framework has a strong integration between water resources, water supply and sanitation, with climate change recognised across the constituent parts<sup>44</sup>.

b. **Ministry of Women, Youth and Social Affairs (MWYSA)**: A partnership with MWYSA will be established to support and value-add to the networks and training and information programmes the Ministry has established in the outer islands. The Project will also work with UNICEF WASH to train these networks in WASH principles to ensure consistent messaging across the various sectors.

The MWYSA has a network of focal points on each island – Assistant Social Welfare Officers – whose work areas span all matters under the MWYSA. These Officers are trained as social workers, advocates and raise awareness on human rights. The network brings people together for meetings and understanding social structures. The Ministry has also developed their network further consisting of Women Interest workers, Island Community workers, and Island Project Officers (who are based with the Outer Island Councils). Previously, this network undertook WASH-style information and training programmes, however, the focus has moved to other areas in recent years.

To engage with broader sectors of the community i.e. women, youth, vulnerable - the Project will partner with the Ministry to develop and implement WASH information and awareness trainings. This will include value-adding to the frameworks in place, training and mentoring, and development of information materials required to raise awareness and understanding within the particular sectors of the communities on water, sanitation and hygiene issues and to raise awareness and understanding of the Project's work including any proposed interventions.

<sup>&</sup>lt;sup>44</sup> UNDP 2014, 'Harvesting rainwater to improve access to safe drinking water and adapt to climate change: Spotlight on Kiribati', UNICEF

c. Other Networks: In addition to the UNICEF-led WASH programmes, attention is needed to capture those community members outside of the schools and health facilities. Established and new mechanisms will be developed through other Ministries, NGOs, Island Councils to work with members of the communities who do not receive information and training through the UNICEF or MWYSA networks. These networks will work closely with the project management unit in relaying information and training to communities in the outer islands on water, sanitation and hygiene matters. All three approaches will be closely integrated to ensure consistency in messaging and monitoring of uptake.

## Component 4: Strengthening coordination mechanisms for water resource management at Government, Island and Village level

Outcome 2: Joint decision-making between Government of Kiribati and Island Councils to determine water facilities based on evidence

# Outcome 3: Practices of the Government of Kiribati and outer island communities are consistent with the protection and sustainable and equitable use of water

The difficult challenges faced in the water sector span the responsibilities of a number of Ministries and local authorities. There are critical issues that need to be addressed through an enlightened and coordinated approach led by the Government using a whole-of-government approach and engaging the entire community particularly at the village and island level.

A comprehensive and coordinated framework for leadership and action for the supply of safe, adequate and financially, technically and environmentally sustainable water services to rural, outer island and urban communities in Kiribati and the protection, conservation, sustainable use and efficient management of Kiribati's water resources is the way forward for Kiribati<sup>45</sup>.

Improving the efficiency, transparency, responsiveness, coordination and cooperation of government institutions in water and sanitation will improve planning, efficiency, services and partnerships with the community<sup>46</sup>. Within Kiribati multiple Ministries have mandates in the water and sanitation sectors e.g. Ministry of Infrastructure and Sustainable Energy (MISE), Ministry of Health (MoH), Ministry of Environment, Land and Agricultural Development (MELAD) and Committees (e.g. National Drought Committee, National Sanitation Committee, Disaster Risk Committee, Island Disaster Committee).

The present governance arrangements relating to water and sanitation are viewed as ad-hoc and lack effective commitment to coordination in the planning and implementation of these sectors and for the regulation of the sectors to achieve the gains sought<sup>47</sup>. Moreover, the lack of effective coordination between these Ministries and Committees with the Outer Island Councils can encumber planning and disaster risk responses relating to water resources.

Furthermore, there are currently no mechanisms by which the community can participate in the planning and management of water and sanitation services. Previous attempts to form a stakeholder committee to improve management of water reserves on South Tarawa have lapsed due to lack of effort by all parties. The formation of village water and sanitation committees is an important mechanism for increasing participation at the local level<sup>48</sup>.

Efficient institutional arrangements and roles need to be achieved through clear joint decision-making frameworks, and refining, strengthening and formalizing the roles for the government, island councils, private sector, NGOs and the community.

<sup>47</sup> National Sanitation Policy 2010

<sup>&</sup>lt;sup>45</sup> National Water Policy 2008

<sup>&</sup>lt;sup>46</sup> Ihid

<sup>&</sup>lt;sup>48</sup> National Water Resources Implementation Plan 2008

This project aims to contribute towards improving the coordination in the water and sanitation sectors across the national level and the outer islands through refining the roles and responsibilities through the development and implementation of integrated water and sanitation management plans appropriate at the island level. The development of the plans outlined in this Component will be utilising the joint decision-making framework devised in Activity 4.1 and will incorporate appropriate information and results from Component 1.

Furthermore, the development and implementation of key water resource management plans, including ongoing preparation and maintenance of water facilities, to build the resilience of island communities against climate change impacts, will be key to the long-term sustainability of the interventions identified under the project. The widely dispersed nature of village communities in Kiribati means that it is essential for village communities to take responsibility for managing and protecting their water supplies. These will need to be adequately trained and resourced. Greater community awareness and a better understanding of water resource and sanitation issues can lead to improvements in health, water conservation and improved participation. Increased participation by the community is essential for strengthening community ownership of issues involved in water and sanitation systems, for supporting water source protection and sanitation strategies and for building partnerships between government agencies and the outer islands in planning and decisions.

This activity aims to build on already existing plans and fill identified gaps in the planning processes, leading to improvements in coordination between the national government and island councils. The project is focusing on three core areas to strengthen the capacity of the outer islands to diminish the impacts of, and adapt to, weather and climate impacts including: (a) drought response plans; (b) water safety plans and; (c) asset management plans. The plans will be integrated into Kiribati's national frameworks and processes (refer to Figure 15).

### Output 4.1. Coordinated water and sanitation decision-making model for Government of Kiribati and outer islands

#### Activity 4.1. Empowering community and government in joint decisionmaking

Lessons from previous water and sanitation projects highlight the critical importance of ensuring that local communities and the Government of Kiribati jointly agree on water and sanitation solutions to ensure intended outcomes. Specifically, these agreements need to include:

- a. Clarity on procedures for ensuring engineering designs are appropriate, i.e. they address community needs, designs are culturally appropriate and sensitive, and designs are consistent with Government standards and environmental and social safeguards.
- b. Clear roles and responsibilities regarding operation and maintenance. This includes ensuring adequate training and resources to complete any ongoing jobs and the sourcing of spare parts.
- c. Measures to protect the groundwater resources, i.e. to limit freshwater extraction to within sustainable levels, to clear vegetation on groundwater reserves, to limit animals or human activity on reserves.
- d. Frameworks on how to monitor and act on any adverse outcomes, i.e. limited water availability during drought as well as efforts to reduce contamination in the case of high incidents of water-related illness.
- e. Frameworks on how to monitor and act on issues concerning point-source pollution into marine environments, i.e. relating to waste disposal or other sources of contamination.

Achieving this is a challenging task. The project will, therefore, develop and trial new ways of empowering community and government in joint decision-making. To address this, the following activities will be undertaken:

- 1. Baseline mapping of decision-making practices in previous projects to be able to understand what has worked and hasn't worked.
- Co-design of an appropriate decision-making framework that achieves A-E above using best-practice principles and approaches for co-design of a decision-making framework that can be readily moulded and adapted to the different contexts in the Outer Islands.
- 3. Piloting and evaluating the approach in three selected islands, putting in place ongoing monitoring to confirm the validity of the approach and to maximise any learning to improve outcomes into the future.

This activity is strongly connected with other components of the project as the decision-making process needs to be informed by, and draw upon, the evidence base (Component 1) and lead to the development and implementation of relevant plans (Activity 4.2 - 4.4). As illustrated in Figure 14, the activity is a highly interactive and iterative process.

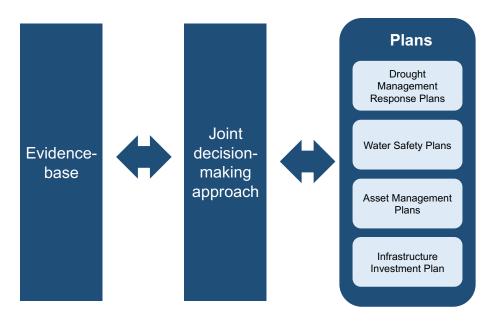


Figure 14: Interaction between decision making, evidence base and plans

As per Figure 14, how local communities and the Government of Kiribati jointly decide to improve water management will be facilitated to be based on best available evidence (Component 1) and planning activities (Activities 4.2-4.4). The joint decision will clarify roles and responsibilities, agreed rules and commitments, adequate resourcing, risk management approach, and ongoing monitoring of outcomes to facilitate that whatever options are chosen will be sustainable, effective and equitable.

Every reasonable effort will be made to allow opportunities for MISE, MELAD or Ministry of Health staff or even local consultants to participate and learn-on-the-job how to facilitate the joint

decision-making processes, and to provide mentoring and ongoing support for carrying out the tasks independently.

#### 4.1.1 Baseline mapping of decision-making practices in previous projects

In conjunction with, and feeding into, the development of Community Engagement Plans and the Gender Action Plan, a structured review of experiences in water and sanitation in Kiribati will be undertaken, with a focus on mapping the formal and informal governance that exists, the cultural and social norms that influence outcomes, in order to understand what has worked and hasn't worked in terms of achieving A-E above. Gender considerations will be explicitly considered in this activity and the activity will work with the Gender Officer and be guided by the Gender Strategy and Action Plan (Annex A).

The activity will be based on reviewing written materials, and complemented by interviews with Government of Kiribati staff, consultants and village councils; as well as through workshops whereby relevant knowledge and understanding will be elicited.

Undertaking the baseline will assist in the stakeholder mapping, and in understanding the variability of contexts in different islands. This activity will be undertaken during the scoping phase with the results to be incorporated into the development of a Community Engagement Plan.

This activity also needs to align and interact closely with Activity 3.1. which specifically explores socio-cultural factors in relation to the adoption of improved sanitation practices and technologies.

The activity will include:

- Review of literature and relevant reports.
- Interviews of stakeholders in Tarawa.
- Interviews with Village Councils in Outer Islands.
- Translation, analysis and reporting.

#### 4.1.2. Co-design of the decision-making framework

There is an unfortunate history of water and sanitation projects in Kiribati not achieving their intended goals. Despite best intentions, the reasons for less than optimal results are diverse, often related to social complexity, and quite often related to local physical conditions not necessarily taken into account in the decision-making processes. This can be resolved to a large extent by embedding multiple perspectives in the process of making decisions, resolving any conflicts and tensions associated with solutions, and to ensure that cultural sensitives and barriers are taken into account.

To address this issue, this activity will develop a consensus-building tool within an appropriate decision-making framework, involving Government of Kiribati representatives, community representatives and experts.

Sub-activity 4.1.2 involves co-design of an appropriate decision-making framework that achieves A-E above: using best-practice principles and approaches that can be readily moulded and adapted to the different contexts in the Outer Islands.

The outputs of the decision-making framework, when applied in an island, should be the island-level drought management response, water safety, and asset management plans. This requires a high level of linkage and coordination between Components 1, 3 and 4.

It is imperative that this is done with all the relevant evidence (Component 1) and all relevant stakeholders. Therefore, a wide diversity of stakeholders in water management will be identified to participate in joint decision-making, including landowners, civil society, government department representatives, traditional knowledge holders, community leaders and representatives of youth and women's groups. Transparent and inclusive selection criteria will be used. Identification of key questions to guide analysis will be conducted, with input on as wide a range of issues as possible from all stakeholders. The framework will depend on collecting and merging identification of key questions to guide the analysis.

Collecting and merging viewpoints of different stakeholders to build a shared representation of water as part of a cultural and socio-ecological system and simulation of system pressures through various interactive engagement activities will enable communication among different groups and encourage joint decision-making and shared ownership on future water management pathways.

The following interactive engagement activities will be undertaken to help define the decision-making framework:

- Participatory modelling workshops using serious games as has previously and successfully been applied in North Tarawa in the AtollGame experience (Dray et al. 2006a; Dray et al. 2006b; Dray et al. 2007). This involves turning the complex interactions around water and sanitation issues into an interactive game that can be played out with different actors around the table. This helps to allow different stakeholder groups to "connect the dots": understand each other perspectives (by reversing roles), understand the impact of one's decision on the system and on others, understand where the bottlenecks and leverage points are, and ultimately explore new alternative management scenarios. Serious games help to foster constructive discussions about joint solutions and have a track record of breaking existing stalemates.
- Scenario planning activities, to allow villagers and Government of Kiribati staff to explore and rehearse plausible futures that may challenge their assumptions and preexisting thinking. This aims to make sure that any decision-making approaches and frameworks are robust to future challenges.

#### This activity includes:

- Development of a conceptual model of water and sanitation decision-making based on the results of sub-activity 4.1.1. This will also include turning it into a participatory agent-based model that can be used to explore scenarios.
- Translation of a conceptual model into a gaming exercise that is engaging for villagers and Government of Kiribati to participate in, and associated discussions about a decision-making framework.
- Training of the local team in the participatory gaming approach.
- Participatory gaming workshops in 3 islands with 2 games in each. Potentially, to be determined during scoping, some of the games will be run with women-only, and some of the games will be run with men-only to elicit particular gender perspectives which may otherwise be hidden.

- Analysis and synthesis of results leading to a formulation of one (or several) draft decision-making framework(s).
- Gaming workshop run with people in Tarawa to socialise and legitimise the approach.
- Scenario planning activities to rehearse plausible futures, for social learning, exploring
  potential blindspots, and possible dilemmas with Government of Kiribati
  representatives and other key stakeholders.
- Developing clear communication materials on how to apply the decision-framework. Ongoing reporting and mentoring in the application of the framework.

## 4.1.3. Piloting and evaluation of the collaborative decision-making approach in target Outer Islands

The decisions that create the foundation for water safety plans, asset management plans, drought management and response plans, and infrastructure investment plans require a level of consensus between Government of Kiribati and local communities which have a diversity of views and perspectives. Reaching consensus solutions requires a considerable amount of negotiation, sharing of perspectives, rehearsing of possible futures, etc., and sub-activity 4.1.2 should develop an approach that can to achieve this. Sub-activity 4.1.3 aims to test the approach for the purpose of social learning and refining the methodology. The result should build on and refine the approach developed in sub-activity 4.1.2, so that a robust approach for consensus-building can be used for remaining islands.

The resulting approach, which should be clearly defined, should be tried in 3 islands (possibly the same islands as where sub-activity 4.1.2 has been completed), building on existing water and climate-related evidence, and should allow Government of Kiribati and local communities to come to an agreement on the water and sanitation approach.

This will involve workshops and engagement activities, with adequate monitoring and evaluation of the processes incorporated as per best participatory practice evaluation, to enable social learning and refinement of the decision-making methodology.

This activity needs to be closely coordinated with Component 5, and also to build on evidence in Component 1 and 3.

### This activity includes:

- Training Government of Kiribati officials in the application of the framework
- Ensuring all relevant reports and materials are in an appropriate format
- Workshop and engagement activities in three islands
- Participatory monitoring and evaluation

## 4.1.4. Establishing a Government of Kiribati monitoring framework of water needs across the outer islands

There is a need to collate and make better use of available data from different sources, on issues like water quality, health outcomes, and water availability, as well as access to sanitation and water, etc. We propose to bring this data together into a decision support tool to provide rapid and interdisciplinary assessment of water and sanitation deficiencies in different locations. This will provide a preliminary evaluation of locations that require further attention. The preliminary evaluation ought to lead to additional data collection (as per Component 1 and Activity 2.1) that

helps provide more detailed guidance on what type of options that could be used to improve the situation.

In other words, the tool will help to prioritise government efforts, and to increase the understanding of Government of Kiribati staff of the differences and similarities between different islands, in terms of their water and sanitation situations.

The activity will utilise an interdisciplinary methodology for this that has been tried and tested in locations like Vietnam and the Philippines and will be embedded into a simple to use decision support tool. The activity will help set up the tool and provide instruction, training and ongoing mentoring for updating, maintaining and using the tool.

Ideally, this should be based on assessment of needs, which will help to optimise ongoing investments. The outputs will also benefit Component 1 and 2. This activity will be undertaken in tandem with Activity 2.1 assessing the current water harvesting and supply systems.

The prioritisation approach needs to be based on a situational analysis of the islands and villages, as well as ongoing evaluation of needs over time. This can be done using rapid assessment approaches such as the Water Needs Index, which require only ongoing water quality monitoring data, health data from island medical clinics, and any available householder survey data. In other words, it provides synthesis of available multi-sectoral data.

Having the Water Needs Index (an approach that has been used in Vietnam, Indonesia and the Philippines) available to all relevant Government of Kiribati staff in an Excel spreadsheet will support data and information sharing across different agencies and sectors. It has also been found that in locations where water managers have geographical information bias, it will help provide a much greater understanding amongst a wider range of stakeholders of water issues and their consequences in more remote parts of Kiribati.

During scoping studies, a baseline evaluation of the relative water needs across the Outer Islands will be undertaken using the WNI methodology (Alexander et al., 2010; Alexander et al., 2011; Moglia et al., 2012). This will involve a workshop meeting where key dimensions will be established, as well as the use of existing data to calculate the current high-level water needs of the different islands. It will also involve identifying the appropriate data sets to support the application, as well as gap analysis to understand what additional data ought to be collected.

Government of Kiribati will subsequently be trained in the application of the Water Needs Index, so that progress in water needs outcomes can be monitored throughout the project and beyond.

## This activity involves:

- Desktop based reviewing and gathering the required data for a draft Water Needs Index assessment at an island (or if feasible, village) scale
- Workshop in Tarawa to showcase the application and any relevant insights.
- Engaging with stakeholders in Government of Kiribati to address any data gaps, and discuss the ongoing support of the tool and datasets
- If feasible, regular updates of the Water Needs Index to highlight progress against the needs dimensions.

# Output 4.2. Drought Response Plans developed and implemented Activity 4.2. Developing Outer Island Drought Response Plans

A key climatic disaster risk for Kiribati is drought. Droughts, usually associated with La Niña events, are occasionally severe in Kiribati. The *Climate Change in the Pacific: Scientific Assessment and New Research* report for Kiribati, noted that only 205 mm of rainfall was received over the 18—month period from July 1988 to December 1989, and over the six months from August 1998 to February 1999 total rainfall was only 95 mm. These figures are very much lower than the mean annual rainfall of approximately 2100 mm, and the dry season average of just over 900 mm between May and October.

The report notes, the recent drought from April 2007 to early 2009 severely affected water supplies in the southern Gilbert Islands and Banaba Island. During this period ground water turned brackish and the leaves of most plants turned yellow. Copra production, the main income source for people in the outer islands, declined. During 1970/71, rainfall suppression was significant across the southern islands of the Gilbert Group. At Kenna on Abemama the drought was severe enough for hardy coconut trees to die.

Whilst Kiribati has an established drought response plan for South Tarawa<sup>49</sup>, except for the island of Abaiang<sup>50</sup>, there are currently no plans in place for the outer islands. Drought response plans enable communities to understand and prepare for drought periods and have been identified as the number one priority during stakeholder consultations for this project.

The South Tarawa DRP uses a warning and alert approach, tracking previous/current rainfall, predicting future 3 - 6-month rainfall and assessing rainwater and groundwater resources status, to arrive at drought risk for different water resources (UNICEF 2014). The Drought Management and Response Plan for Abaiang outlines an approach to building island capacity to manage drought by improving communication and guiding the actions that can be taken before the worst effects of drought occur.

Utilising the approaches undertaken in developing the South Tarawa and Abaiang plans, the project will focus on developing outer island drought response plans for the three target islands. The approach will focus upon two core areas: (i) the development and implementation of the drought response plans (DRP) for each island, and; (ii) strengthening the capacity of the Government of Kiribati for informing drought response plan implementation.

The drought response plans will articulate to specific communities how to prepare and implement mitigation actions such as reducing water demand and monitoring water resources and water use in drought situations. Furthermore, the plans will identify the indicators for drought at different levels, including the incorporation of traditional knowledge into these indicators.

The response plans and subsequent data collected will strengthen the coordination mechanisms between the National Drought Committee and the Island Councils, thus enabling the enactment of actions in the lead-up to drought situations based on island-specific circumstances, rather than relying upon old information and the drought response plan for South Tarawa.

The plans will be developed in full collaboration and consultation with the relevant Government ministries, Island Disaster Committees, Island Councils, and other relevant stakeholders at the

.

<sup>&</sup>lt;sup>49</sup> South Tarawa Drought Response Plan (DRP)

<sup>&</sup>lt;sup>50</sup> Drought Management and Response Plan for Abaiang Island Community

village, island and national levels. The initial approach undertaken in developing the plans will involve:

- a. Review of Plans: A review of the South Tarawa and Abaiang drought response plans will be undertaken to incorporate both the development and implementation of these plans. The review will focus upon the effectiveness of the plans, how they were developed and implemented, and assessment of the lessons learnt from the process which can be used to assist in the development of the island DRPs.
- b. Stakeholder Consultations: A series of stakeholder consultations with national and Island stakeholders will be undertaken to; ascertain each island's needs or requirements, understand the situation on each island and at village level including the water capacity on the island, identify drought vulnerable villages and, obtain other relevant information to link into the development of the plans.

The consultations will be undertaken as per the guidelines developed in the island Community Engagement Plans and the project's Gender Action Plan, to ensure all sectors of the community are consulted and involved in the process e.g. men, women, youth and vulnerable groups. This will also ensure the plans are developed in-line with the island's decision-making processes and is culturally appropriate.

- c. Development of the DRPs: The DRPs will be developed, building on the approaches undertaken in developing the South Tarawa and Abaiang plans, the results of the review of these plans, inputs from the stakeholder consultations, and new information and data received from Government ministries (i.e. Kiribati Meteorological Services) or from external sources on new approaches and data. The Plans will undergo a series of iterations, all of which will be presented back to the stakeholders for further review and inputs.
- d. Development of a model for drought outlooks and warnings: Developing a model for drought responses focusing specifically on the outer islands, will lead to a major improvement of the Kiribati drought response system. Presently, KMS utilises the model generated for Betio in South Tarawa (White et al. 1999) for developing drought outlooks for outer islands e.g. Beru and Abaiang. Application of such methods or models for other islands has not been conducted. This project will develop a specific model for the outer islands, incorporating both historic and new salinity and rainfall data (refer Component 1).
- e. Validation and approval of the DRPs: The National Drought Committee is the overarching body with responsibility for reviewing all information pertaining to the island drought reports and monitoring data and declaring an emergency drought situation if required. The Committee coordinates any national-level response through the Office of Te-Beretitenti (OB) and the Ministry of Public Works and Utilities (MPWU).

As the plans are developed, the National Drought Committee will be provided with progress reports as appropriate. This will culminate in the final Drought Response Plans for each island being tabled to the Committee for approval.

f. **Translation of DPRs into appropriate formats**: Whilst the Plans may be appropriate for Government level, they will need to be translated into formats which are appropriate for the island Disaster Committees, Island Councils and villagers. Stakeholders on the

islands will be involved in the development of the plans for implementation in their communities, ensuring ownership of the process and implementation.

g. **Implementation of and training on the DRPs**: The implementation of the DRPs will involve a series of training and mentoring sessions for Government and communities and practical on-ground exercises to ensure the Government ministries and Island communities are fully engaged and aware of the process and their responsibilities.

# Output 4.3. Water Safety Plans developed and implemented Activity 4.3. Developing Outer Island Water Safety Plans

Poor water and sanitation services impose both direct and indirect costs that are experienced through multiple pathways. Inadequate water supply, sanitation, and conditions impose a burden on Kiribati's economy through several pathways that include (i) pathogens and microorganisms in human and animal wastes, (ii) poor aesthetics and foul smell associated with human and animal wastes, ; and (iii) nutrient pollution from the breakdown of human and animal wastes, and (iv) bioaccumulation in fish and shellfish. Pathogens and microorganisms contribute to contamination of water supply, coastal waters, and marine resources, such as shellfish and fish, and illnesses and diseases. Foul smells associated with human and animal wastes lessen the aesthetic value of the surrounding environment. Nutrient pollution also adversely impacts on marine ecosystems and species, e.g., through algal blooms and eutrophication that result in the decline in fisheries productivity<sup>51</sup>.

The link between inadequate water supply, sanitation and hygiene and disease incidence, is well-established. Kiribati has a very high incidence of water, sanitation, and hygiene related diseases; and it has among the highest rates of infant mortality in the Pacific region. Diarrheal disease, which is often linked to inadequate water supply, sanitation, and hygiene, is one of the three leading causes of under-5 mortality in Kiribati<sup>52</sup>.

A study on South Tarawa<sup>53</sup> reported in the period 2010 – 2012, approximately 35,500 cases per year were reported by the clinics and hospitals, such as diarrhea, dysentery, conjunctivitis, tinea, and ringworm. An average of three outbreaks of diarrheal disease are reported every year. Pathogenic microorganisms are transmitted through the consumption of contaminated freshwater, which results in water-borne diseases. Bathing in coastal waters contaminated with fecal waste from humans and animals can also contribute to other skin, ear and eye infections, such as conjunctivitis.

Only the current fresh groundwater sources in South Tarawa have specific regulations aimed at protecting them from contamination. Despite these regulations, the groundwater reserves on South Tarawa are still impacted by inappropriate land uses such as gravel mining and squatter settlements. There are no equivalent regulations for protecting water sources in rural areas or outer islands. Ways of educating and involving the community and school children in the protection of water sources need to be developed<sup>54</sup>.

78

<sup>&</sup>lt;sup>51</sup> ADB 2014 'Economic costs of inadequate water and sanitation: South Tarawa, Kiribati', Asian Development Bank, Manila

<sup>&</sup>lt;sup>52</sup> ADB 2014, 'Economic costs of inadequate water and sanitation: South Tarawa, Kiribati', Asian Development Bank, Manila; UNDP 2014, 'Harvesting rainwater to improve access to safe drinking water and adapt to climate change: Spotlight on Kiribati', UNICEF

<sup>53</sup> Ihid

<sup>&</sup>lt;sup>54</sup> National Water Policy Implementation Plan 2008

Unsafe water is the main cause of water-borne diseases in Kiribati and many of the islands do not have water safety plans in place and training/information on water safety is ad hoc. This activity aims to work with the island communities to develop village-level water safety plans which can be implemented at the village level, and train villagers in water safety to reduce contamination of the water supplies.

The plans will be developed and implemented through the Ministry of Health and in full collaboration and consultation with the relevant Government ministries, Island Disaster Committees, Island Councils, UNICEF WASH and other relevant stakeholders at the village and island level. The initial approach undertaken in developing the plans will involve:

a. Assessment of current measures and compliance: A review and assessment will be undertaken on the islands to ascertain what is already in place at the village-level to maintain water safety. A series of stakeholder consultations with Island/village stakeholders will be undertaken to; ascertain each island and villages needs or requirements, understand the situation at the village level and their understanding of what activities and processes can cause contamination of their freshwater sources and, obtain other relevant information to link into the development of the plans.

The assessment will also identify any compliance issues which will need to be considered in the planning and training components e.g. licensing, environmental and social assessments.

b. Development of the WSPs: The WSPs will be developed, building on the approaches undertaken in previous activities on water safety e.g. UNICEF WASH programme and identified in the assessment. The linkages to the WASH programme will enable consistent messaging and approaches to be undertaken, and work towards the longer-term sustainability of the programme.

The Plans will consider compliance issues including license conditions (i.e. protection of water resources) and undertaking of the environmental and social assessments (ESA).

Furthermore, the safety plans will be closely synergized with the monitoring of water quality (see Activity 1.4).

The water safety plans will require the approval of the Island Councils and other culturally appropriate decision-making forums as identified in the Gender Action Plan and Community Engagement Plan.

- c. Stakeholder Consultations: The Plans will undergo a series of iterations, all of which will be presented back to the stakeholders for further review and inputs. The consultations will be undertaken as per the guidelines developed in the island Community Engagement Plans and the project's Gender Action Plan, to ensure all sectors of the community are consulted and involved in the process e.g. men, women, youth and vulnerable groups. This will also ensure the plans are developed in-line with the island's decision-making processes and is culturally appropriate.
- d. Initial interventions on water safety: This activity is covered under Activity 2.2 and involves early interventions undertaken by the project to ensure current water sources are protected from contamination. The project will provide materials, equipment and training

to villages to ensure all wells are covered and provided with pumps (i.e. Tamana or Abaiang pumps), and an appropriate buffer zone is put in place to protect the water source. These early interventions will assist in providing villagers with immediate protection of their water supply, with the covering of wells, installation of pumps and buffer zones being used in the training of the villagers on water safety.

- a. **Training villagers on water safety:** Using the results and findings from Component 1 this activity will involve culturally appropriate training / information sessions to villagers in water safety and link with current programmes implemented in the outer islands (i.e. WASH).
- a. Translation of WSPs into appropriate formats: Key to changing the behaviours on water safety, will be the need to have information materials translated into formats appropriate for the different islands. Stakeholders on the islands will be involved in the development of the plans for implementation in their communities, ensuring ownership of the process and implementation.

# Output 4.4. Asset Management Plans developed and implemented Activity 4.4. Developing Outer Island Asset Management Plans

Within the outer islands, maintenance of infrastructure is the responsibility of the community and/or village, leading to a strong sense of ownership of the facilities by the community. Asset management plans are critical tools in recording and maintaining the water and sanitation infrastructure on the outer islands, providing guides to the communities and villages on how to maintain their water and sanitation infrastructure. During stakeholder meetings it was agreed the asset management plans should include all water on the island i.e. groundwater and rainwater and include all infrastructure e.g. water and sanitation infrastructure. Once the infrastructure is completed, it will be registered onto the asset register and included in the management plan (refer below).

The activity will, therefore, take a two-pronged approach to ensure plans are in place for all facilities: (i) review current asset management plans to ascertain compatibility with the new interventions installed under this project, and update where appropriate as the new infrastructure is implemented and; (ii) develop new asset management plans for those communities / villages whereby current plans are not suitable.

Linking closely with the water safety plans, the approach to developing the asset management plans will include:

- a. Review of current plans: A review and assessment will be undertaken as to what islands have developed and implemented asset management plans to ensure the regular servicing / maintaining of their water and sanitation infrastructure, and the infrastructure any current plans may pertain to. The review will, therefore, include both desktop review of previous and current projects and stakeholder consultations with Island / village stakeholders to ascertain: what is in place for each island; what the island and village needs or requirements will be; commencing the discussions on responsibility for the maintenance and servicing of the infrastructure and; other information as needed.
- b. **Develop an asset register**: The asset register will be developed and retained by the Ministry of Infrastructure and Sustainable Energy to provide up-to-date information on

what water and sanitation infrastructure are situated on each island. The register will include what infrastructure is there, the state it is in and the last maintenance date and what this included. The asset register will require a review of current information on infrastructure and island surveys to verify the information and include additional infrastructure and information. A requirement of constructing and/or installing any new infrastructure on the islands would be for it to be registered with MISE on the asset register.

- c. **Develop the asset management plans**: Following the review for each island, the project will
  - (i) Develop asset management plans for those islands which do not have a plan. This will involve utilising the findings of the review to commence the planning on current infrastructure. This will be extended upon the installation of any new infrastructure under this project with the intention to be for the Ministry of Infrastructure and Sustainable Energy to continuously update the plans upon the installation of any new infrastructure in the future post-project.
  - (ii) Value add to current asset management plans through the updating of the plans to include instructions on the maintenance and servicing of any infrastructure within villages not captured under any current project-related asset management plans, and; the inclusion of maintenance information on new infrastructure into the plan which is constructed under this project.
- d. **Training on asset maintenance:** Once the infrastructure has been completed training will take place to build the capacity of the island water technicians and other interested community members in maintaining and servicing the infrastructure. The island water technicians and Island Council will also be trained in understanding the asset management plan and their responsibilities in implementing the plan.
- e. **Operational support**: During the stakeholder consultations, villagers highlighted the difficulty in maintaining infrastructure due to the lack of equipment or tools available. This situation will be exacerbated as the amount of infrastructure increases and the technologies change. In synergizing with the implementation of the Plans and maintenance of the infrastructure, appropriate tools and equipment will be provided, and the water technicians and villagers trained in their use and maintenance.
- f. Translation of Asset Management Plans into appropriate formats: Key to the successful implementation and long-term maintenance of the water and sanitation infrastructure will be the need to have the Plans translated into formats appropriate for the different islands. Stakeholders on the islands will be involved in the development of the plans for implementation in their communities, ensuring ownership of the process and implementation.

## Component 5: Facilitating the sustainability of project outcomes into the outer islands and at the national level

# Outcome 3: Practices of the Government of Kiribati and outer island communities are consistent with the protection and sustainable and equitable use of water

Component 5 comprises core cross-cutting activities designed to ensure: (i) integration of gender and social inclusion into all activities and actions of the Project; (ii) coordination across activities and general interactions of the project team with the stakeholders (i.e., outer island councils and villages, and national Government Ministries; (ii) the building of the knowledge platform and products for learning and uptake of information at the outer island and national levels and; (iv) developing a centralised project data management system.

## Output 5.1. Gender and social inclusion embedded across activities and within outer island consultations and trainings

## Activity 5.1. Embedding gender and social inclusion across all project activities

Gender plays a significant role in the interaction with water and the impact of waterborne disease. For example, the role of women in water and sanitation includes: water collection from wells and communal rainwater harvesting systems, responsibility for household hygiene and sanitation, decision making on use of household resources and care for household members whose illnesses are a result of waterborne diseases such as diarrhea. In addition, women mobilize communities and disseminate information on the impacts of poor water and sanitation attitudes and practices, management and monitoring of water collection, distribution and use and the impact of ensuring that the household has safe water affects women's time and options for income generating and other activities. Men contribute through the sharing of tasks associated with the fetching of water from wells, looking for water during drought periods, and searching for new water sources when wells are dry or when saltwater has intruded into the well. Children and young men and women all help in fetching water during dry seasons when people have to walk far to find the water for household needs.

A Gender Strategy and Action Plan has been developed under the planning phase (Annex A) building on existing gender policies and actions plans of other climate funds, and integrating the key principles in the AF ESP including those reflecting access and equity, marginalized and vulnerable groups, and human rights, including gender equality and women's empowerment. The Gender Strategy and Action Plan is part of the Social Safeguards for the project that ensures long-term sustainability and accountability and ensures long-term resilience for the people.

The Gender Strategy and Action Plan (GS&AP) incorporates lessons learned from both site visits and previous projects including: (1) the need for: clear community engagement strategies that include specific gender inclusion considerations; and (2) continuous monitoring at the community level to ensure gender considerations are embedded in decision-making and practices.

During the scoping phase, the GS&AP will be reviewed and updated depending on the outcomes from the various activities. The scoping phase will also provide the opportunity for the Project Management Unit (PMU) to ensure gender considerations are fully embedded and incorporated

across all project activities as appropriate and as outlined in the Plan. To assist in the ongoing implementation of the Plan and gender-related considerations, a Gender Officer will be employed. Additional external expertise may be contracted through a Gender Advisor, to advise, provide training and / or support the Gender Officer and Project team throughout the life of the project to implement specific activities.

To further support the implementation of the Plan, the capacity of the PMU, Executing Agency, implementing partners and interested stakeholders will be further strengthened through regular training and mentoring on mainstreaming gender in climate change and adaptation will be undertaken.

## Output 5.2. Knowledge products developed

## Activity 5.2. Community engagement, Knowledge Management and Outreach

To sustain water resources and the benefits to people in outer islands, knowledge obtained from water monitoring, analysis and evaluation activities must be shared with the consumers and users of water resources and infrastructure. That knowledge however must be interpreted and packaged in such a way that people understand it and take heed of the information, advice or guidance it provides, for example if safe drinking water levels are low, or if water quality is found to be too risky. How knowledge is packaged and communicated to ensure people use it will differ between levels i.e sector, island council, villages and even between villages, so a blanket approach cannot be assumed.

As highlighted in the Gender Strategy and Action Plan (Annex A), each outer island has its own governance and decision-making system, and a one-size fits all for engaging with the outer island communities will not be appropriate. It is therefore critical for Project success that the decision-making and engagement system(s) already in place are recognised, understood and adhered to. Furthermore, the Project will need to work through the various Government Ministries e.g. Ministry of Internal Affairs, when engaging in the outer islands. To ensure an understanding of the system(s) and to build a cohesive and coordinated approach to engaging with outer island communities, Community Engagement Plans will be developed for each island to guide the project's implementation.

To assist the project further in its activities within the outer islands, it is envisaged the Project will work with already established outer island networks. These networks will be conduits for information, outreach, training and messaging for the project. The networks will also provide a mechanism for the Outer Islands to feedback and provide input into the project activities directly affecting them.

Activity 5.2 establishes the knowledge management platform for the Project, and will lead the KM, engagement and outreach activities designed to promote behaviour change, decision-making and learning amongst the Project beneficiaries. This activity will coordinate across all components and activities to build and communicate the Project's results and information outputs into appropriate formats for the audiences identified in the knowledge management, communication and outreach strategy. This involves:

i. The development of strategies and objectives designed to maximise the dissemination and adoption of applied knowledge produced by the Project;

- ii. The creation of content (key messaging and storytelling) that engages stakeholders and inspires them to utilise the knowledge and practice into their decision-making;
- iii. The production of practical information products for the Project beneficiaries and broader advisory communications for external stakeholders;
- iv. The utilisation of experiential activities and participatory forums, including outer island sites, which demonstrate the Project's knowledge and models in action;
- v. In conjunction with the project personnel, the building of relationships with key networks and programs which are trusted by stakeholders as credible sources of knowledge and insight; and
- vi. The establishment of mechanisms and channels for high-impact delivery and sustain knowledge into practices beyond the life of the project.

A Knowledge Management & Outreach Manager will be employed to lead the knowledge management, communication and outreach activities with additional expertise to be contracted as needed to provide strategic advice and guidance, and training as required.

## Output 5.3. Centralised and coordinated data management

## Activity 5.3. Establishing effective data management mechanisms

Given the large volumes of current data collated and analysed, and new data to be produced, there is a need for a coordinated data management framework and system for the Project which will enable all project-related data to be stored in a centralised repository and be available to all stakeholders and other interested parties as appropriate.

This activity will include the development of a data management plan for the Project which will outline the data management framework including storage of data, responsibilities of the project personnel and Ministries involved in the implementation of project activities, and the general rules of engagement. Funding agreements between the Implementing Agency, Executing Agency, implementing partners and contractors will include data management and sharing clauses.

Furthermore, the project will explore the option to develop a centralized database system required for the storage and ease of access to information that will inform national government and island council level support to communities in outer islands.

Under this activity the project will:

- Determine Kiribati's system requirements for storing, accessing and updating water resource data from the outer islands at sector level.
- Assess current systems (databases / portals) against requirements.
- Develop a plan to bridge the gaps identified above.
- Integrate data systems
- Develop plan to sustain the operation and maintenance of the system post project.
- Implement the new system and refine with lessons learned.

## B. Economic, social and environmental benefits

Describe how the project / programme provides economic, social and environmental benefits, with particular reference to the most vulnerable communities, and vulnerable groups within communities, including gender considerations. Describe how the project / programme will avoid or mitigate negative impacts, in compliance with the Environmental and Social Policy of the Adaptation Fund.

Apart from the evident gains of leading a healthy life, proper access to clean water and basic sanitation has profound social and economic impacts<sup>55</sup>. Additionally, it brings about positive externalities by protecting environmental resources and enabling sustained economic growth. Many of the impacts are captured in the sustainable development agenda, such as poverty reduction, ending malnutrition, ensuring healthy lives, achieving gender equality and productive work<sup>56</sup>.

### **Economic Benefits**

Water and economy are inextricably linked with inadequate water and sanitation services to the poor increasing their living costs, lowering their income earning potential, damaging their well-being, and making life riskier<sup>57</sup>. A country's overall development strategy and macroeconomic policies – including fiscal, monetary and trade policies – directly and indirectly affect demand and investment in water-related activities. Improved access to water services and improved management of water resources contribute substantially to economic growth through increasing business productivity and development<sup>58</sup>.

Kiribati continues to experience high economic burden due to poor water and sanitation conditions. Conservatively, it is estimated the government, individual households and economy as a whole, share the burden of annual economic costs between A\$3.7 million – A\$7.3 million, or 2 - 4 percent of national GDP<sup>59</sup>. This translated to an annual economic cost of A\$550 - \$1,083 per household, or an equivalent of A\$71 – A\$140 per resident of South Tarawa<sup>60</sup>.

Improved access to safe water can lead to increases in national income and GDP. A 0.3 percent increase in investment in household access to safe water is associated with a 1 percent increase in GDP<sup>61</sup> as increased access to safe water will increase the income-earning potential due to improved health and reduced time spent collecting water<sup>62</sup>.

The lack of convenient and affordable access to water reduces a poor household's consumption of other commodities and services, leaves it consuming less than the optimum amount of water for good hygiene, and impacts health and labor productivity of the household members. It may

<sup>&</sup>lt;sup>55</sup> ESCAP 2018

<sup>&</sup>lt;sup>56</sup> Ibid

<sup>&</sup>lt;sup>57</sup> Bosch et al, 2013, 'Water and Sanitation' (Chapter 23) in Jeni Klugman (ed), *A sourcebook for Poverty Reduction Strategies (Vol. 2): Macroeconomic and sectoral approaches*, The World Bank Group

<sup>&</sup>lt;sup>58</sup> ADB 2014, 'Economic costs of inadequate water and sanitation: South Tarawa, Kiribati', Asian Development Bank, Manila

<sup>&</sup>lt;sup>59</sup> ADB 2014, 'Economic costs of inadequate water and sanitation: South Tarawa, Kiribati', Asian Development Bank, Manila; UNDP 2014, 'Harvesting rainwater to improve access to safe drinking water and adapt to climate change: Spotlight on Kiribati', UNICEF

<sup>&</sup>lt;sup>60</sup> ADB 2014, *'Economic costs of inadequate water and sanitation: South Tarawa, Kiribati'*, Asian Development Bank, Manila

<sup>&</sup>lt;sup>61</sup> Ibid

<sup>&</sup>lt;sup>62</sup> Bosch et al, 2013, 'Water and Sanitation' (Chapter 23) in Jeni Klugman (ed), *A sourcebook for Poverty Reduction Strategies (Vol. 2): Macroeconomic and sectoral approaches*, The World Bank Group

also reduce income-generating opportunities of the household, thereby further reducing income and consumption<sup>63</sup>.

Through the evidence base and decision-making frameworks in Components 1 and 4, culminating in the implementation of water harvesting and supply interventions (Component 2), this project will be assisting the Government of Kiribati to provide improved access to safe drinking water to the outer islands populations, indirectly leading to improvement in the economic burden caused by water-related health problems and the GDP of Kiribati.

#### **Social Benefits**

The social benefits of equitable access to clean water and sanitation include improved health conditions, improved gender equality and enhancing women's empowerment, and basic human dignity. The Project will be contributing towards these social benefits through the gender and social inclusion actions and the implementation of water resource infrastructure for the long-term future of the outer islands.

Access to safe water sources and improved sanitation leads to improvements in the health of women, men and children with a reduction in water-related diseases. Water-related diseases and those derived from poor sanitation are among the main causes of mortality in children under 5 years of age<sup>64</sup>. Early childhood development in particular is impacted by the lack of safe water and basic sanitation with stunting, a condition characterized by low height for age among children under 5 years of age, partly caused by loss of nutrition during bouts of disease, particularly diarrhoea<sup>65</sup>.

A 2013 household survey in South Tarawa<sup>66</sup> showed the health effects of poor water and sanitation (i.e. dia dys) within households were borne by females. The study found (i) females had a higher likelihood of suffering from dia dys than males, and (ii) younger persons were more likely to suffer from dia dys, with boys showing significantly lower chances of suffering dia dys than girls.

Access to clean water is also critical for achieving gender equality and enhancing women's empowerment. Women often bear the brunt of a household's domestic work as they are responsible for supplying water for childcare, house maintenance, and food preparation. In PICTs, water collection is primarily considered the responsibility of women and girls<sup>67</sup>. Collecting and carrying water while pregnant may cause difficulties in pregnancy or reproductive health consequences, including uterine prolapse<sup>68</sup>.

When water is not available in the premises, collecting it is often an arduous task. Worldwide, it is estimated that those without access to clean water spend over 30 minutes per round trip to collect it. More than time-consuming and dangerous, this activity restricts women from engaging in income-generating work or educational activities<sup>69</sup>.

<sup>&</sup>lt;sup>63</sup> Ibid

<sup>&</sup>lt;sup>64</sup> ESCAP 2018

<sup>&</sup>lt;sup>65</sup> ESCAP 2018

<sup>66</sup> ADB 2014, 'Economic costs of inadequate water and sanitation: South Tarawa, Kiribati', Asian Development Bank,

<sup>&</sup>lt;sup>67</sup> Anderson et al 2019, 'Water, Sanitation and Hygiene in the Pacific and the need to meet SDG6', Discussion Paper; **ESCAP 2018** 

<sup>68</sup> Anderson et al 2019, 'Water, Sanitation and Hygiene in the Pacific and the need to meet SDG6', Discussion Paper; 69 Anderson et al 2019, 'Water, Sanitation and Hygiene in the Pacific and the need to meet SDG6', Discussion Paper; ESCAP 2018; Bosch et al. 2013

Increases in educational attendance is also a social benefit brought about by access to safe water and sanitation. Inappropriate school sanitation or total lack of toilets or latrines, lack of water, and lack of privacy can lead to declines in the number of girls attending school with improvements in these areas encouraging attendance<sup>70</sup>.

## **Environmental Benefits**

Threats to water sustainability arise in both quality and quantity dimensions, driven by pollution and competing demands from many sectors<sup>71</sup>. Improving water safety and sanitation on the outer islands will assist in increasing access to safe drinking water and lead to improvements in the water quality, both groundwater and marine sources.

Within Kiribati the main sources of fresh water, rainwater and shallow unconfined groundwater are very vulnerable to contamination from poor sanitation systems and facilities. Improved access to, and education on, safe and clean water and improved sanitation facilities will assist in reducing contamination and improving water quality.

Open defecation is practiced in the outer islands of Kiribati (field observations), with human waste containing nutrients such as nitrogen and phosphorus<sup>72</sup> entering the marine system, leading to eutrophication. Eutrophication and grazing can profoundly alter the biotic community structure of marine ecosystems<sup>73</sup>. The need to reduce anthropogenic nutrient inputs to aquatic ecosystems in order to protect drinking-water supplies and to reduce eutrophication, including the proliferation of harmful algal blooms (1) and "dead zones" in coastal marine ecosystems (2) has been widely recognized<sup>74</sup>.

Exploring potential long-term and culturally appropriate sanitation solutions (Component 3) will contribute towards the efforts to reduce the environmental impacts from pollution.

## Project Compliance with the Environment and Social Policy of the Adaptation Fund

Benefits stemming from the project will be strengthened by the inclusion of lessons learned from previous projects in the outer islands. Several key lessons were learned during the planning consultations with stakeholders and community representatives on the outer islands. There were a number of cross cutting concerns raised over potential social impacts/risks mostly stemming from past experience of poor consultation and engagement; poor planning resulting in delayed implementation; lack of understanding of the uniqueness of each islands water resource challenges; unreasonable demands on community members; and, lack of capacity building within communities.

To ensure that this project meets community expectations of inclusive implementation, all project activities under Components 1, 2, 3, 4 and 5 will be developed jointly with communities and their representatives to create a shared understanding on the communities needs with respect to equitable access of water resources now and in the future under the threat of climate change, including assessing the concerns and needs of the most vulnerable groups. Frequently, children, women and elderly are the most vulnerable groups in communities. Since women play a key role

<sup>71</sup> Bosch et al. 2013

<sup>&</sup>lt;sup>70</sup> Bosch et al. 2013

<sup>&</sup>lt;sup>72</sup> Amin et al 2017

<sup>&</sup>lt;sup>73</sup> Smith et al 2006

<sup>&</sup>lt;sup>74</sup> Conley et al 2009

in the health of the family, the project is very interested in incorporating women in most activities and community management structures.

Environmental and Social Safeguard screening was undertaken against the AF ESS Policy Principles by an experienced safeguard specialist during the preparation of this project proposal. Section K below outlines the findings of this assessment.

To mitigate negative impacts, the following measures have been or will be implemented through the project lifetime:

- i. Project planning: This document has been developed to take into account the environmental and social safeguard assessment findings. The design of the project plan, the structure of the proposed activities and the level of detail paid to project outcomes all reflect a high level of influence from the safeguard assessment findings. Community consultations, outer island site visits and the AF ESS policy guidance document have led to the development of a safeguards inclusive project plan.
- ii. ESMP: As per the AF ESS Policy Guidelines, the risks and/or impacts that have been identified and determined as unavoidable have been captured in an Environmental and Social Management Plan which is submitted as part of this proposal and summarised in Section K of this proposal. The ESMP describes the risk mitigation measures that will be taken to ensure consistency with the AF ESP Principles and the laws and regulations of the Republic of Kiribati. The ESMP consists of the specific management measures and related activities that were identified during the ESS assessment and provides detailed instructions to the EE, EE PMU and any contractors on how to implement the mitigation and monitoring plans. The ESMP is applicable to the design, construction and operational phase of the project and should be implemented in parallel to the projects Gender Action Plan.
- iii. Capacity Building and Training: To ensure that the project ESMP can be fully integrated and implemented, the EE PMU will be staffed with officers specifically tasked to oversee its implementation. Training will be given to these officers and to the Project Manager on the safeguard requirements of the Adaptation Fund and on the requirements of the ESMP, including monitoring and reporting. To further ensure compliance with the ESMP on the outer island project sites, each island will have a number of community members trained on ESMP monitoring of construction works and empowered to report on the findings through established channels.
- iv. GRM: A Grievance Redress Mechanism has been designed and included in the ESMP. The GRM allows for traditional level and project level grievances to be lodged and provides structured guidance for managing resolutions. The field teams will interact regularly with the relevant people and organisations to achieve more efficiency and resolve any possible conflict.

## C. Cost Effectiveness

Describe or provide an analysis of the cost-effectiveness of the proposed project / programme.

There has been limited focus on determining the cost-effectiveness of climate change adaptation interventions within the Pacific. The long-term sustainability of the project outcomes and impacts expected as a result of the on-ground interventions delivered by the project will need to be

supported by ongoing financial investment by key stakeholders within the Government of Kiribati and the international donor community more generally. Consequently, Activity 2.3 will focus on the determining the sustainability of water and sanitation programmes in climate change adaptation.

The Project will undertake a formal, systematic socio-economic benefit analysis, focusing at multiple levels, from national economy (GDP) scale to householder level within the island villages who are the primary beneficiaries of the project. The outputs of this analysis will provide estimates of 'return on investment' using a combination of standardised quantitative econometrics and related qualitative metrics comparing the current state, with no intervention (counter-factual) to one or more future states, following project interventions. It is expected the outputs will provide the economic rationale for future/ongoing investment in support of on-ground interventions to enhance long-term resilience of the outer islands of Kiribati in relation to climate change impacts on water security and sanitation. In summary this activity will include:

- Implementation of the Pacific Cost-Benefit Analysis Framework for Climate Information Services for Pacific Island Countries, as developed for GCF Vanuatu Project, including economy to household scale analysis of the impacts of project interventions
- Analysis of project adaptation scenarios compared with counterfactual scenarios without intervention, using General Equilibrium Analysis approach modified to suit Kiribati outer islands
- Data inputs from other activities in Component 1, 2, 4 to address triple bottom line (economic, social and environmental) outcomes as appropriate

Complementing the socio-economic benefit (SEB) analysis, the project will also collect and analysis additional information as needed through a series of focus studies, monitoring programme and data collection. The results of the SEB analysis, focus studies and the broader monitoring programme implemented by the project will be shared with stakeholders and made publicly available through communication channels the project will establish.

## D. Consistency with national strategies

Describe how the project / programme is consistent with national or sub-national sustainable development strategies, including, where appropriate, national or sub-national development plans, poverty reduction strategies, national communications, or national adaptation programs of action, or other relevant instruments, where they exist.

Kiribati is a signatory to the Pacific framework for action on drinking water quality and health, with water, sanitation and hygiene a critical priority for action within the country. Furthermore, the Government of Kiribati has a well-established framework of sector policies, Ministerial strategic plans and operational plans at the national and island levels – all of which directly contribute towards the Kiribati Development Plan (KDP) and ultimately the Kiribati Vision 20 (KV20) (Figure 15).

Kiribati's national policies related to three core sectors within this framework, are relevant to this Project – climate change, water and sanitation policies. This Project will contribute directly towards the achievement of goals within these sector policies and operational plans through these sectoral linkages. For example, at the highest level, the project will assist the Government of Kiribati to respond to the Kiribati Vision 20 (KV20) which stipulates all Kiribati households have access to potable water and suitable sanitation facilities by 2036. Through working in three islands under this funding, this Project will provide villages in three islands with equitable access

to safe and sustainable water and developed approaches for suitable sanitation facilities by the whole-of-project end date.



Figure 15. Illustration showing the integration of the drought response plans, water safety plans and asset management plans into the context of Kiribati policies and links to national frameworks and processes

Furthermore, the KDP identifies goals relating to reducing; (1) vulnerabilities to the impacts of climate change, (2) disaster risk and (3) incidence of communicable diseases through access to safe water and basic sanitation. The project is building the resilience of communities in the outer islands to climate change through the development of water and sanitation solutions which are island and culturally specific and appropriate. Through the project capacity will be established for island communities to contribute towards the ownership, construction and maintenance of the facilities, thereby directly linking to the KDP goals of engagement, ownership and involvement of communities in the implementation of water and sanitation projects. Access to and the use of, safe water and basic sanitation will be improved for those target communities through the interventions, capacity building and training, and information.

The Project will also ensure it is contributing towards the goals of the Kiribati Climate Change Policy and the Joint Implementation Plan for Climate Change and Disaster Risk through the delivery of scientific evidence on water resource availability, future climate projections, and coastal inundation projections. The evidence base created by the project will inform the options for the best and most appropriate interventions in each island. The project responds directly to the five objectives outlined in the Climate Change Policy relating to water security:

 Objective 1: Strengthen national water governance so all key stakeholders are enabled to perform their allocated functions in a coordinated manner to address all water issues, including the impacts of climate change, climate variability and natural disasters;

- Objective 2: Provide efficient harvesting systems and innovative solutions to water availability issues (water availability, quality and quantity);
- Objective 3: Enhance support and enforcement of regulations for water security and safety;
- Objective 4: Strengthen community engagement in safeguarding water sources, and;
- Objective 5: Ensure access to improved sanitation facilities, including monitoring the impacts of pollution sources.

The project will develop the evidence-based options for interventions to ensure potable water is accessible to all households in the target islands and villages. Additionally, the project will assist in meeting the goal to maintain and further improving water and sanitation initiatives by building the capacity of local communities to take ownership, for all people (i.e. male and female children, youth, and adults and vulnerable people within these groups) be engaged in the decision-making processes and be trained in the construction and maintenance of culturally and scientifically appropriate interventions to ensure long-term sustainability and adaptation to climate change.

Lastly, the project will contribute towards a number of national sector policies including the National Water Resources Policy and the National Sanitation Policy. Both highlight the importance of and prioritise access to safe drinking water, and the urgent need to address these complex and critical issues through an "enlightened and coordinated approach led by the Government using a whole-of government approach and engaging the entire community particularly at the village and island level'<sup>75</sup>. By working with Government as the Executing Agency and instilling a coordinated approach utilising all relevant Government ministries and island mechanisms, the project will directly contribute towards the achievement of strategies under these policies.

Annex B identifies the links between the key Government of Kiribati policies and project components in more detail, confirming the strong alignment of the project to the Government policy framework.

### E. Technical Standards

Describe how the project / programme meets relevant national technical standards, where applicable, such as standards for environmental assessment, building codes, etc., and complies with the Environmental and Social Policy of the Adaptation Fund.

### **Compliance with National Technical Standards**

The project will ensure compliance with Kiribati's governing Acts and Policies relating to construction of infrastructure – the Building Act 2006 (directs all design proposals to be assessed by the Ministry of Infrastructure & Sustainable Energy), and the National Building Code of Kiribati (the technical standard to guide all design and construction work). Lessons learnt from previous projects has demonstrated the importance of working with the Government Ministry to ensure compliance with the National Building Code of Kiribati and the Building Act 2006.

In constructing the water and sanitation infrastructure, the project will work through the Ministry of Infrastructure and Sustainable Energy (MISE) who is responsible for the oversight and management of any water and sanitation construction in the outer islands. Furthermore, the project will operate within MISE's procurement mechanisms to ensure the materials are

<sup>&</sup>lt;sup>75</sup> National Water Resources Policy 2008

standardised, of good quality and conform to the national building standards. The standardisation of infrastructure to ease future supplies, parts and maintenance issues. Additionally, all designs for infrastructure will be submitted and approved through MISE's approval process. Under this process the Quality Control Inspection Unit and the Director of Engineering approve the design and issue building permits. The unit will also undertake the site inspections to ensure the construction is in compliance with the approved design and complying with the national building code. At the completion of the construction, the unit will issue a completion certificate.

Any requirements for environmental assessments will be identified in the Environmental and Social Management Plan for the project (refer Annex C). The ESM Plan also ensures the project complies with the Environmental and Social Policy of the Adaptation Fund. The Project Coordination Unit will be responsible for ensuring the plan is implemented and will monitor and report annually on progress any risks and mitigation activities underway to mitigate the risks raised in the Plan. Additionally, a review of the ESM Plan will occur annually to ensure compliance, identify any new or emerging safeguards and to ensure the Plan continues to comply with the Adaptation Fund's ESS Policy.

### Compliance with the Environmental and Social Policy of the Adaptation Fund.

Under Principle 1 of the Adaptation Fund's Environmental and Social (ESS) Policy requires that the project activities comply with all relevant national laws. As such as review of the applicable law and standards has been undertaken and, where applicable, they have been carried forward into the ESMP and project planning process. Table 5 below outlines the standards and laws that have been assessed, their applicability to the project and how they have been incorporated into the project to ensure compliance.

Table 5. National Standards Applicable to the Project

Standard	Applicability	Comment
Environment Act 1999 (amended 2007)	Focuses on controlling pollution and the impacts of development  Objectives:  To provide for and establish integrated systems of development control  Reduce risks to human health and prevent degradation of the environment by all practical means  To prevent, control and monitor pollution  Protect and conserve natural resources  Comply with regional and international conventions and obligations  Promote sustainable development  Control, manage and regulate hazardous substances	These are the main guiding national standards of sustainability, protection of the environment and social participation.  The project complies with these standards through their incorporation into the governing ESMP.
	<ul> <li>Protect, conserve and promote heritage.</li> </ul>	

	Environmental Impact Assessment (Part III): Determines environmental license process for proposed developments listed in the Schedule  Deals with:  Application processes and considerations Requirements for EIA reports Amendments to proposed activities Conditions for environmental licenses	The proposed project activities are not listed on the Schedule therefore an Environmental License is not needed, however, the principles of this national requirement have been applied to the projects ESMP to ensure that both national environmental standards and the AF requirements have been met.
Native Lands Ordinance 1956 (amended 2013)	Governs the ownership of native lands in Kiribati  Deals with leases of native land and surveys	This is applicable to the project as water interventions will be installed on private lands in many instances. Securing long term access to these lands through leases or easements will be critical in ensuring equitable access to the water.  The requirements of this act are integrated into the project planning and the ESMP for land leases.

The projects ESMP (included as an annex in this proposal) has been developed to guide the implementation of the project in a way promotes compliance with the national laws and the AF ESS Policy. To ensure this compliance with the ESMP the following measures will be applied:

Safeguards Supervision and Reporting: the ESMP has a weekly monitoring plan embedded in it. This monitoring will be carried out on a weekly basis at any active project sites on the outer islands. On each island there will be dedicated community members who will be trained in correct implementation of the ESMP and how to use the monitoring plan and checklist. The results of the weekly monitoring will be reported to the PMU who will, in turn include a summary of the results in their monthly reporting. The ESMP includes ESS reporting requirement, including instances of non-compliances, rectification measures and also reports on any grievances received and how those have been resolved.

**Monitoring and Evaluation**: Specific indicators on key social and environmental variables will be integrated into the project's results framework, thus ensuring compliance with the ESMP (and therefore the AF ESP). These indicators will be monitored regularly and will be documented and communicated to avoid being violated.

**ESS Audits**: During project implementation, there will be periodic audits carried out in country and at active outer island project sites to ensure that the ESMP is being correctly implemented and that the project is continuing to adopt an inclusive approach to community engagement. The audits will be undertaken by the IE who may choose to bring in international safeguard specialists to conduct the periodic audits.

## F. Project Duplication

Describe if there is duplication of project / programme with other funding sources, if any.

There is no known duplication of the project with other funding sources at the time of this proposal development. Whilst the KIRIWATSAN project undertook the construction of water and sanitation in eight of the identified outer islands, the target villages are different to those identified under this project (Table 6).

The potential for duplication is also reduced as all donor funded projects are required to be developed through the Ministry of Finance and Economic Development (MFED) which ensures that projects respond to the national priorities and do not duplicate effort.

Table 6. Islands and Villages identified under this project and KIRIWATSAN Project

İSLAND	Number of Villages on the Island	PROJECT VILLAGES IDENTIFIED			(IRIWATSAN LAGES IDENTIFIED
		# of Villages	Villages	# of Villages	Villages
MAKIN	2	1	Makin	1	Kiebu
BUTARITARI	11	8	Kuuma Keuea Tanimainiku Tabonuea Taubukinmeang Temanokunuea Onomaru Ukiangang	3	Tanimaiaki Antekana Bikaati
Marakei	8	6	Rawannawi Temotu Buota Bwainuna, Norauea Antai	2	Tekarakan Tekuanga
ABAIANG	18	13	Nuotaea Takarano Ubwanteman Borotiam Koinawa Morikao Taburao Tebero Tabwiroa Tanimaiaki Tebwanga Aoneaba Tabontebike	6	Taniau* Tuarabu Ewena Aonobuaka Tebunginako Ribono
MAIANA	12	4	Tekaranga Tebwanga Tebwangetua Teitai	8	Tebikerai Tematantongo Aokibe Temwangaua Toora Tebiauea Buota Bututei

Nonouti	9	6	Benuaroa Teuabu Temanoku Rotuma Autukia Temotu	4	Abamakoro Tebuange* Matabou* Matag Taboiaki
BERU	9	3	Rongorongo Eriko Taboiaki	6	Autukia Tabaign Aoniman Nuka Tereirio Taubukinbe
<b>N</b> IKUNAU	6	2	Manriki Tabomatang	4	Murubenua Tabutoa Rungata Nikumanu
TAB SOUTH	6	6	Tewai Taungaeaka Buariki Nikutoru Katabanga Takuu	0	n/a
Опотоа	7	7	Tekawa Tanaeang Buariki Temao Otoae Aiaki Tabuarorae	0	n/a
Kuria	6	6	Oneeke Marenaua Tabontebike Buariki Norauea Bouatoa	0	n/a

Notes: \*Villages are named in KIRIWATSAN project document but are not in the 2015 Census

## G. Learning and Knowledge Management

If applicable, describe the learning and knowledge management component to capture and disseminate lessons learned.

The project will capture lessons learned and good practices through various mechanisms including:

- 1. The premise of the project in terms of undertaking the water and sanitation approach on three islands only with the intention to scale up under future funding opportunities, provides for an adaptive management and learning process to be continually feedback into the project's implementation and planning for the scaling up in the future.
- 2. The Project's monitoring and evaluation approach provides for real time monitoring and continual capturing of information
- 3. Each component and activity will capture and feedback any lessons and good practices into the implementation of the project
- 4. The phased approach through the scoping phase, platform development and implementation phase provides for adaptive management to take place, including incorporating any lessons or good practices into the project on a continual cycle.

Knowledge management, whilst focused in Component 5 for budgetary purposes will be a central, cross-cutting element across all activities. The knowledge management component will be responsible for the development and dissemination of project outputs to the appropriate stakeholders and will be involved in the development of training materials, plans and manuals. Any lessons learned from the dissemination and uptake of the outputs to the stakeholders will be captured through progress reports, field reports and the ongoing monitoring and evaluation.

## H. Stakeholder Consultative Process

Describe the consultative process, including the list of stakeholders consulted, undertaken during project preparation, with particular reference to vulnerable groups, including gender considerations, in compliance with the Environmental and Social Policy of the Adaptation Fund.

During the project planning phase, consultations were undertaken with a range of Government, NGOs, Island and community stakeholders. Stakeholders included the project Taskforce, Ministry personnel, NGO personnel. Due to funding and timing constraints, consultations within the islands were undertaken at three outer islands - Kuria, Abaiang and Maiana. The consultations included island council representatives, mayors, old men group representatives, women's group representatives, women's island officers, and youth representatives. The island visit and consultation highlighted the requirement for further consultations at all islands under this project during the scoping phase. The consultations undertaken focused upon the communities' water and sanitation experiences, expectations and vision, gender and social development, environmental and social safeguard considerations and other relevant information required to design the project.

The list of stakeholders consulted included:

Island	Community	Government	NGO / Projects
South Tarawa	n/a	Office of the President / Climate Change Unit     Ministry of Finance and Economic Development (MFED)     Climate Finance Division, MFED     Ministry of Infrastructure and Sustainable Energy     Ministry of Women, Youth and Social Affairs (MWYSA)     Ministry of Health (MoH)     Ministry of Internal Affairs / Local Government Division (MIA)     Ministry of Internal Affairs / Rural Planning Development     Kiribati Meteorological Services (KMS)     Ministry of Environment / Land and Agriculture Development, Environment & Conservation Division (MELAD)	UNICEF KIRIWATSAN Project (SPC)

Kuria	Island Council Mayor Island Council Clerk Old Men's Group Women's Groups Youth representative	Water Technician	USAID Drought Management Project
Abaiang	Island Council Mayor Island Council Clerk Old Men's Group Women's Groups Youth representative	Water Technician	n/a
Maiana	Island Council Mayor Island Council Clerk Old Men's Group Women's Groups Youth representative	Water Technician	n/a

## I. Justification for Funding Request

Provide justification for funding requested, focusing on the full cost of adaptation reasoning.

This project aims to build resilience in local communities residing in the outer islands of Kiribati, through the development and application of science-based evidence to inform on-ground adaptation interventions that reduce exposure and increase adaptive capacity to climate and environmental stressors. The outer islands in question are remote and subject to a range of climate and other environmental stressors which have yet to be fully assessed or quantified in a way that the full socio-economic benefits can be determined. There maybe be insufficient data and information currently available to define either a baseline or 'with-project' scenarios based on the proposed interventions. That said, it is a fact that the lack of secure water and culturally acceptable sanitation practices, in these outer islands, is placing increased pressure on the economy, and the social wellbeing of the local communities. This tension is aggravated further by the significant additional costs of repatriating community members to Tarawa for medical treatment that is otherwise unavailable in the outer islands. Over the longer term, the habitability of these islands is being impacted by a combination of broader environmental and social stressors, which if not adequately managed will be compounded by climate change, that acts as a stress multiplier. The effect of climate change on these environmental stresses is to bring forward or accelerate the need for relocation (which by association has its own social, economic and environmental impacts). On-ground interventions that can enhance the habitability of the outer islands over the longer term will intuitively provide more cost-effective outcomes for local communities, the Government of Kiribati and relevant donors/development partners when considering related development and associated climate finance options.

Socio-economic cost benefit analysis of the proposed interventions provides a compelling, economic evidence-based rationale for the project. Indeed, it is expected that the evidence produced by the assessment will provide the basis for ongoing investment in supporting the maintenance and further development of on-ground interventions around water and sanitation on the outer islands once this project is completed. It is expected this evidence would inform decisions by the island councils, the Government of Kiribati and relevant donors for purposes of

facilitating ongoing investment and long-term sustainability of expected project outcomes. For this reason, the project design has incorporated a specific activity to undertake socio-economic costbenefit analysis to quantify both top down, national economy-wide impacts and bottom up household micro-simulation of the proposed interventions (Activity 2.4). This activity will use best practice economic modelling methods informed by multiple data sources linked directly to the project activities and on-ground interventions to ensure alignment with expected on-ground impacts. The proposed methodology will be based on an approach developed specifically for the Pacific through previous work in Vanuatu funded by the GCF (Framework for Undertaking Socio-Economic Cost-Benefit Analysis for Climate Information services in the Western Tropical Pacific, https://www.pacificclimatechangescience.org/publications/reports/). This **CSIRO** methodology includes provision for, including local and national investment and development policies, the analysis of on-ground adaptation interventions incorporating application of CIS to inform decision-making, compared with counterfactuals without CIS informed adaptation interventions. This framework will be employed as part of this Activity and the outputs will inform the Project Monitoring and Evaluation planning and associated Project Log Frame/Results Framework and governance arrangements around adaptive project management to ensure the expected outcomes are realised

## J. Sustainability

Describe how the sustainability of the project/programme outcomes has been taken into account when designing the project / programme.

The project will ensure activities implemented are owned by the end-users / stakeholders i.e. Government of Kiribati, Island Councils and villages in the outer islands, to ensure their sustainability, scalability and impacts. In particular, the project aligns directly with the Government of Kiribati's KV20 and national development, climate and sectoral plans and policies (refer Section D). Through the embedding of the project's outputs directly into Government and Outer Island policies and plans (e.g. Drought Response Plans, Water Safety Plans and Asset Management Plans), this will contribute towards the long-term sustainability of the project's outcomes and outputs.

Secondly, the project will be working closely with Government of Kiribati ministries and the Outer Island councils to develop a joint decision-making framework (Activity 4.1) designed to achieve coordinated leadership and action for the supply of safe, adequate and financially, technically and environmentally sustainable water services to the outer islands. The development and implementation of the Drought Response Plans and Water Safety Plans, will further cement the institutional arrangements and roles into a clear joint decision-making framework.

Thirdly, the project has a very clear gender and social inclusion stream which ensures all community members are able to participate, contribute and feel ownership of the project in particular, the water and sanitation interventions. In particular, the project will be working directly with communities to encourage a community-led approach for sanitation solutions.

Fourthly, exploration of options for the on-going maintenance and upkeep of the water harvesting and supply facilities outside of the historical method of 'user-pays' (i.e. currently the outer island villages are responsible for the raising of funding to cover the maintenance of the facilities) will be undertaken.

Lastly, the project will ensure there is instilled into the project, a strong capacity building element consisting of:

- Formal training courses and informal on-the-job training for Government of Kiribati personnel (e.g. MISE, MoH).
- Mentoring of Government personnel, water technicians, and outer island personnel by project personnel, in particular the regional partners undertaking specific activities. In particular, CSIRO will undertake both on-the-job training and mentoring of i-Kiribati.
- It is envisaged Ministry personnel will be trained in WASH techniques by the UNICEF Kiribati WASH team to increase capacity and ensure messages are consistent across all population groups within the outer islands.

## K. Environmental and Social Impacts and Risks

Provide an overview of the environmental and social impacts and risks identified as being relevant to the project / programme.

An overview of environmental and social impacts and risks identified as relevant to the project is summarised below. A more detailed and activity-based assessment of potential risks and impacts is provided in the project's Environmental and Social Management Plan (Annex C). The table below identifies which of the Adaptation Fund's ESP Principles are triggered by this project and therefore require no further assessment, and which Principles are triggered and therefore require additional assessment and/or management through implementation of the ESMP.

Checklist of environmental and social principles	No further assessment required for compliance	Potential impacts and risks – further assessment and management required for compliance
Compliance with the Law		$\sqrt{}$
Access and Equity		V
Marginalized and Vulnerable Groups		V
Human Rights		V
Gender Equity and Women's Empowerment		V
Core Labour Rights		V
Indigenous Peoples		V
Involuntary Resettlement	V	
Protection of Natural Habitats	$\sqrt{}$	
Conservation of Biological Diversity	$\sqrt{}$	
Climate Change	V	
Pollution Prevention and Resource Efficiency		V
Public Health		V
Physical and Cultural Heritage		V
Lands and Soil Conservation	√	

#### **Principle 1: Compliance with the Law**

All projects supported by the Fund shall be in compliance with all applicable and domestic laws.

The AF ESP Guidelines state that this principle is triggered by all AF funded projects or programmes. Although, according to national environmental legislation, the project does not require an Environmental License for its activities, it will still need to act in compliance with the various requirements as outlined above in Section E. The two key risks to non-compliance with the law are:

- i. Failure to follow the formal process for identifying and securing long term access to lands for installation of water investments. The risk here is the viability of access to water for the target households should the correct legal process not be followed in securing the land. The failure to do so leaves the project beneficiaries vulnerable to the loss of access should the landowner chose to deny it and also the loss of physical investments (well heads, pumps, tanks, etc) installed on lands legally still belonging to the landowner through them laying legal claim to ownership of it.
- ii. Construction of water security investments will create opportunities for pollution of water and soils from concrete slurry and also pollution from poor solid waste management practices.

The project has been planned to incorporate the national legislation, thereby ensuring a legally compliant project plan. To ensure a legally compliant project design and implementation phase, the projects ESMP integrates the legal requirements with the AF safeguard requirement to provide complete management measures to comply with this principle. The ESMP Monitoring Plan will monitor for ongoing compliance with the law throughout design and implementation.

#### **Principle 2: Access and Equity**

Projects/programmes supported by the Fund shall provide fair and equitable access to benefits in a manner that is inclusive and does not impede access to basic health services, clean water and sanitation, energy, education, housing, safe and decent working conditions, and land rights. Projects/programmes should not exacerbate existing inequities, particularly with respect to marginalized or vulnerable groups

Equitable Access to the installed water security investments will be a crucial guiding principle for the selection of all installation sites and the process of allocating access to these project benefits will be fair and impartial. A fair process treats people equally without favouritism or discrimination, and an impartial process treats all rivals or disputants equally.

The exact sites for installation of water security interventions in the Outer Islands are not yet determined. If the site selection and consultation process detailed in the ESMP is not correctly implemented, then there is the risk that there may be unintended bias from the consultations and therefore a lack of access and equity to the improved water resources.

Lessons learnt from previous projects has demonstrated that installing water tanks, or similar, on buildings such as churches or schools can often lead to limits or restrictions being put on access to these water tanks. Direct examples of this are churches limiting access to members of their own congregations, or limiting times that water can be collected, and installations in school compounds where the water has been sold to help raise funds for the school. This project will be designed and implemented in a way that will not impede access of any group to the essential services and rights mentioned in the principle.

Additionally, community consultations have highlighted the need to ensure that all community groups, particularly youth, are provided with access to training and capacity building opportunities. Failure to target the youth, as well as women, means that the younger generation, who are often the member of communities carrying out the physical work, are not engaged in any of the decision making or technical processes related to project work. Not only does this risk disenfranchising the youth groups, but it is also a missed opportunity to train the next generation of the communities.

To address these risks and impacts, the project ensures that equity begins with the project staff, and then with the approaches and processes in design and finally in project implementation. The principles of access and equity have been captured in the projects ESMP which all project staff and relevant community members will receive training on.

The intervention process of the project is designed to bring benefits to vulnerable communities in a staged approach to first level the playing field of basic access to water ('low hanging fruit') and then with a longer term strategic approach to climate resilient water security with fair and equitable access to activities, equipment, resources and training throughout both planning and implementation phases.

All groups who have requested participation during the consultation process have an equal opportunity to access to the training and capacity building activities proposed by the project. All target groups will also have equal opportunity to participate in the consultation and engagement activities of the project through considerate and appropriately planned, specifically targeted sessions.

Equitable access requirements of the project have been clearly and transparently communicated with communities, relevant stakeholders, Island Council and government agencies.

The projects M&E Framework will measure developments related to 'access and equity' throughout the project duration and the project will be adaptive should the evaluations require changes.

The ESMP demonstrates compliance with this principle by describing the process of allocating and distributing the interventions and by showing how this process ensures fair and impartial access to benefit. It includes management measures to ensure fair access, transparency and equity throughout implementation, clearly stating there will be neither discrimination or favouritism in accessing project benefits.

### **Principle 3: Marginalised and Vulnerable Groups**

Projects/programmes supported by the Fund shall avoid imposing any disproportionate adverse impacts on marginalized and vulnerable groups including children, women and girls, the elderly, indigenous people, tribal groups, displaced people, refugees, people living with disabilities, and people living with HIV/AIDS. In screening any proposed project/programme, the implementing entities shall assess and consider particular impacts on marginalized and vulnerable groups.

Through its equitable access approach, the project focuses on marginalized and vulnerable groups (women, youth, elderly, disabled etc.) and aims to assist them to improve their water supply and sanitation access thus their living conditions. The project will be focusing on reducing the specific impacts of climate change by building resilience in the water security, with both individual households and community services. In this way, all vulnerable groups are expected to be positively impacted. The project does not have negative impact on these groups.

### **Principle 4: Human Rights**

Projects/programmes supported by the Fund shall respect and where applicable promote international human rights.

The AF ESP Guidelines state that this principle is triggered by all projects funded by the AF. The AF bases this principle on the United Nations Declaration of Human Rights and requires that at a minimum, and regardless of whether the country is party to them. The Republic of Kiribati has ratified three of nine core human rights treaties of the UN. The three ratified treaties are the Convention on the Elimination of All Forms of Discrimination against Women (CEDAW), the Convention on the Rights of the Child (CRC) and the Convention on the Rights of Persons with Disabilities (CRPD).

The AF request that all nine-core treaties are applied to all projects regardless of whether the beneficiary country has ratified them or not.

The project affirms the fundamental rights of people in targeted areas, and thus does not affect their freedom. Furthermore, the project does not integrate any activities contrary to custom law or traditions. Participation in the project will be participatory, voluntarily and free.

The project affirms the fundamental rights of people in targeted areas, and thus does not affect their freedom. Furthermore, the project does not include any activities contrary to the custom law or traditions.

Necessary monitoring for this principle is limited to those parameters already included in the ESMP Monitoring Plan.

### **Principle 5: Gender Equity and Women's Empowerment**

Projects/programmes supported by the Fund shall be designed and implemented in such a way that both women and men 1) have equal opportunities to participate as per the Fund gender policy; 2) receive comparable social and economic benefits; and 3) do not suffer disproportionate adverse effects during the development process

The project's Gender Strategy and Action Plan (Annex A) addresses potential gender inequality risks and promotes women as project beneficiaries through provision of targets for female participation in community discussions/consultations on the design and implementation of water supply improvements; female participation in implementation and monitoring. Key strategies in the project for promoting gender equity through the project will be through capacity building and institutional development, facilitating gender analysis of issues and women's participation, and capturing and reporting on gender outcomes.

#### **Principle 6: Core Labour Rights**

Projects/programmes supported by the Fund shall meet the core labour standards as identified by the International Labour Organisation.

The Republic of Kiribati is a member of the International Labour Organisation and has ratified 7 fundamental ILO conventions. In line with the ILO, the country has enacted the Employment Act to protect labour rights in aspects of forced labour, freedom of association and protection of the right to organise, right to organise and collective bargaining, equal renumeration, abolition of forced labour, discrimination (employment and occupation), minimum age, and worst forms of child labour.

The project will be implemented in compliance with legislation including the Employment Act. No child labour nor forced labour is expected to result from this project. Core labour rights concern

gender, respect, work hours, etc., and any labour standard will be observed and respected on infrastructure interventions.

Necessary monitoring for this principle is limited to those parameters already included in the ESMP Monitoring Plan.

## **Principle 7: Indigenous People**

The Fund shall not support projects/programmes that are inconsistent with the rights and responsibilities set forth in the UN Declaration on the Rights of Indigenous Peoples and other applicable international instruments relating to indigenous peoples.

Most of the population of the project sites are indigenous, in the sense of having ancestral attachment to their land which is still important in the livelihoods of the majority who are rural dwellers. This reliance on natural resources and both customary and legal rights are recognised under national law.

As Indigenous Peoples are the overwhelming majority of direct project beneficiaries safeguard measures have been integrated into the project's overall design through the ESMP. They include: (i) Free, prior, and informed consultation leading to broad community support during project preparation; (ii) Measures to ensure culturally appropriate processes and benefits; (iii) Measures to ensure that adverse impacts are mitigated and (iv) Measures for disclosing key project documents in a language understandable to them.

Community consultation and regular engagement with the community is integral and the ESMP stipulates that this will be undertaken through the life of the project.

## **Principle 8: Involuntary Resettlement**

Projects/programmes supported by the Fund shall be designed and implemented in a way that avoids or minimizes the need for involuntary resettlement. When limited involuntary resettlement is unavoidable, due process should be observed so that displaced persons shall be informed of their rights, consulted on their options, and offered technically, economically, and socially feasible resettlement alternatives or fair and adequate compensation.

Water supply and sanitation services do not require any resettlement so there will be no voluntary resettlement under the project. Any long-term access to lands for installation of infrastructure will be secured through formal and legally binding agreements with the landowners.

The ESMP stipulates the process for securing land and monitoring will ensure that no installations are made on land without an agreement already being in place. Although no resettlements are necessary for the activities, this will be closely monitored. Frequent monitoring and regular consultations will identify risks of resettlement, including to physical natural assets and economic/livelihood activities, and manage potential risks as per the ESMP.

### **Principle 9: Protection of Natural Habitats**

The Fund shall not support projects/programmes that would involve unjustified conversion or degradation of critical natural habitats, including those that are (a) legally protected; (b) officially proposed for protection; (c) recognized by authoritative sources for their high conservation value, including as critical habitat; or (d) recognized as protected by traditional or indigenous local communities.

Installation of water security interventions will be carried out on areas already under usage. The project will work with measures for water conservation to limit the runoff and soil erosion during construction works.

The project has the potential to cause negative impacts on biophysical environment (such as noise, pollutants or solid waste during construction), if activities are no monitored correctly.

The risks to natural habitats are expected to be low and short term and will only occur during the constructions work, which are expected to be minor in themselves. The ESMP includes provision for monitoring on natural habitats throughout the project.

## Principle 10: Conservation of biological diversity

Projects/programmes supported by the Fund shall be designed and implemented in a way that avoids any significant or unjustified reduction or loss of biological diversity or the introduction of known invasive species

As the physical works proposed under this project are small scale and in already disturbed areas, there is no potential of a significant or unjustified reduction or loss of biological diversity. There will be no introduction of invasive species for this project.

## **Principle 11: Climate Change**

Projects/programmes supported by the Fund shall not result in any significant or unjustified increase in greenhouse gas emissions or other drivers of climate change

The main drivers of climate change that are considered by the AF under this principle are the emission of carbon dioxide gas from the use of fossil fuel and from changes in land use, methane and nitrous oxide emissions from agriculture, emission of hydrofluorocarbons, perfluorocarbons, sulphur hexafluoride, other halocarbons, aerosols, and ozone.

This is not applicable to the project.

#### Principle 12: Pollution Prevention and Resource Efficiency

Projects/programmes supported by the Fund shall be designed and implemented in a way that meets applicable international standards for maximizing energy efficiency and minimizing material resource use, the production of wastes, and the release of pollutants.

Installation of water security investments will require the production of concrete which has the potential to pollute soil or water if the concrete wastewater or slurry isn't correctly managed. The ESMP provides the measures that must be implemented to avoid spillage and pollution.

During construction of water infrastructure other impacts can occur (noise, solid waste, wastewater, dust, accidents, etc.)

The environmental integrity (air pollutants, oil spill, wastewater, noise, solid waste) will be monitored and proper measures will be put in place according to the ESMP.

#### **Principle 13: Public Health**

Projects/programmes supported by the Fund shall be designed and implemented in a way that avoids potentially significant negative impacts on public health.

By supplying more and better water and sanitation services it is expected a positive impact in public health of selected communities, due to water-related diseases and vectors. Proposed education and training in water management and planning at community level can be extended to prevent water-related diseases (amoeba, cholera, etc.) and vectors as mosquito, avoiding Zika, Dengue, Malaria, Majaro, etc.

There is a risk that water storage facilities may increase mosquito habitats, which carry vector-borne diseases. The ESMP contains measures to specifically avoid mosquito and vector risks.

All Program workers (staff, personal, technicians, extension agents, labours and consultants) will be equipped with safety equipment to protect them, according the potential risk of their respective tasks.

## **Principle 14: Physical and Cultural Heritage**

Projects/programmes supported by the Fund shall be designed and implemented in a way that avoids the alteration, damage, or removal of any physical cultural resources, cultural sites, and sites with unique natural values recognized as such at the community, national or international level. Projects/programmes should also not permanently interfere with existing access and use of such physical and cultural resources

Is not foreseen any adverse impacts on physical and cultural heritage of the people in the targeted areas. As the project activities are designed through a participative approach and with support of key government institutions chances to damage any physical assets are practically zero.

#### Principle 15: Soil and land conversion

Projects/programmes supported by the Fund shall be designed and implemented in a way that promotes soil conservation and avoids degradation or conversion of productive lands or land that provides valuable ecosystem services.

There are no particular fragile lands that would be lost nor degraded by the project activities.

The capacity building sessions and education material produced by the project will include manuals for repairing and maintenance infrastructure. The cleaning and maintenance of guttering and water tank systems will also to reduce erosion (especially during periods of heavy rain).

Clearing areas for construction activities has a risk of exposing land to erosion, however this will be small in scale and mitigation measures stipulated in the ESMP can reverse potential impacts.

### Categorisation

Based on the above presented findings, from an environmental and socioeconomic risks perspective, the project is ranked as Category B (across all components). The impacts and design of the program are not overall high risk when evaluated against the ESP principles. Risks identified at this stage have potential adverse impacts that are fewer in number, smaller in scale, less widespread, reversible or easily mitigated. However, the project design and budget allocations have been designed to focus on those areas with moderated or potentially low risks.

## PART III: IMPLEMENTATION ARRANGEMENTS

## A. Project Implementation Arrangements

Given the geographical challenges within Kiribati for this project, there are very significant transaction costs to fulfill the technical, administrative and fiduciary responsibilities in project execution. Coordinating the various institutional partners, executing entities, individual experts and stakeholders is a major challenge.

To assist in meeting the challenges a project of this scale and scope raises, the Executing Agency will establish a fully dedicated team (Project Management Unit) to oversee project implementation including the management and oversight of all activities undertaken including; oversight of implementation of activities by partners and contractors; contract administration and management; project procurement; project monitoring and evaluation; oversight of all community engagement, outreach and communication activities, and; undertake future planning. The Project Management Unit (PMU) will also act as the Secretariat for the Project Steering Committee and will assist the Committee members in undertaking their responsibilities.

## **Project Institutional and Implementation Arrangements**

## **Project Implementing Agency**

The Secretariat of the Pacific Regional Environment Programme (SPREP) will undertake the responsibilities of the Adaptation Fund Project Implementing Agency for the Project. SPREP will provide management, financial and technical oversight through a Task Manager. The Task Manager will be responsible for project oversight, undertake supervision missions and monitor and report progress to an internal Task Team Group, consisting of staff with relevant expertise (i.e. SPREP Project Review and Monitoring Group).

SPREP, as the Adaptation Fund IA, can help to ensure the results of the project are distilled and disseminated regionally, within the AF and other agency channels to promote uptake of information in country dialogues.

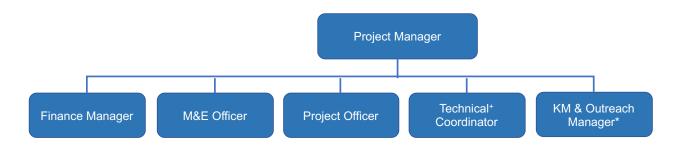
## **Project Executing Agency**

The Ministry of Infrastructure and Sustainable Energy (MISE) has been nominated by the Government of Kiribati as the Project Executing Agency (PEA). The PEA will establish the Project Management Unit (PMU) - a fully dedicated team to oversee project implementation including the management and oversight of all activities undertaken by the technical experts / organisations; project procurement including contract administration and management; project monitoring and evaluation; oversight of all engagement, outreach and communication activities, and; future planning (including development activities to identify future co-financing and new partnerships). The PMU will also act as the Secretariat for the Project Steering Committee and Technical Steering Committee and will assist these Committees in undertaking their responsibilities.

## **Project Management Unit**

The Project Management Unit (PMU) staff may include a: Project Manager, Technical Coordinator, Project Officer and Finance Manager - who will assist the Project Manager in the daily management and implementation of the Project and activities. A Knowledge Management & Outreach Manager, Gender Officer and Monitoring & Evaluation Officer will also be appointed to undertake the implementation of respective activities (Figure 16). Other staff (i.e. Data Officer,

Administrative Officer) may also be involved or appointed on a part-time or casual basis as the Project develops.



- + Position is funded under Component 2
- \* Position is funded under Component 5

Figure 16. Project Management Unit structure

The Project Manager will provide oversight and management of the operations of the project. A Project Officer position will be established to support the Project Manager in the day-to-day operations of the project. Key functions of the Project Manager will include:

- Providing oversight of the day-to-day operations of the office and project administrative staff:
- Responsible for the development and implementation of an Implementation Plan;
- Oversight of human and financial resources to achieve results in line with the outputs and activities outlined in the full proposal and Implementation Plan;
- Leading the preparation and implementation of annual results-based work plans and logical frameworks endorsed by the Project Steering Committee and approved by the Implementing Agency;
- Working with the Technical Coordinator to coordinate project activities with related and parallel activities;
- Monitoring project activities, including financial matters and preparing six-monthly progress reports;
- Reporting and providing feedback on project strategies, activities to the Project Steering Committee and Implementing Agency;
- Managing relationships with project stakeholders including the outer island communities, national government ministries, NGOs and others as required;
- Providing oversight of engagement, communication and outreach activities;
- Providing guidance to project coordination unit staff to achieve results as per the annual work plans.

Due to the technical specifications of the proposed project, a Technical Coordinator will be recruited to support the Project Manager through the oversight and management of the activities under Component 1, 2 and 3 i.e. developing the evidence-base for decisions on water harvesting and supply, constructing the infrastructure required and providing input into the sanitation pilot programme. This will also include oversighting the contracts for construction supervisors, foremen and other consultancies as required (refer Figure 17). The Technical Coordinator will work closely with the Implementing Partners to ensure coordination and integration across the activities. The Technical Coordinator will be responsible for managing and supervising the

construction supervisors, foremen and other associated roles with the implementation of interventions under Component 2.

Due to the many activities involving procurement and sub-contracting, the project will recruit dedicated finance and procurement staff to ensure the PMU has the required capacity to manage the finances as per the SPREP and AF requirements. The Finance Manager will be responsible for ensuring the project's financial and administrative procedures comply with AF and SPREP quidelines.

Additional positions including a Gender Officer, Monitoring & Evaluation Manager and Communication & Outreach Manager will also be appointed to assist the Project Manager and Technical Coordinator in implementing key activities. These positions will be funded in the respective activity areas of the proposal.

In addition, the PMU will hire as appropriate, short-term and long-term consultants to undertake key activities, e.g., to provide technical expertise; monitor and evaluate the project's progress; undertake the scoping studies required, and; oversee capacity building efforts in the outer islands.

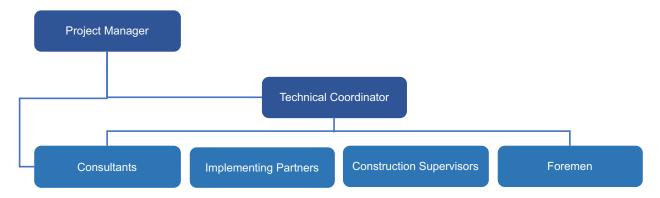


Figure 17. Reporting structure for implementing partners, contractors and consultants

The PMU will report on technical and financial progress of the Project on a six-monthly basis to the Implementing Agency. A full briefing on Project progress will be made to the Project Steering Committee and Island Councils during meetings, and to the Project Forums.

Table 7. Estimated project management costs

Execution Activity Role	US\$	
Project Management Unit Staff		
Project Manager	\$176,600	
Finance Manager	\$149,000	
Project Officer	\$134,200	
Project Meetings, Workshops, Forums		
Project Steering Committee meetings	\$47,000	
Workshops / Project Forums / Meetings	\$10,000	
Monitoring & Evaluation		
Monitoring & Evaluation Officer	\$134,200	
Final evaluation	\$50,000	
Travel and Office costs		
Financial audits	\$20,000	
Travel	\$39,000	
Office equipment and supplies	\$36,000	
Total	\$796,000	

#### **Implementation Partners**

There are a number of Project partners who will support the Executing Agency through the provision of technical expertise and be responsible for undertaking specific activities. These partners will be providing not only expertise and relevant skills in the required areas, but also considerable co-financing to the activities. To-date, these partners include:

- a. Commonwealth Scientific and Industrial Research Organisation (CSIRO): CSIRO is a core partner and providing substantial co-financing. As such, CSIRO will be contracted to undertake activities in Components 1 and 4.
- b. UNICEF WASH programme: Early discussions with Kiribati WASH indicated an interest in partnering on the implementation of the WASH Programme in a 'whole-of-island' approach in the outer islands. The WASH programme will lead on the implementation of WASH programmes in schools and health facilities in the outer islands and will train other Project implementers in WASH techniques for implementation to additional sectors in the outer islands (refer Activity 3.3). The WASH Programme will also be a critical partner in the development and implementation of the Water Safety Plans (refer Activity 4.3).

Given the investment of resources these partners will be contributing towards the implementation of activities, these organisations will be viewed as full project contributors and partners. In recognition of the financial and technical contributions, a representative from the Implementing partner organisations will be provided with a seat on the Project Steering Committee.

## Implementation of Activities within the Outer Islands

The project team will engage with and coordinate the implementation of activities in the outer islands, through the established decision-making mechanisms on each island (Figure 7) as

detailed in the Community Engagement Plans. In all cases, the formal decision-making mechanism the Project will operate through will be the Island Councils. The relationship with the Island Councils will be important in assisting and supporting the on-ground roll-out of activities and the working with target villages on the islands.

Each of the project implementation partners and / or procured contractors will be undertaking a combination of fieldwork, establishment of interventions i.e. infrastructure, stakeholder consultations, and communication, engagement and outreach activities to respond to the Project objective.

The PMU will oversight the development of a four-year work programme, and subsequently, annual work plans outlining the forthcoming activities and actions. The development of annual work plans will enable closer monitoring of activities and ensure work programmes are flexible to cope with change or issues as they arise. This is critical as it will enable the project team to respond to on-ground changes or island and government requirements in a responsive manner.

To ensure synthesis and integration across each of the components and corresponding activities, and to integrate new information into their work programs, a project forum will be held annually (see below).

## **Project Forums**

A major factor in the future success of the project will be the integration of activities across the components, and the incorporation of findings and lessons into ongoing activities. To achieve this integration, the project will convene an annual project forum to bring together the project implementing partners, Ministry personnel, Island Councils and relevant technical expertise to discuss findings, map out the forthcoming year's workplans and ensure integration and synthesis of the activities across the components.

The forums will: review, interpret and integrate the project results; provide direction on the scope and budget for proposed activities; participate in appropriate symposia to bring multidisciplinary perspectives to bear on project findings and results, and to discuss implications for policy; assist in the development of publications and communications, and; provide direction on additional focus areas support the work of the Project.

#### **Governance Structure**

## **Project Steering Committee**

To adhere to the governance requirements for the project, a Project Steering Committee (PSC) will be established (Figure 18). The PSC will provide the independent approval process for the annual work plans and funding allocations, as well as provide advice on how best to link the project outputs to national policy and management mechanisms.

The Steering Committee will consist of representatives from stakeholder Ministries including:

- Ministry of Infrastructure and Sustainable Energy (Chair),
- Office of the President,
- Ministry of Health, Ministry of Women, Youth and Social Development,
- Ministry of Internal Affairs,
- Ministry of Finance and Economic Development, Climate Finance Division,

- Ministry of Environment, Land and Agricultural Development, Environment & Conservation Division, and
- Kiribati Meteorological Services.

Other members on the Steering Committee will include the Implementation Agency (SPREP) and Project implementation partners as outlined above, who are contributing substantial co-financing and technical resources towards the implementation of activities. These partners include:

- Commonwealth Scientific and Industrial Research Organisation (CSIRO)
- UNICEF Kiribati WASH Programme

The PSC will convene once a year to review annual work plans and budgets and make decisions about resource allocations consistent with performance and priorities agreed to by the group as a whole.

Terms of reference for the PSC will be developed and included in the Implementation Manual (to be developed during the inception period).

#### **Island Councils**

The Island Councils are established under the Local Government Act 1984. The Councils include elected representatives and representatives from the *unimwane* (old men) and have established a rotating seat for either a woman or youth representative.

The Island Councils are oversighted by the Ministry of Internal Affairs, which will enable the outer islands to feedback formally to the project process. The Ministry of Internal Affairs will be represented on the Project Steering Committee and be expected to report on any issues or feedback from the outer islands concerning this project through this mechanism and directly to the Project Management Unit.

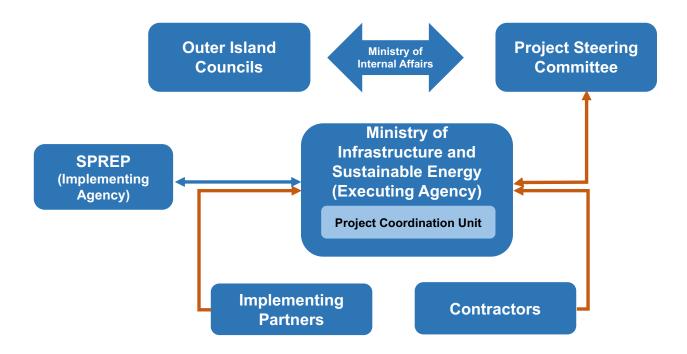


Figure 18. Governance and Reporting arrangements

## **Project administration mechanisms**

## **Financial Management and Disbursements**

#### **Financial Management**

The Government of Kiribati is a Direct Access Entity under the Green Climate Fund and has successfully passed a Financial Management Capacity Assessment. As such, a full Financial Assessment of the Project Executing Agency's capacity to meet the Implementing Agency's (i.e. SPREP) Financial Management standards will not be required. However, a review of the FMCA results will be undertaken during the inception phase.

#### **Disbursements**

Funds flow from SPREP to Government of Kiribati: The Ministry of Finance and Economic Development (MFED) shall be the principal recipient of the funds from Implementing Agency (SPREP) (Figure 19). The funds shall be deposited in accordance with the disbursement arrangements described in the Head Agreement. MFED shall be responsible for the formal reporting back to the Implementing Agency, and for the funds disbursement to the Project Executing Agency (Ministry of Infrastructure and Sustainable Energy).

Funds flow from PEA to implementing institutions and individuals: A major portion of project funds will be disbursed through contracts to project participating organizations and individuals to fund activities as outlined under the approved Component work programs. These funds will cover costs including, for example, salary costs, fieldwork activities, interventions, travel, workshops, training opportunities, and communication and outreach activities. Disbursement of funds from the PEA to the implementing organizations or individuals will be based upon signed contracts between the Ministry of Infrastructure and Sustainable Energy and the implementing institution or individuals (Figure 19). These agreements will follow approved policies and procedures for selection of consultants, and the project account(s) will be audited.

In some cases, e.g. regional and international implementing partners, it is not possible for the Government of Kiribati to undertake the contracting. In these cases, the contracting will be undertaken by the Implementing Agency to the Implementing Partner(s) (refer to the procurement section).

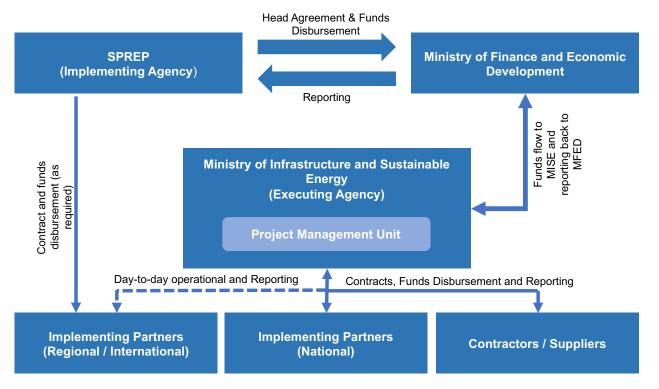


Figure 19. Schematic illustrating proposed contracting arrangements, funds disbursement and reporting

#### **Procurement**

Given internal organisational requirements relating to the contracting of international / regional expertise through organisations or individuals to undertake activities outlined in the project plan, it is recognised the Implementing Agency (SPREP) may need to undertake some procurement and contracting of these organisations / individuals. With the exception of these cases, all procurement will be undertaken by the Project Executing Agency / PMU to undertake the activities outlined in the implementation plan.

Procurement guidelines of the Government of Kiribati are to be adhered to. A procurement capacity assessment will be conducted on the Ministry of Infrastructure and Sustainable Energy (MISE) during the inception period to ensure MISE has adequate capacity to carry out procurement activities related to the proposed project.

Procurement plans detailing costings against the expenditure categories, procurement arrangements and the budgetary allocations against each category will be provided to the SPREP Task Manager on an annual basis or as required (i.e. when amendments have been made). A draft procurement plan will be developed by the PMU during the inception phase.

## **B. Financial and Project Risk Management**

Describe the measures for financial and project / programme risk management.

The core institutional, project and financial risks have been identified and are outlined in the interim Project Risk Management Plan at Annex D. The Plan will be updated by the Project Management Unit during the inception phase.

## C. Environmental and Social Risk Management

Describe the measures for environmental and social risk management, in line with the Environmental and Social Policy of the Adaptation Fund.

According to the assessment undertaken against the AF ESS Policy, the project has a risk rating of Category B meaning that it can have minor (or easily reversible) environment, social or gender impacts. These risks and impacts have been evaluated during the preparation of this project proposal and includes the Environmental and Social Management Plan. This report is attached to this document as Annex C.

The ESMP focuses on process-oriented risk management, where the mechanisms are incorporated into the program's implementation to ensure that rigorous risk assessment and management measures are applied to each intervention, as they defined, approved and implemented across the relevant activities.

## **Screening for Interventions**

During implementation of the project, a checklist will be used for the regular examination of the components and activities. A screening checklist has been prepared for the EE PMU and is included in the ESMP. This document attempts to apply the 15 Principles of the AF ESP to all proposed water security and sanitation interventions as they are designed, in a way that the PMU can easily understand better what they are trying to achieve and the AF objectives.

#### **Community Engagement**

Critical to the management of risk during project design and implementation is the continual, inclusive and well-planned consultation and engagement plan. The plan is aimed at early and consistent stakeholder involvement and engagement with particular focus on the target communities, including women, youth and vulnerable groups. The ESMP has a detailed Community Engagement Plan which identified responsibilities, timeframes, milestones and objectives. The PMU will be resourced with a Gender Officer and a Knowledge Management and Outreach Manager who will both be tasked with facilitating all community consultations. It is also proposed that a Community Liaison Officer (utilising established networks) be established on each of the target outer islands to ensure that communications between the PMU and the communities are regular and meaningful.

The PMU will ensure that marginalised and vulnerable groups in the targeted areas are included in public consultations, holding smaller focus groups as necessary, including: the disabled, single mothers who are heads of households and the elderly

#### **Land Access**

Lessons learnt from previous water investments highlight that previous investments have been installed on private land without any formal agreements between MISE and the landowner which brings about a risk to secure long term equitable access to the resource. The project requires that

no infrastructure can be installed on any lands without a formal agreement in place with the landowner. The process for securing the land is detailed in the ESMP and will be carried out during the initial scoping phase of the project to prevent delays during installation.

#### **Grievance Mechanism**

The ESMP has established a complaints procedure, which will be the Grievance Redress Mechanism (GRM). Complaints pertaining to the project activities implemented with AF resources will be addressed to executives of the PMU. The GRM is designed to ensure that members of the public can submit grievances to the PMU via email, in writing, by telephone or in person. Additionally, it is designed to account for the traditional complaints processes in villages by which community members can submit grievances directly with their Island Council, or village leaders who will, in turn, then forward the complaint to the PMU.

The five-step grievance management process will be applied to the project by the following process.

Step	Application/How	Responsibility
Publicise the GRM process	Develop a procedure which explains how the grievance mechanism will work on the specific project site	SPREP, MISE
	Present the grievance mechanism at a public meeting help with affected communities	MISE PMU
	Identify locations to receive grievances and ensure accessibility to all affected stakeholders	
Receive and register	Recognise that some grievances may be submitted in writing while others will be communicated verbally. All grievances are to be treated with the same level of seriousness and respect.	Receiving authorities (Island Councils, Village Leaders, Construction Supervisors), MISE PMU
	Log all complaints into a database	
Review and investigate grievances	Review and investigate grievances  Explain the process and the timeframe for the GRM process	MISE PMU
gnevanoes	Appoint an appropriate person to obtain information and investigate.	
	Develop a proposed resolution process, involving communities where appropriate	MISE PMU
Develop resolution options,	Implement the agreed solution  Follow-up with complainant to ensure satisfaction	
response to grievances and closeout	If unsatisfied: Discuss further options. Identify local partners who might be able to assist in finding solutions	MISE PMU and Receiving Authority
	If still unresolved, refer matter to third-party mediation or external review.	
Monitor and Evaluate	Regularly monitor the number and type of grievances received, resolved and outstanding Evaluate trends over time and stages of project development	MISE, SPREP
	Report all grievances to the SPREP via relevant periodic reporting	MISE

## D. Monitoring and evaluation arrangements

Describe the monitoring and evaluation arrangements and provide a budgeted M&E plan.

## **Monitoring and Evaluation Approach**

During the planning phase of this proposal, it was ascertained that national government, outer island councils and outer island communities consider recent water and sanitation projects focusing on outer islands in Kiribati, have had limited success. Reasons cited by stakeholders include poor consultation and engagement; poor planning resulting in delayed implementation; lack of understanding of the uniqueness of each island's water social characteristics and resource challenges; unreasonable demands on community members and; lack of capacity-building within communities. It is suspected a further contributory factor was insufficient feedback from monitoring processes for guiding implementation in a complex context.

Complexity is a key descriptor for the challenge of implementing equitable and sustainable water and sanitation solutions and their effective management in Kiribati's outer islands. Complexity occurs when diverse elements interact with each other in unanticipated ways to create a new reality. The complex aspects of a situation cannot be known or predicted ahead of time, and cause-effect relationships are perceivable only retrospectively. Complex situations respond well to: (1) adaptive management approaches, in which development practitioners experiment, gather information, and then act accordingly; and to (2) influence-oriented rather than control-oriented strategies. Box 1 makes the case for an M&E approach that matches the complex context of the Kiribati outer island water and sanitation project.

\_

<sup>&</sup>lt;sup>76</sup> Complex problems contrast with those that are complicated. For example, sending a rocket to the moon is complicated because of the scale of the problem and the high requirements for coordination and specialized expertise. However, rockets are similar to each other, and because of this, following one success there can be a relatively high degree of certainty of outcome repetition. In contrast, complex problems are influenced by relationships, self-organisation, interconnection and evolution. A metaphor often used for complex problems is that they are like raising a child. Formulas have limited application. Raising one child provides experience but no assurance of success with the next. While expertise can contribute, it is neither necessary nor sufficient to ensure success. Each child is unique and must be understood and treated as an individual. A number of interventions can be expected to fail as a matter of course and uncertainty of the outcome remains. The most useful solutions usually emerge from discussions within the wider family and involve values.

<sup>(</sup>Sources: https://www.alnap.org/system/files/content/resource/files/main/complicatedandcomplexsystems-zimmermanreport-medicare-reform.pdf; https://www.usaid.gov/sites/default/files/documents/1865/201sad.pdf)

#### Box 1. The Case for Complexity-Aware Monitoring in the Kiribati Water Security Project

Performance monitoring has become the "go to" approach for M&E in donor-funded projects and programs, often without examining how well it fits the context of a particular intervention. Performance monitoring involves predefining the results that will constitute success collecting baseline data, identifying indicators, setting targets, and comparing actual indicator values to targets. Performance monitoring is organised primarily around answering questions about the progress of interventions towards desired results according to predetermined implementation plans. Consequently, monitoring systems tend to focus primarily on intended outcomes, on the intervention as the dominant factor causing change, and on the causal pathways as outlined in results frameworks. This emphasis means that performance monitoring is virtually blind to unintended (positive and negative) of outcomes associated with the intervention or system (intended, unintended, positive or negative), 2) alternative causes and contributions from other actors and factors. This narrow focus makes sense for monitoring the obvious aspects of strategies and projects; however, ignoring unintended results, alternative causes, and multiple pathways of contribution is risky for complex and complicated aspects of projects and their contexts.

Fortunately, "monitoring" includes an array of evaluative practices that do not focus exclusively on pre-defined results, baselines, indicators, and targets. *Complexity-aware* monitoring (also referred to as real time evaluation or evaluative monitoring) involves using methods that can track a fuller range of outcomes, contribution pathways and factors influencing the emergence of outcomes in real time while a program is being implemented.

Complexity-aware monitoring is appropriate for projects/programs (or aspects of them) when:

- cause and effect relationships are difficult to establish, (partly because many factors and other
  programs are active and beyond the control of the program in question) making it difficult to identify
  solutions and draft fixed, implementation plans in advance.
- expected results may require refinement and revision as the initiative unfolds.
- adaptive management is required to steer effectively in dynamic contexts
- the aim is to influence social or institutional change
- the purpose is innovation & experimentation for discovery of solutions
- its purpose is to inform ongoing innovative development of a program or intervention in response to changing conditions and/or new understandings
- · its purpose is to adapt effective principles validated in one context to a different context
- its purpose is to support major systems change
- a new, original approach as it is being created

Most of these criteria apply to the Kiribati outer island water security project.

Given the complex nature of the challenge addressed by the project and the high financial and time requirements of M&E in Kiribati's remote and dispersed outer islands, an appropriate balance needs to be found among different options for M&E. A common M&E model combines collection of data against indicators with mid-term and end-of-program evaluations. This model invests heavily in evaluation over monitoring (small M / large E). Its weakness is twofold:

- Limiting monitoring activities mainly to the collection of data on indicators provides little
  explanatory information about problems and challenges that may arise during
  implementation. Furthermore, with the strong focus on practice change reflected in the
  intermediate and end-of-program outcomes (Figure 8) the tracking of progress towards
  these will involve the use of qualitative measures.
- Similarly, because one-off mid-term reviews are often wide in breadth but shallow in depth, limiting evaluation during implementation to a single review at mid-term may not provide enough depth of understanding about particular implementation issues, or it may deliver the information too late. To be fit for purpose for this project, the M&E, should be able to provide the Executing Agency / Project Coordination Unit, the Government of Kiribati and outer island decision-makers with sufficient real time feedback to guide implementation.

In addition to the situation analysis or baseline study to be conducted during the scoping phase, the M&E approach proposed for this project prioritises monitoring over evaluation (large M / small E). Monitoring will consist of tracking progress against the activities and outputs (the workplan).

and against outcomes, complemented by real-time evaluative studies. The real-time studies are the equivalent to a mid-term review, and as such will eliminate the need for a mid-term review. A focused evaluation carried out early in the last year of the project will compare outcomes against the situation at the beginning of the project, assess readiness for scaling up and bring together lessons to inform the scale up from 3 to 11 outer islands.

The real time evaluative monitoring studies will consist of appropriately scaled, highly focused, question-driven investigations to be designed and implemented where and when they are needed. Their purpose will be to discover whether activities are leading to positive and intended results; and if not, to learn why; and to help identify potential course corrections for the adaptive management of the project by the Executing Agency and the PCU.

The priority information needs of the project correspond to three functions: performance management, adaptive management and preparing for scale up. Table 8 summarises the purpose and overarching questions associated with each of these functions.

Table 8. Purpose of and overarching questions for key project functions

	Function		
	Performance Management	Adaptive Management	Preparing for Scale-Up
Purpose	<ul> <li>Track progress against workplans (activities and outputs)</li> <li>Track progress against expected outcomes</li> <li>Manage risk</li> <li>Ensure safeguards compliance</li> <li>Track gender and social inclusion</li> </ul>	<ul> <li>Establish the baseline</li> <li>Identify emerging outcomes and inform decisionmaking during project implementation</li> </ul>	<ul> <li>Document intended and unintended outcomes</li> <li>Document lessons</li> <li>Assess costeffectiveness</li> <li>Assess readiness for scale-up</li> </ul>
Overarching Questions	<ul> <li>What outputs are resulting? How is the project tracking against the annual workplan?</li> <li>How is the project tracking against the results framework? What outcomes are emerging?</li> <li>Is the project compliant with the ESMP?</li> <li>How well is the project adhering to the Gender Action Plan?</li> <li>How effective is technical assistance and other support?</li> <li>Are there any emerging risks that warrant attention?</li> <li>Are risks being managed effectively?</li> </ul>	<ul> <li>What is the baseline situation on each island?</li> <li>What contextual changes and factors are emerging and how are these enabling and constraining the achievement of outcomes?</li> <li>What is going well, less well and why?</li> <li>What changes need to be made to improve implementation and ensure positive outcomes?</li> </ul>	<ul> <li>What outcomes         (expected/unexpected)         emerged from the         activities supported by         the project?</li> <li>How cost-effective is         the project?</li> <li>What has been learned         that can inform scaling         up?</li> <li>Is the project ready for         scale-up?</li> </ul>

Table 9 provides an overview of how information needs will vary over the different phases of the project, and how different M&E tools will be deployed to meet them. Information for performance management will be required over all phases of the project. During the scoping phase, the focus of M&E for adaptive management will be on baseline/situation analysis. Real time studies to guide project decisions will be carried out during platform development and the implementation of interventions. M&E activity will peak during the implementation of interventions. During this phase M&E activities will be focused on all three functions: performance management, adaptive management and preparation for scaling-up.

Table 9. Overview of Monitoring and Evaluation

			Project Phase		nase
Information Need	Purpose	M&E Tool		Platform Development	Implementation of Interventions
	Track progress		<b>V</b>	<b>√</b>	<b>√</b>
Performance Management	<ul> <li>Track safeguards compliance</li> <li>Track gender and social inclusion</li> <li>Manage risk</li> </ul>	Monitoring	<b>√</b>	<b>&gt;</b>	<b>√</b>
	<ul> <li>Establish baseline</li> </ul>	Baseline/situation	<b>√</b>		
Adaptive Management	Guide implementation	<ul><li>analysis</li><li>Real-time evaluative studies</li></ul>		<b>V</b>	<b>/</b>
	Document outcomes				<b>✓</b>
Preparing for Scale-Up	<ul> <li>and lessons</li> <li>Analysis of cost- effectiveness</li> <li>Assess readiness for scale-up</li> </ul>	End-of-program studies			<b>√</b>

Annex E provides a menu of more specific guiding questions for baseline and real time analyses for adaptive management and for the end-of-program studies to prepare for scaling-up. The PMU and Executing Agency will have the flexibility to review and adjust the guiding questions for situation/baseline analysis and for real-time evaluative studies as the scoping phase unfolds and as the evidence-base platform is developed. Likewise, the PMU and Executing Agency will have the flexibility to refine the questions for the end-of-program studies. They will choose suitable modalities for undertaking M&E studies based on these questions. Key dimensions to be considered in choosing a modality include: the degree of independence required; the degree of local knowledge required; pros and cons of designing and/or conducting a study using in-house expertise compared to commissioning studies externally.

A variety of methods may be used for baseline/situation analysis, monitoring, real time evaluative studies and end-of-program studies. Some of the guiding questions may be addressed though rapid assessments using methods such as regular reflection/stock-taking sessions, after action reviews, monitoring visits, and feedback gathering from participants in consultations and training events. Others may require audits (e.g. ESS), small-scale surveys, case studies and the use of qualitative research techniques involving stakeholder group and/or individuals. A guide to some potential methods is provided in Annex F.

## **M&E Roles and Responsibilities**

Roles and responsibilities for M&E will be shared by the Implementing Agency, the Executing Agency and PMU, delivery partners (national, regional, and international), and Island Councils as described in Table 10.

Table 10. M&E roles and responsibilities

Stakeholder	Roles and Responsibilities
Implementing Agency	Provide high level oversight, guidance and M&E expertise as required.
	Ensure M&E is embedded in project operations
Project Management Unit and Executing Agency	<ul> <li>Lead and manage M&amp;E activities and project reporting</li> <li>Develop detailed results framework and M&amp;E Implementation Plan during the scoping phase</li> <li>Design and carry out or commission the baseline/situation analysis</li> <li>Ensure responsibilities and timing for collection of monitoring data is clear</li> <li>Design reporting templates and tools and provide guidance on their use</li> <li>Ensure collection of monitoring data is integrated into project activities</li> <li>Coordinate gathering of information from monitoring visits</li> <li>Manage and analyse project M&amp;E data as required</li> <li>Carry out or commission and manage real time studies as required</li> <li>Use M&amp;E data and information to guide project implementation, including through the convening of regular reflection sessions with the IA, DPs and other stakeholders as appropriate</li> <li>Commission and manage an end-of-program evaluation, including an analysis of socioeconomic benefit</li> <li>Manage dissemination of M&amp;E data and reporting to stakeholders</li> </ul>
Implementation / Delivery Partners	Provide regular reports and data as required by the M&E     Implementation Plan
Island Councils	<ul> <li>Provide access to data and information as required</li> <li>Facilitate M&amp;E at the Island level by arranging access and authorising activities</li> </ul>

The M&E Officer appointed to the PMU staff will need a range of skills and experience to design and commission studies, collect, manage and analyse data, especially qualitative data, and for supporting the PMU team leader and communications officer in reporting and communication. The M&E Officer will be supported by an M&E Advisor (to be contracted on retainer). This will be particularly important in transitioning the project from the plan into the implementation phase and therefore the development of the detailed results framework and M&E Implementation Plan. The Advisor role will provide advice, guidance and training to all project personnel on the monitoring and evaluation aspects of the project.

Lastly, Kiribati's recent policy of mandatory retirement for government employees at age 55<sup>77</sup>, has created is a cohort of experienced people, many of whom are available to provide support to projects on a short-term basis. Some have research experience and could provide a pool of expertise for carrying out or supporting situation/baseline analyses, real-time evaluative studies and end-of-program studies.

## M&E Budget

The M&E budget for the Project is outlined below:

Description	US\$
M&E Staff	
M&E Officer	\$134,200
M&E Advisor* (Consultant)	\$67,000
Evaluations	
Mid-term review* (tbd)	\$20,000
Final evaluation	\$50,000
Real-time studies <sup>^</sup>	\$150,000
Monitoring & Evaluation	
Monitoring & Evaluation Officer	\$134,200
Final evaluation	\$50,000
Total	\$605,400

**Note**: In addition to the above budget, the project aims to have all activities undertaking real-time monitoring and evaluation. These costs are incorporated into the activity budgets.

## E. Project Results Framework

Include a results framework for the project proposal, including milestones, targets and indicators.

The project results framework (Figure 8) consists of four end-of-program outcomes, six intermediate outcomes and 20 outputs. The outputs will be developed through sets of activities grouped into five inter-linked components as illustrated in Figure 11 and described in Section A above. The relationships between activities, outputs and outcomes are not linear; multiple activities and components will contribute to the emergence of outcomes. As indicated in Figure 11, training and capacity building activities and Gender and Social Inclusion approaches are embedded in all components.

All the intended outcomes are behaviour changes: changes in relationships, changes in decision-making, changes in how evidence is used, and changes in practices around the use of water resources and water and sanitation facilities. During the inception stage, each outcome statement in the results framework (Table 11) will be unpacked to describe the desired changes sought by

<sup>\*</sup> denotes under IA fee budget

<sup>^</sup> the real-time studies are to undertake focused studies across the project however, they will have an M&E focus as

<sup>&</sup>lt;sup>77</sup> Retirement age was dropped to 50 under President Tong and has been raised recently to 55 under President Maamau (Source: MFED).

the project in greater detail. For example end-of-project Outcome (EOPO) 4 states that village-led, culturally appropriate sanitation facilities will be in use in targeted sites. Unpacking this particular outcome will involve asking the question, "if there project were extremely successful, who will be doing what differently" and adding more clarity about the desired changes in use and about gender and social inclusion aspects.

In lieu of quantitative indicators for each outcome progress markers will be identified. Progress markers<sup>78</sup> are a set of statements describing a gradual progression of changed behaviour in the key actors, leading to the outcome statement. Their strength lies in providing a way to articulate the complexity of the change process. They represent the information to can be gathered in order to monitor achievements. Like indicators, progress markers are observable and measurable, but do not describe changes in state, nor contain percentages or deadlines. Progress markers can be adjusted during the implementation process as more is understood about the change process.

A more detailed results framework is provided in Table 11 below. Further detail will be added during the scoping phase, including the identification of progress markers for each outcome and targets for output indicators, as appropriate.

\_

<sup>&</sup>lt;sup>78</sup> Progress markers are a core element of Outcome Mapping, a complexity-aware method briefly described in Annex F.

**Table 11. Results Framework** 

Objective	Indicators
Gilberts outer island households have equitable, sustainable access to potable water and sanitation under future climate conditions	Baseline information to enable comparison of reasonable access, equitability and sustainability of current with new arrangements that consider under future climate conditions will be gathered during the scoping phase of the project and indicators for assessing achievement of the overall objective of the project will be developed. Kiribati's 2015 population and household census <sup>79</sup> indicates:  • 90 to 100 % of households (HH) in the outer islands identified in Table 3 have access to drinking water from piped, ground water or rainwater sources with the main source being ground water (53 to 92 % of HH access ground water for drinking). 88-97 % of HH reported owning no water tanks. The extent to which HH have intermittent (predictable or unpredictable) rather than continuous access to potable water is unknown. Reasonable access to water is defined by WHO <sup>80</sup> as: the availability of 20 litres per capita per day at a distance of no more than 1,000 meters. While it is known that water supplies in South Tarawa fall short of the recommended amount, less is known about "reasonable access" on outer islands.  • 17 – 59% of HH are practicing open defecation (using beach, bush or sea). Of the 41 – 83% who have access to a flush toilet, water latrine or composting toilet, 7 to 26% of HH report sharing these.

Outcomes End-of-program (EOPO) and intermediate (IO)	Progress Markers
<b>EOPO1:</b> Government of Kiribati and OI communities are mainstreaming the use of evidence to inform policy and make decisions to enhance resilience under future climate	
<b>EOPO2:</b> Government of Kiribati and Island councils make joint decisions on water facilities based on evidence	Pagaline information and progress markers to be determined during the incention
<b>EOPO3:</b> Practices of Government of Kiribati and OI communities are consistent with the protection and sustainable and equitable use of water	Baseline information and progress markers to be determined during the inception phase
<b>EOPO4:</b> Village-led, culturally appropriate sanitation facilities are in use in targeted sites	
<b>IO1:</b> Government of Kiribati and OI communities are aware of available evidence, options and resources and using these in decision-making and planning	

Kiribati will carry out a new population and housing census in 2020, providing updates on these statistics.
 https://www.who.int/water\_sanitation\_health/monitoring/jmp2000.pdf

IO2: Government of Kiribati and OI communities are motivated and given opportunities to mainstream the evidence options and resources into decision-making and planning
IO3: Government of Kiribati and Island councils have in place enhanced governance arrangements to facilitate accountability and decision-making
<b>IO4</b> : Government of Kiribati and Island Councils have in place an enhanced knowledge management system to enable timely access to data and information
IO5: Government of Kiribati and OI communities have mechanisms for achieving behaviour change in water, sanitation and hygiene
<b>IO6:</b> Government of Kiribati and OI Communities are working together to develop and implement culturally and technically appropriate sanitation solutions in trial sites

Outputs	Key Milestones and Performance Indicators	Sources of verification
COMPONENT 1: Establishing the evidence base for water and sanitation investigations at the island and village level		
Output 1.1: Sea level rise and coastal	Completion of dynamic downscaling to island level of expected future changes in tides,	Reports, assessments,
hazard assessments developed to inform	sea-level variability and sea level rise projections	briefing notes
impacts on groundwater supply,		
infrastructure design and planning	Completion of erosion hazard assessments and surveys to collect high res topographic and bathymetric data appropriate to island and village scale	
	Calculations of current and future inundation and erosion hazards at sub-island/village scale in three selected islands	
	Groundwater hydrological models for three islands	
	Deployment of ocean buoys and number of KMS staff trained by the project on weather and climate service delivery (disaggregated by GSI <sup>81</sup> categories and training type e.g events, on the job training, mentoring etc.) <sup>82</sup>	
Output 1.2: Assessment of climate	Review of existing knowledge on the historical and future variability and trends for key	Reports, guidelines for
change impacts on future water security	climate variables	tools and assessments,
		data set documentation
	Outer island-specific methods/tools for drought assessment	
	Island level climate change scenario data sets	

<sup>81</sup> Gender and Social Inclusion82 Ibid

Outputs	Key Milestones and Performance Indicators	Sources of verification
	Number of KMS staff trained by the project (disaggregated by GSI <sup>83</sup> categories and training type: training event, on the job, mentoring etc.) <sup>84</sup>	
	Evaluation (feedback) by KMS staff on climate change scenario capacity development activities (including mentoring) and on the usability of climate change scenario data sets to report on Adaptation Fund Indicator 2.1.2: Capacity of staff to respond to, and mitigate impacts of, climate-related events from targeted institutions increased	
	Rainwater harvesting guidelines	
	Island level-rapid assessment of climate change impacts on future water security	
Output 1.3: Hydrological measurement, monitoring and risk assessment	Data review to inform development of island level hydrological models	Reports, hydrological monitoring program
developed for outer islands	Hydrological measurement and monitoring program	guidelines, Island water resource assessment
	Number of MISE staff trained by the project (disaggregated by GSI categories and	guidance
	training type e.g., events, on the job, mentoring etc.)	
	Evaluation (feedback) by MISE staff on the usability of the hydrological monitoring program and on the effectiveness of capacity development efforts (including mentoring) to report on Adaptation Fund Indicator 2.1.2: Capacity of staff to respond to, and mitigate impacts of, climate-related events from targeted institutions increased.	
	Methodology for determining the extent of available water resources at island level	
Output 1.4: Coordinated and low cost water quality monitoring system implemented in the outer islands	Creation of Terms of Reference including purpose, objectives, roles and responsibilities, action plan and milestones, for an inter-ministerial project to establish baselines and longer term water quality monitoring and a centralised on-line information and data repository	Mission and training reports, report on strengths and weaknesses of capacity-building effort,
	Rapid assessment of existing water quality and quantity data, data collection and coordination mechanisms	online water quality data repository launch announcement
	Coordinated water quality and quantity monitoring framework	
	Deployment of e coli Polymerase Chain Reaction (PCR) kits to three outer islands	

<sup>&</sup>lt;sup>83</sup> Gender and social inclusion <sup>84</sup> Aggregate with data from all other training to report as Adaptation Fund indicator 2.1.1. No. of staff trained to respond to, and mitigate impacts of, climate-related events.

Outputs	Key Milestones and Performance Indicators	Sources of verification
•	Number of water island technician, MISE and other ministry staff trained by the project	
	(disaggregated by GSI and as training type e.g., events, on the job, mentoring etc.) <sup>85</sup>	
	Evaluation (feedback) by trained staff on the usability of the PCR kits and on the	
	effectiveness of the training and mentoring to report on Adaptation Fund Indicator 2.1.2: Capacity of staff to respond to, and mitigate impacts of, climate-related events from	
	targeted institutions increased	
	Completion of water quality sampling and testing on three outer islands using PCR kit	
	with associated survey of physical conditions of sampling sites, ground water travel time assessments	
	Installation of remote monitoring loggers in identified contaminated high-risk wells	
	Establishment of on-line repository for Kiribati's water quality data	
Output 1.5: Collation of the evidence	Completion of island-level analyses involving participation of MISE, and island water	Reports
and analysis of options	technicians identifying options for improving access to safe, equitable and reliable water	
0 1 110 01 11 1	Completion of feasibility study reports on available options for each island	NA:
Output 1.6: Strengthened weather and climate services	Completion of upgrading of selected datalogger rain gauges to add telemetry	Mission and training
climate services	Visual weather software provided to KMS	reports, Report on strengths and
	Visual Weather Software provided to Nino	weaknesses of
	Completion of deployment of wave bouys	capacity-building efforts
	Completion of KMS training on use of NIWA drought risk visualisation toolkit	
	Number of KMS staff trained by the project on weather and climate service delivery	
	(disaggregated by GSI <sup>86</sup> categories and training type e.g, events, on the job training, mentoring etc.) <sup>87</sup>	
	Evaluation (feedback) by trained staff on the usability of the tools/systems/kits and on	
	the effectiveness of the training and mentoring to report on Adaptation Fund Indicator	
	2.1.2: Capacity of staff to respond to, and mitigate impacts of, climate-related events	
	from targeted institutions increased	
COMPONENT 2: Water harvesting and s		Γ
Output 2.1: Assessment of current water	Completion of full physical surveys on 3 outer islands to map wells, infiltration galleries	Reports
and sanitation infrastructure	and associated pipes and pumps, desalination facilities, rainwater harvesting capacity	

<sup>&</sup>lt;sup>85</sup> Aggregate with data from all other training to report as Adaptation Fund indicator 2.1.1. No. of staff trained to respond to, and mitigate impacts of, climate-related events.

<sup>86</sup> Gender and Social Inclusion

<sup>87</sup> Ibid

Outputs	Key Milestones and Performance Indicators	Sources of verification
	(conditions and potential), with recommendations for improving current water infrastructure	
Output 2.2: Early water safety interventions e.g. covering of wells and installation of pumps in villages identified	Completion of recommended (refer 2.1 above) improvements to current water infrastructure	Reports
under the assessment	Completion of installation of rainwater harvesting systems in drought vulnerable villages	
	Number of infrastructure improvements by type, island and village supported by the project	
	Number of people (disaggregated by GSI categories) benefitting from early interventions installed by the project	
Output 2.3: Selected villages have water harvesting and supply facilities installed in line with climate change projections	The full work program and performance indicators for this component will be developed in the latter phases of the project.	Reports
	A socioeconomic benefit analysis will be used to assess impact of the interventions delivered by the project and will provide a variety of metrics including  Return on investment	
	<ul> <li>Number of people (disaggregated by GSI categories) benefitting (directly and indirectly) from interventions implemented by the project<sup>88</sup></li> </ul>	
	<ul> <li>Adaptation Fund indicator 5.1: No. and type of natural resource assets created, maintained or improved to withstand conditions resulting from climate variability and change</li> </ul>	
<b>COMPONENT 3: Piloting sanitation appr</b>		
Output 3.1: Analysis of factors influencing behaviour, attitude, constraints and incentives towards sanitation in the outer islands	Completion of sociological island-level surveys on existing sanitation practices, past sanitation interventions, association of sanitation with livelihoods, cultural norms, water and health, and roles and responsibilities of individuals, households, island organisations, government etc in sanitation interventions and identification of behavioural and broader contextual factors contributing to the persistence of poor sanitation practices	Report, briefing notes, log of communications to communities
	Communication of key findings back to island communities	
Output 3.2: Village designed sanitation options developed	Completion of sanitation best practice review	Report, briefing notes, monitoring visit reports,
•	Completion of a sanitation options menu	real time study reports
	Completion of installation of solutions based on the menu. Emerging outcomes will be identified through monitoring visits and possibly a real time evaluative study. Monitoring will focus on:	
	Extent to which facilities have prompted behaviour change related to use	

<sup>&</sup>lt;sup>88</sup> This will include the number of people benefitting from early interventions (see above), GoK training (see above and previous footnotes), training focused on outer island communities (see below) and WASH programs (see below).

Outputs	Key Milestones and Performance Indicators	Sources of verification
	Operation and maintenance	
	Roles and responsibility	
	Self-reported benefits of the new facilities	
	Monitoring of changes in contamination of freshwater lenses	
<b>Output 3.3:</b> WASH programme delivered across all community groups in the outer islands	Establishment of collaborative agreements and plans for strategic partnerships with UNICEF, MWYSA and other organisations or networks to deliver island-level WASH programs	MOUs, implementation plans, reports
	Number of people (disaggregated by GSI categories) benefitting from WASH (led by strategic partners including UNICEF, MYWSA and others to be identified) programs to which the project is contributing <sup>89</sup>	
C4: Strengthening coordination mechan	isms for water resource management at Government, Island and Village level	
Output 4.1: Coordinated water and sanitation-decision-making model for GoK and outer islands	Completion of conceptual model of water and sanitation decision-making based on a structured review of experiences in water and sanitation in Kiribati to map formal and informal governance, social and cultural norms and identify what has worked well less well and why.	Reports, guidance notes, communication products
	Completion of design and testing of gaming exercise based on the conceptual model of water and sanitation decision-making	
	Completion of decision-making framework based on gaming exercises	
	Completion of scenario-planning activities with GoK and other key stakeholders	
	Completion of localisation of the Water Needs Index methodology to the Kribati context	
	Completion of communication and training materials on application of the decision-making framework	
	Completion of communication and training materials on application of the Water Needs Index tool	
	Number of Government of Kiribati staff (disaggregated by GSI categories) trained by the project on application of: the decision-making framework; the water needs index <sup>90</sup>	
	Evaluation (feedback) by trained staff (disaggregated by GSI categories) on the usability of the framework and on the effectiveness of the training to report on Adaptation Fund	

Aggregate into indicator on total number people (disaggregated by GSI categories) benefitting (directly and indirectly) from interventions implemented by the project

90 Aggregate with data from all other training to report as Adaptation Fund indicator 2.1.1. No. of staff trained to respond to, and mitigate impacts of, climate-related

events.

Outputs	Key Milestones and Performance Indicators	Sources of verification
•	Indicator 2.1.2: Capacity of staff to respond to, and mitigate impacts of, climate-related events from targeted institutions increased	
	Emerging implementation issues and outcomes related to the decision-making framework will be identified through monitoring visits and possibly, a real time evaluative study.	
Output 4.2: Drought Response Plans developed and implemented	Completion of reviews on each outer island assessing effectiveness of current drought response plans and lessons learned through their implementation	Review reports, stakeholder consultation reports,
Output 4.3: Water Safety Plans developed and implemented	Completion of stakeholder consultations to review, improve and validate draft drought response plans	Approved drought response, water safety
Output 4.4: Asset Management Plans developed and implemented	Number of people (disaggregated by GSI and other categories as appropriate, e.g. community members, local government etc) trained in implementation of drought response plans <sup>91</sup>	and asset management plans
	Completion of reviews on each outer island assessing current water safety measures and compliance	Communication materials for drought response, water safety and asset management
	Completion of stakeholder consultations to review, improve and validate draft water safety plans	plans
	Number of people (disaggregated by GSI and other categories as appropriate) trained in water safety <sup>92</sup>	
	Number of people (disaggregated GSI and other categories as appropriate) involved in development of implementation planning to operationalise their water safety plan <sup>93</sup>	
	Evaluation (feedback) by outer island community members on the value and effectiveness of the water safety training	
	Completion of reviews on each outer island assessing current asset management	
	Completion by MISE of asset register on each island	
	Completion of new and updating of existing island-level asset management plans	

\_

<sup>&</sup>lt;sup>91</sup> Aggregate into indicator on total number people (disaggregated by sex and other GESI categories) benefitting (directly and indirectly) from interventions implemented by the project

<sup>&</sup>lt;sup>92</sup> Aggregate into indicator on total number people (disaggregated by sex and other GESI categories) benefitting (directly and indirectly) from interventions implemented by the project

<sup>&</sup>lt;sup>93</sup> Aggregate into indicator on total number people (disaggregated by sex and other GESI categories) benefitting (directly and indirectly) from interventions implemented by the project

Outputs	Key Milestones and Performance Indicators	Sources of verification
	Completion of provision of tools and equipment required for water and sanitation asset management	
	Evaluation by participants (island water technicians, other community members etc.) of training on asset management including tool and equipment use <sup>94</sup>	
	Completion of communication materials on water safety, drought response and asset management plans in formats appropriate for community level use	
C5: Facilitating the sustainability of proj	ect outcomes in the outer islands and at the national level (cross cutting)	
Output 5.1: Gender and Social Inclusion	Completion of recruitment of Gender Officer	Gender officer workplan, GSI Action plan
	Updates to Gender and Social Inclusion Action Plan reflect contextual differences between outer islands	versions, engagement plans
Output 5.2: Outer Island engagement and liaison	Completion of establishing relationship with outer island networks	Executed contracts or workplans,
	Completion of outer island engagement plans	island specific engagement plans
Output 5.3: Knowledge management, communication and outreach	Completion of recruitment of Knowledge Management and Outreach Manager	Executed contract or workplan, strategy
	Completion of project-level knowledge management strategy	document, information products
	Number of practical information products made by the project (by type and intended audience)	
	Number of public communications of results and information made by the project (by type and intended audience)	
	Number of Kiribati Outer Island Water Security Project-related reports in local media	
Output 5.4: Effective data management	Completion of water resource data management needs assessment, including comparison of current systems against requirements	Data management agreements with
	Completion of data management plan/roadmap	partners, plans, reports, guidance documents
	Completion of data systems integration	
	Completion of sustainability plan for integrated data system	
	Emerging implementation issues, effectiveness and outcomes related to Component 5 will be identified through monitoring visits and possibly, a real time evaluative study	

<sup>&</sup>lt;sup>94</sup> Aggregate into indicator on total number people (disaggregated by sex and other GESI categories) benefitting (directly and indirectly) from interventions implemented by the project

## **M&E Implementation Plan and Reporting**

The development of the detailed, annual M&E Implementation plan will be the responsibility of the M&E Manager, with the initial plan developed during the scoping phase. The plan will identify the monitoring activities to be conducted each year, including those to be integrated into other program activities, those to be carried out through specific monitoring visits and those requiring real time evaluative studies. The plan will also identify responsibilities for carrying out the responsibilities and the resources required.

The M&E implementation plan and reports for the project should be structured around the key information needs. An indicative reporting format is provided in Annex G.

## F. Alignment of the Project with the AF Results Framework

Demonstrate how the project / programme aligns with the Results Framework of the Adaptation Fund

Project Objective(s) <sup>95</sup>	Project Objective Indicator(s)	Fund Outcome	Fund Outcome Indicator	Grant Amount (USD)
People in targeted villages in outer islands have equitable access to water facilities	Number of households with access to water facilities	Outcome 5: Increased ecosystem resilience in response to climate change and variability induced stress	5.Ecosystem services and natural assets maintained or improved under climate change and variability-induced stress	\$8,397,235 <sup>96</sup>
People in the targeted villages in the outer islands are using the facilities and trained in the maintenance of the facilities	Number of people trained in the use and maintenance of water facilities in the targeted villages	Outcome 2: Strengthened institutional capacity to reduce risks associated with climate- induced socio- economic and environmental losses  Outcome 3: Strengthened awareness and ownership of adaptation and climate risk reduction processes at local level	2.1 No and type of targeted institutions with increased capacity to minimise exposure to climate variability risks  3.2. Modification in behaviour of targeted population	

<sup>&</sup>lt;sup>95</sup> The AF utilized OECD/DAC terminology for its results framework. Project proponents may use different terminology, but the overall principle should still apply

\_

<sup>&</sup>lt;sup>96</sup> The project is not designed to be linear, rather project activities are all connected and integrated to achieve the project objectives. As part of this, community consultations, training, maintenance etc are all integrated across the activities.

Project	Project Outcome	Fund Output	Fund Output	Grant
Outcome(s)	Indicator(s)		Indicator	Amount
Outcome 1: Government of Kiribati and local communities are mainstreaming the use of evidence to inform policy and make decisions to enhance resilience under future climate	No of tools and models developed to guide the decision-making process for water harvesting and supply options	Output 5: Vulnerable physical, natural and social assets strengthened in response to climate change impacts, including variability	5.1: No. and type of natural resource assets created, maintained or improved to withstand conditions resulting from climate variability and change	(USD) \$5,641,230
Outcome 2: Joint decision-making between Government of Kiribati and Island Councils to determine water facilities based on evidence	No of water supply and harvesting facilities implemented using evidence-base	Output 2.1: Strengthened capacity of national and regional centres and networks to respond rapidly to extreme weather events	2.1.2: Capacity of staff to respond to, and mitigate impacts of, climate-related events from targeted institutions increased	\$1,412,400
		Output 3: Targeted population groups participating in adaptation and risk reduction awareness activities	3.1.2 No. of news outlets in the local press and media that have covered the topic	
Outcome 3: Practices of the Government of Kiribati and outer island communities are consistent with the protection and sustainable and equitable use of water	No of outer islands implementing Drought Response Plans, Water Safety Plans and Asset Management Plans	Output 2.1: Strengthened capacity of national and regional centres and networks to respond rapidly to extreme weather events	2.1.1. No. of staff trained to respond to, and mitigate impacts of, climate-related events  2.1.2: Capacity of staff to respond to, and mitigate impacts of, climate-related events from targeted institutions increased	\$961,710
Outcome 4: Village- led culturally appropriate sanitation facilities are in use in targeted sites	WASH Programme implemented in target outer islands	Output 3: Targeted population groups participating in adaptation and risk reduction awareness activities	3.1.2 No. of news outlets in the local press and media that have covered the topic	\$381,895

# **G. Project Budget**

COMPONENT	оитрит	OUTCOME	Year 1 (USD)	Year 2 (USD)	Year 3 (USD)	Year 4 (USD)	Year 5 (USD)	Total Budget (per output)	Total Budget (per outcome)
	1.1. Sea level rise and coastal hazard assessments developed to inform impacts on groundwater supply, infrastructure design and planning	Outcome 1: Government of Kiribati and local communities are mainstreaming the use of evidence to inform policy and make decisions	255,880.00	209,040.00	197,870.00	147,235.00		810,025.00	
Component 1:	1.2. Assessment of climate change impacts on future water security	to enhance resilience under future climate	156,670.00	230,725.00	211,455.00	152,080.00		750,930.00	
Establishing the evidence- base for water and	Hydrological measurement, monitoring and risk assessment developed for outer islands		331,710.00	247,830.00	194,375.00	97,925.00		871,840.00	3,748,680.00
sanitation interventions at the island and village level	Coordinated and low-cost water quality monitoring system implemented in the outer islands		140,035.00	186,290.00	110,350.00	6,950.00		443,625.00	
10101	1.5. Collation of the evidence and analysis of the options		137,315.00	139,990.00	143,310.00	29,965.00		450,580.00	
	1.6. Strengthened weather and climate services		384,385.00	12,765.00	12,765.00	11,765.00		421,680.00	
Total Outcome Budget			1,405,995.00	1,026,640.00	870,125.00	445,920.00		3,748,680.00	3,748,680.00
Component 2: Water harvesting and	Assessment of current water and sanitation infrastructure     Early water safety interventions e.g. covering of wells and installation of pumps in identified villages under the assessment	Outcome 1: Government of Kiribati and local communities are mainstreaming the use of evidence to inform policy and make decisions to enhance resilience under future climate	333,410.00	254,675.00	33,275.00	33,275.00	16,680.00	671,315.00	1,892,550.00
supply systems in the outer islands	2.3. Selected villages have water harvesting and supply facilities installed in line with climate change projections	Outcome 2: Joint decision-making between Government of Kiribati and Island Councils to determine water facilities based on evidence	-	3,675.00	516,215.00	368,395.00		888,285.00	1,892,550.00
	2.4. Socio-economic benefit analysis	Island Councils to determine water facilities based on evidence	55,210.00	83,635.00	84,460.00	109,645.00	-	332,950.00	
Total Outcome Budget			388,620.00	341,985.00	633,950.00	511,315.00	16,680.00	1,892,550.00	1,892,550.00
Component 3:	Analysis of factors influencing behaviour, attitude, constraints and incentives towards sanitation in the outer islands		-	45,580.00	1	-		45,580.00	
Piloting sanitation approaches in the outer islands	3.2. Village designed sanitation options developed	Outcome 4: Village-led, culturally appropriate sanitation facilities are in use in the targeted sites	-	75,105.00	68,355.00	27,015.00		170,475.00	381,895.00
isiailus	3.3. WASH programme delivered across all community groups in the outer islan		41,800.00	41,800.00	41,800.00	40,440.00		165,840.00	
Total Outcome Budget			41,800.00	162,485.00	110,155.00	67,455.00	-	381,895.00	381,895.00
Component 4:	4.1. Coordinated water and sanitation decision-making model for Government of Kiribati and outer islands	Outcome 2: Joint decision-making between Government of Kiribati and	226,000.00	316,665.00	380,120.00	30,850.00		953,635.00	
Coordinated planning for water resource	4.2. Drought response plans developed and implemented	Island Councils to determine water facilities based on evidence	-	73,735.00	73,735.00	16,435.00		163,905.00	1,412,400.00
management at Government, Island and	4.3. Water safety plans developed and implemented	Outcome 3: Practices of the Government of Kiribati and outer island communities are consistent with the protection and sustainable and	-	73,735.00	73,735.00	16,435.00		163,905.00	1,412,400.00
Village level	4.4. Asset management plans developed and implemented	equitable use of water	-	58,585.00	58,585.00	13,785.00		130,955.00	
Total Outcome Budget			226,000.00	522,720.00	586,175.00	77,505.00	- '	1,412,400.00	1,412,400.00
Component 5: Facilitating the	5.1. Gender and social inclusion embedded across activities and within outer island consultations and trainings	Outcome 3: Practices of the Government of Kiribati and outer island	40,505.00	27,985.00	27,985.00	27,985.00	-	124,460.00	
sustainability of project outcomes into the outer	5.2. Knowledge products developed and utilised by targeted stakeholders	communities are consistent with the protection and sustainable and equitable use of water	152,660.00	141,210.00	151,835.00	182,235.00	15,000.00	642,940.00	961,710.00
islands and at the national level	5.3. Centralised and coordinated data management		93,650.00	39,330.00	34,330.00	27,000.00		194,310.00	
Total Outcome Budget			286,815.00	208,525.00	214,150.00	237,220.00	15,000.00	961,710.00	961,710.00
TOTAL OUTCOME BUDG	ET		2,349,230.00	2,262,355.00	2,414,555.00	1,339,415.00	31,680.00	8,397,235.00	8,397,235.00
Project Management			170,550.00	162,550.00	164,550.00	161,550.00	136,800.00	796,000.00	796,000.00
		TOTAL PROJECT MANAGEMENT BUDGET							796,000.00
	TOTAL PROJECT BUDGET		2.519.780.00	2.424.905.00	2.579.105.00	1.500.965.00	168.480.00	9.193.235.00	9,193,235.00
	TOTAL PROJECT BUDGET		2,519,780.00	2,424,905.00	2,579,105.00	1,500,965.00	168,480.00	9,193,235.00	9,193,235.00

			_	BUJ	DGET BY YEAR		1	TOTAL
ОИТРИТ	ACTIVITY	BUDGET CATEGORY	July 2020 - June 2021	July 2021 - June 2022	July 2022 - June 2023	July 2023 - June 2024	TOTAL BY CATEGORY	ACTIVITY BUDGET
			USD	USD	USD	USD	USD	USD
		Staff - Salary	101,655.00	162,770.00	167,340.00	121,960.00	553,725.00	
		Travel - International (CSIRO)	5,445.00	8,170.00	8,170.00	5,445.00	27,230.00	
		Travel - Local (CSIRO)	2,000.00	3,000.00	3,000.00	2,000.00	10,000.00	
4.0 1 1:		Travel - Local (MISE/KMS Staff)	2,000.00	3,000.00	3,000.00	2,000.00	10,000.00	
.1. Sea level rise and coastal hazard		Travel - Local (KMS Ocean buoys deploy)	3,500.00	7,000.00	7,000.00	7,000.00	24,500.00	
assessments developed to inform  Activity 1.1. Sea level rise, inundation and erosion hazard assessment and island/reef	Field costs (transport, fuel etc)	680.00	1,000.00	1,000.00	680.00	3,360.00		
	Equipment (Ocean Buoys)	58,800.00	-	-	-	58,800.00	810,025.0	
impacts on	morphology data collection	Geo Physical Data	54,500.00				54,500.00	
groundwater supply, infrastructure design and planning	Transportation & Logistics	3,400.00	-	-	-	3,400.00		
	Workshops / Meetings / Forums	800.00	800.00	800.00	800.00	3,200.00		
		Training	15,000.00	15,000.00	-	-	30,000.00	
		Community Consultations	1,700.00	1,700.00	800.00	400.00	4,600.00	
		Other	6,400.00	6,600.00	6,760.00	6,950.00	26,710.00	
	SUB-TO	ΓAL	255,880.00	209,040.00	197,870.00	147,235.00	810,025.00	810,025.0
		Staff - Salary	109,170.00	178,445.00	159,795.00	133,855.00	581,265.00	750,930.00
		Consultant - Local	28,595.00	28,595.00	28,595.00	-	85,785.00	
		Travel - International (CSIRO)	5,445.00	8,170.00	8,170.00	5,445.00	27,230.00	
		Travel - Local (CSIRO)	2,000.00	3,000.00	3,000.00	2,000.00	10,000.00	
1.2. Assessment of	Activity 1.2. Climate change and impacts	Travel - Local (GoK)	1,150.00	1,700.00	1,735.00	1,150.00	5,735.00	
climate change	assessments	Field costs (transport, fuel etc)	680.00	1,000.00	1,000.00	680.00	3,360.00	
impacts on future water security		Workshops / Meetings / Forums	800.00	800.00	800.00	800.00	3,200.00	
water security		Training	800.00	800.00	800.00	800.00	3,200.00	
		Community Consultations	1,635.00	1,635.00	800.00	400.00	4,470.00	
		Other	6,395.00	6,580.00	6,760.00	6,950.00	26,685.00	
	SUB-TO	ΓAL	156,670.00	230,725.00	211,455.00	152,080.00	750,930.00	750,930.0
		Staff - Salary	114,930.00	209,415.00	156,605.00	80,515.00	561,465.00	
		Travel - International (CSIRO)	5,445.00	13,615.00	13,610.00	2,725.00	35,395.00	
		Travel - Local (CSIRO)	4,000.00	6,125.00	6,125.00	3,000.00	19,250.00	
		Travel - Local (GoK)	2,315.00	3,470.00	3,475.00	1,735.00	10,995.00	
1.3. Hydrological	Activity 1.3. Implementing a hydrological	Equipment (Groundwater)	183,830.00	-	-	-	183,830.00	
measurement,	measurement, monitoring and risk assessment	Transportation & Logistics	3,400.00	-	-	-	3,400.00	871,840.0
monitoring and risk assessment	modelling program for the island	Field costs (transport, fuel etc)	1,360.00	2,000.00	2,000.00	1,000.00	6,360.00	5,540.0
developed for outer		Consumables (CSIRO)	6,800.00	3,400.00	3,400.00	-	13,600.00	
islands		Workshops / Meetings / Forums	800.00	800.00	800.00	800.00	3,200.00	
		Training	800.00	800.00	800.00	800.00	3,200.00	
		Community Consultations	1,635.00	1,635.00	800.00	400.00	4,470.00	
<u>[</u>		Other	6,395.00	6,570.00	6,760.00	6,950.00	26,675.00	
	SUB-TO	ΓAL	331,710.00	247,830.00	194,375.00	97,925.00	871,840.00	871,840.0

				BU	DGET BY YEAR			TOTAL
ОИТРИТ	ACTIVITY	BUDGET CATEGORY	July 2020 - June 2021	July 2021 - June 2022	July 2022 - June 2023	July 2023 - June 2024	TOTAL BY CATEGORY	ACTIVITY BUDGET
			USD	USD	USD	USD	USD	USD
		Staff - Salary	74,335.00	76,430.00	78,590.00		229,355.00	
		Travel - International (CSIRO)	5,445.00	5,445.00	5,445.00		16,335.00	
		Travel - Local (CSIRO)	3,000.00	6,130.00	6,130.00		15,260.00	
		Travel - Local (GoK)	3,475.00	6,945.00	6,945.00	-	17,365.00	
		Field costs (transport, fuel etc)	680.00	680.00	680.00	-	2,040.00	
.4. Coordinated and		Equipment (CSIRO)	34,100.00	-	-		34,100.00	
ow cost water quality	Activity 1.4. Implementing a coordinated water	Consumables (CSIRO)	6,800.00	3,400.00	3,400.00		13,600.00	443,625.
monitoring system	ing system quality monitoring framework	Transportation & Logistics	3,400.00	3,400.00	-		6,800.00	443,025.
implemented in the outer islands	Workshops / Meetings / Forums	800.00	800.00	800.00	-	2,400.00		
		Training	800.00	800.00	800.00	-	2,400.00	
		Community Consultations	800.00	800.00	800.00	-	2,400.00	
		Database	-	54,465.00	-		54,465.00	
		Training Manuals / Information	-	20,425.00	-		20,425.00	
		Other	6,400.00	6,570.00	6,760.00	6,950.00	26,680.00	
	SUB-TOTAL		140,035.00	186,290.00	110,350.00	6,950.00	443,625.00	443,625.
		Staff - Salary	102,170.00	126,065.00	129,625.00	22,215.00	380,075.00	
		Travel - International (CSIRO)	2,725.00	2,725.00	2,725.00	-	8,175.00	
		Travel - Local (CSIRO)	1,000.00	3,000.00	3,000.00		7,000.00	
1.5. Collation of the	Activity 1.5. Collating evidence and analysising	Equipment	20,425.00	-	-	-	20,425.00	450 500
vidence and analysis	options for water management	Transportation & Logistics	3,400.00	-	-	-	3,400.00	450,580
of options		Workshops / Meetings / Forums	400.00	400.00	400.00	800.00	2,000.00	
·		Community Consultations	800.00	1,225.00	800.00	-	2,825.00	
		Other	6,395.00	6,575.00	6,760.00	6,950.00	26,680.00	
	SUB-TO	ral.	137,315.00	139,990.00	143,310.00	29,965.00	450,580.00	450,580.
		Travel - Local (KMS)	10,540.00	10,540.00	10,540.00	10,540.00	42,160.00	
		Equipment (Telemetry)	68,085.00	-	•		68,085.00	
		Software	200,560.00	- 1			200,560.00	
1.6. Strengthened weather and climate services	Activity 1.6. Weather and climate services to	Transportation & Logistics	3,400.00	-			3,400.00	421,680.
	strengthen climatic conditions information	Training	1,000.00	1,000.00	1,000.00	-	3,000.00	
		Community Consultations	800.00	1,225.00	1,225.00	1,225.00	4,475.00	
		Other	100,000.00	-			100,000.00	
SUB-TOTAL			384,385.00	12,765.00	12,765.00	11,765.00	421,680.00	421,680.
COMPONENT TOTAL					•			3,748,680.

				BUD	GET BY YEAR				TOTAL
OUTPUT	ACTIVITY	BUDGET CATEGORY	July 2020 - June 2021	July 2021 - June 2022	July 2022 - June 2023	July 2023 - June 2024	July 2024 - December 2024	TOTAL BY CATEGORY	ACTIVITY BUDGET
			USD	USD	USD	USD	USD	USD	USD
		Salary: Technical Coordinator	33,275.00	33,275.00	33,275.00	33,275.00	16,680.00	149,780.00	
		Salary (Outer Island personnel)	20,425.00	20,425.00				40,850.00	
		Salary (Outer Island personnel)	10,210.00	10,210.00				20,420.00	
		Consultant - Local	12,255.00	6,120.00				18,375.00	
		Travel - Local	9,320.00	-				9,320.00	
2.1. Assessment of current water and sanitation infrastructure		Travel - Local	55,925.00	-				55,925.00	
2.2. Early water safety	Activity 2.1: Assessment of current water	Travel - Local	7,355.00	-				7,355.00	
interventions e.g. covering of wells	harvesting and supply systems and implementation of 'early win' interventions	Field costs (transport, fuel)	1,000.00	1,000.00				2,000.00	671,315.00
and installation of pumps in identified villages under the assessment	implementation of early will interventions	Equipment (wells)	56,000.00	56,000.00			1	112,000.00	
		Equipment (rainwater tanks)	94,800.00	94,800.00				189,600.00	
		Workshops / Meetings / Forums	800.00	800.00				1,600.00	
		Government & Community Training	3,400.00	3,400.00				6,800.00	
		Community Consultations	3,675.00	3,675.00				7,350.00	
		Other	24,970.00	24,970.00				49,940.00	
	SUB-TOTAL		333,410.00	254,675.00	33,275.00	33,275.00	16,680.00	671,315.00	671,315.00
		Staff - Salary	-	-	136,170.00	136,170.00	-	272,340.00	
		Travel - Local	-	-	3,000.00	3,540.00	-	6,540.00	
		Travel - Local	-	_	8,850.00	8,850.00	-	17,700.00	
2.3. Selected villages have water	Activity 2.2. Implementation of long-term options	Equipment & Materials	-	-	136,170.00	170,210,00	-	306,380.00	
harvesting and supply facilities	for water harvesting and supply systems in the	Transportation & Logistics	-	_	138,890.00	42,550.00		181,440.00	888,285.00
installed in line with climate	target islands	Government & Community Training	1 -	_	3,400.00	3,400.00		6,800.00	
change projections		Community Consultations	-	3,675.00	2,450.00	3,675.00	-	9,800.00	
3.,		Training Manuals / Information	-	-	20,425.00		-	20,425.00	
		Other	_	_	66.860.00	_	_	66,860.00	
	SUB-TO		-	3,675.00	516,215.00	368,395.00	-	888,285.00	888,285.00
		Staff - Salary	44,780.00	23,020.00	23,665.00	48,660.00		140,125.00	
	Activity 2.3. Determining the sustainability of	Travel - International (CSIRO)	3,235.00	3,235.00	3,235.00	3,235.00		12,940.00	
2.4. Socio-economic benefit analysis	water and sanitation programmes in climate	Real time studies	0,200.00	50.000.00	50,000.00	50.000.00		150.000.00	332,950.00
	change adaptation	Workshops / Meetings / Forums	800.00	800.00	800.00	800.00	i	3.200.00	332,950.00
anaiyoo	· ·	Other	6.395.00	6,580.00	6,760.00	6.950.00	_	26,685.00	
	SUB-TO		55,210.00	83,635.00	84,460.00	109,645.00		332,950.00	332.950.00
COMPONENT TOTAL		, 55,210.00	00,000.00	54,400.00	, 100,040.00	-	002,000.00	,	

ACTIVITY   BUDGET CATEGORY   July 2020   July 2021   July 2022   July 2022   July 2023   July 2023   ATEGORY   BUDGET CATEGORY   BUDGET				1	BU	OGET BY YEAR			TOTAL
Staff - Salary	ОИТРИТ	ACTIVITY	BUDGET CATEGORY	, , ,	- 1	•			ACTIVITY BUDGET
Activity 3.1. Undertake an analysis of cultural fintencing behaviour, attitude, constraints and incentives towards sanitation in the outer islands   Activity 3.1. Undertake an analysis of cultural incentives towards sanitation in the outer islands   Activity 3.1. Undertake an analysis of cultural incentives towards sanitation in the outer islands   Activity 3.1. Undertake an analysis of cultural incentives towards sanitation in the outer islands   Activity 3.1. Undertake an analysis of cultural incentives towards sanitation in the outer islands   Activity 3.1. Undertake an analysis of cultural incentives towards sanitation in the outer islands   Activity 3.1. Undertake an analysis of cultural incentives towards sanitation in the outer islands   Activity 3.1. Undertake an analysis of cultural incentives towards sanitation in the outer islands   Activity 3.1. Undertake an analysis of cultural incentives analysis				USD	USD	USD	USD	USD	USD
3.1. Analysis of factors influencing behaviour, attitude, constraints and incentives towards sanitation in the outer islands  Activity 3.1. Undertake an analysis of cultural norms to identify barriers and constraints relating to sanitation options  **Tarvel (CoRV)**  **Community Consultations**  **Other**  **Tarvel (CoRV)**  **Community Consultations**  **Tarvel (CoRV)**  **Tarvel (CoRV)**  **Comsultant - Local (PMU)**  **Tarvel (Local Consultant)**  **Tarvel (Local Consult			Staff - Salary						
Activity 3.1. Undertake an analysis of cultural norms to identify benefies and constraints and incentives towards sanitation in the outer islands   Professional Services			Consultant - International		30,000.00			30,000.00	
Activity 3.1. Undertake an analysis of cultural norms to identify barriers and constraints relating to sanitation options analysis of cultural sanitation in the outer islands  3.2. Village designed sanitation options developed  Activity 3.2. Identifying, testing and evaluating culturally appropriate sanitation approaches and eveloped  Activity 3.2. Identifying, testing and evaluation options developed  3.3. Wilking a propriate sanitation approaches and eveloped  3.3. Wilking propriate sanitation approaches and eveloped  3.3. Wilking propriate sanitation approaches and approaches and approaches and approaches and inducing long-term changes to behaviours and practices in water, sanitation and hygien  3.3. Wilking programme delevened across all contracting in the outer islands  Activity 3.1. Indertake an analysis of culturally appropriate and evel poped and approaches and approaches and incurrent and appr	3.1 Analysis of factors		Consultant - Local	11				-	
Travel (Consultant)	•	Activity 3.1. Undertake an analysis of cultural	Professional Services					-	
incentives towards sanitation in the outer islands in the outer stands of the outer st		•	Travel (Consultant)		7,000.00			7,000.00	45,580.0
Sub-total   Sub-		relating to sanitation options	Travel (GoK)		3,000.00			3,000.00	
SUB-TOTAL   45,580.00   - 45,580.00     45,580.00     45,580.00     40,000.00     6,000.00	sanitation in the outer		Consumables		680.00			680.00	
Sub-total	islands		Community Consultations	1	4,900.00			4,900.00	
Staff - Salary		Other						-	
Consultant - International   20,000.00   20,000.00   40,000.00   45,000.00   20,000.00   45,000.00   20,000.00   45,000.00   20,000.00		SUB-TOTAL		-	45,580.00		-	45,580.00	45,580.0
Consultant - International   20,000.00   20,000.00   40,000.00   45,000.00   40,000.00   40,000.00   45,000.00   45,000.00   45,000.00   40,000.00   40,000.00   40,000.00   45,000.00   45,000.00   45,000.00   45,000.00   40,000.00			Staff - Salary					_	
3.2. Village designed sanitation options developed   Activity 3.2. Identifying, testing and evaluating culturally appropriate sanitation approaches   Activity approaches   Activity approaches   Activity approaches   Activity approaches   Activity approaches   Activity approaches   Activit					20.000.00	20.000.00		40.000.00	
3.2. Village designed sanitation options developed  Activity 3.2. Identifying, testing and evaluating culturally appropriate sanitation approaches developed  Activity 3.2. Identifying, testing and evaluating culturally appropriate sanitation approaches and continuous developed  Activity 3.2. Identifying, testing and evaluating culturally appropriate sanitation approaches and continuous developed  Activity 3.2. Identifying, testing and evaluating culturally appropriate sanitation approaches and continuous developed  Activity 3.2. Identifying, testing and evaluating culturally appropriate sanitation approaches and continuous developed  Activity 3.2. Identifying, testing and evaluating culturally appropriate sanitation approaches and continuous developed  Activity 3.2. Identifying, testing and evaluating culturally appropriate sanitation approaches and culturally approaches and culturally approaches and culturally appropriate sanitation approaches and culturally approaches and culturally approaches and cu						,	15 000 00		
Activity 3.2. Identifying, testing and evaluating sanitation approaches as a culturally appropriate sanitation approaches developed   Activity 3.2. Identifying, testing and evaluating culturally appropriate sanitation approaches   Activity 3.2. Identifying, testing and evaluating culturally appropriate sanitation approaches   Activity 3.2. Identifying, testing and evaluating culturally appropriate sanitation approaches   Travel (Local Consultant)   3,000.00   3,000.00   3,000.00   9,000.00				1 1	10,000.00	10,000.00	10,000.00	-	
3.2. Village designed sanitation options developed  Activity 3.2. Identifying, testing and evaluating culturally appropriate sanitation approaches developed  Activity 3.2. Identifying, testing and evaluating culturally appropriate sanitation approaches and the service of the				1	7 000 00	7 060 00		14 060 00	170,475.00
3.2. Village designed sanitation options developed  Activity 3.2. Identifying, testing and evaluating culturally appropriate sanitation approaches  Activity 3.2. Identifying, testing and evaluating culturally appropriate sanitation approaches  Activity 3.2. Identifying, testing and evaluating culturally appropriate sanitation approaches  Activity 3.2. Identifying, testing and evaluating culturally appropriate sanitation approaches  Travel - Local (PMU)  Equipment  13,610.00  6,800.00  13,600.00  13,600.00  13,600.00  13,600.00  13,600.00  1,700.00  1,000.00  1,000.00  1,000.00  1,000.00  1,000.00  1,000.00  1,000.00  1,000.00  1,000.00  1,000.00  1,000.00  1,000.00  1,000.00  1				1			3 000 00		
Activity 3.2. Identifying, testing and evaluating culturally appropriate sanitation approaches anitation options developed  Activity 3.2. Identifying, testing and evaluating culturally appropriate sanitation approaches anitation approaches all community groups in the outer islands  Activity 3.3. Implementing approaches anitation and hygiene  Activity 3.3. Implementing approaches aimed at inducing long-term changes to behaviours and practices in water, sanitation and hygiene  Activity 3.3. Implementing approaches aimed at inducing long-term changes to behaviours and practices in water, sanitation and hygiene  Activity 3.3. Implementing approaches aimed at inducing long-term changes to behaviours and practices in water, sanitation and hygiene  Activity 3.3. Implementing approaches aimed at inducing long-term changes to behaviours and practices in water, sanitation and hygiene  Activity 3.3. Implementing approaches aimed at inducing long-term changes to behaviours and practices in water, sanitation and hygiene  Activity 3.3. Implementing approaches aimed at inducing long-term changes to behaviours and practices in water, sanitation and hygiene  Activity 3.3. Implementing approaches aimed at inducing long-term changes to behaviours and practices in water, sanitation and hygiene  Activity 3.3. Implementing approaches aimed at inducing long-term changes to behaviours and practices in water, sanitation and hygiene  Activity 3.3. Implementing approaches aimed at inducing long-term changes to behaviours and practices in water, sanitation and hygiene  Activity 3.3. Implementing approaches aimed at inducing long-term changes to behaviours and practices in water, sanitation and hygiene  Activity 3.3. Implementing approaches aimed at inducing long-term changes to behaviours and practices in water, sanitation and hygiene  Activity 3.3. Implementing approaches aimed at inducing long-term changes to behaviours and practices in water, sanitation and hygiene  Activity 3.3. Implementing approaches aimed at inducing long-term chan					· · · · · · · · · · · · · · · · · · ·			.,	
Sanitation options developed    Culturally appropriate sanitation approaches   Transportation & Logistics   Coffice Supplies   Community training   1,800.00   1,360.00   1,360.00   1,360.00   3,400.00   Community training   1,635.00   1,700.00   1,700.0	3.2. Village designed			<del>                                     </del>			-		
Office Supplies	sanitation options	culturally appropriate sanitation approaches		1			_		
Workshops / Trainings	developed		<u> </u>	1		-	_	-	
Community training			•		1 360 00	1 360 00	680.00	3 400 00	
Community Consultations   2,000.00   2,000.00   2,000.00   6,000.00									
Communication tools / Information   1,700.00   1,700.00   1,700.00   5,100.00				1 1					
Other   -         -         -				1					
SUB-TOTAL   - 75,105.00   68,355.00   27,015.00   170,475.00   1   1   1   1   1   1   1   1   1			Other	1	- 1,1 00.00		- 1,1 00.00	-	
3.3. WASH programme delivered across all community groups in the outer islands  Wash: Travel, costs for WASH    12,660.00   12,660.00   12,660.00   12,660.00   12,600.00   12,000.00		SUB-TO			75 405 00	CO 255 00	27.045.00	470 475 00	170,475.0
3.3. WASH programme delivered across all community groups in the outer islands  Activity 3.3. Implementing approaches aimed at practices in water, sanitation and hygiene  Travel - Local (PMU) 3,000.00 3,000.00 3,000.00 3,000.00 12,000.00 12,000.00 13,610.00 13,610.00 13,610.00 13,610.00 13,610.00 14,000.00 4,000.00 4,000.00 4,000.00 4,000.00 16	<del> </del>		WASH: Traval coats for WASH	40,000,00					-, -
3.3. WASH programme delivered across all community groups in the outer islands  Activity 3.3. Implementing approaches aimed at inducing long-term changes to behaviours and practices in water, sanitation and hygiene  Equipment / Consumables 13,610.00 13,610.00 13,610.00 54,440.00    Transportation & Logistics				<del> </del>		,			
3.3. WASH programme delivered across all community groups in the outer islands  Activity 3.3. Implementing approaches aimed at inducing long-term changes to behaviours and practices in water, sanitation and hygiene  Activity 3.3. Implementing approaches aimed at inducing long-term changes to behaviours and practices in water, sanitation and hygiene  Transportation & Logistics			` ,	-,	-,	.,			
Activity 3.3. Implementing approaches aimed at inducing long-term changes to behaviours and practices in water, sanitation and hygiene outer islands  Activity 3.3. Implementing approaches aimed at inducing long-term changes to behaviours and practices in water, sanitation and hygiene outer islands  Activity 3.3. Implementing approaches aimed at inducing long-term changes to behaviours and practices in water, sanitation and hygiene outer islands  Office Supplies 4,000.00 4,000.00 4,000.00 16,000.00 2,000.00 2,000.00 2,000.00 0 2,000.00 0 0,000.00 0 0,000.00 0 0,000.00 0,000			L · ·	13,010.00	13,010.00		13,010.00	54,440.00	
delivered across all community groups in the outer islands    Morkshops / Meetings / Forums   2,000.00   2,000	3.3 WASH programme	Activity 3.3. Implementing approaches aimed at		4,000,00	4 000 00		4 000 00	16,000,00	
practices in water, sanitation and hygiene outer islands practices in water, sanitation and hygiene outer islands practices in water, sanitation and hygiene outer islands practices in water, sanitation and hygiene Training (WASH training to partners) 1,360.00 1,360.00 1,360.00 - 4,080.00 Community Consultations / Training 2,450.00 2,450.00 2,450.00 2,450.00 9,800.00 Communication tools / Information 2,720.00 2,720.00 2,720.00 10,880.00 Communication tools / Information									165,840.0
Outer islands    Community Consultations / Training	community groups in the	practices in water, sanitation and hygiene				·			
Communication tools / Information   2,720.00   2,720.00   2,720.00   2,720.00   10,880.00					,	,			
Other			<u> </u>	1					
SUPTOTAL				2,720.00	∠,/20.00 -	2,720.00	2,720.00	10,880.00	
41,000.00 41,800.00 40,440.00 105,840.00		SUB-TO		41 900 00	41 900 00	41 900 00	40 440 00	165 940 00	165,840.0
COMPONENT TOTAL 41,800.00 162,485.00 110,155.00 67,455.00 381,895.00	<del> </del>	COMPONENT TOTAL			1				381,895.0

				BUDGET B	Y YEAR			TOTAL
ОИТРИТ	ACTIVITY	BUDGET CATEGORY	July 2020 - June 2021	July 2021 - June 2022	July 2022 - June 2023	July 2023 - June 2024	TOTAL BY CATEGORY	ACTIVITY BUDGET
			USD	USD	USD	USD	USD	USD
		Staff - Salary	124,280.00	157,900.00	328,185.00	18,000.00	628,365.00	
		Consultant - International	53,100.00	89,870.00	-	-	142,970.00	
		Travel - International (CSIRO)	10,890.00	10,890.00	16,340.00	-	38,120.00	
land sanitation decision.		Travel - Local (CSIRO)	7,150.00	12,255.00	9,190.00	-	28,595.00	
		Travel - International (ETH Zurich)	6,800.00	13,610.00	6,800.00	-	27,210.00	
	Activity 4.1. Baseline mapping of decision-	Travel - Local (GoK)	4,000.00	10,410.00	6,945.00	-	21,355.00	953,635
	making practices in previous projects	Materials	3,400.00	6,800.00	-	-	10,200.00	953,635
		Translation	2,725.00	-	-	-	2,725.00	
		Consumables	3,400.00	-	-	-	3,400.00	
		Training	1,000.00	1,000.00	1,000.00	1,000.00	4,000.00	
		Community Consultations	2,860.00	7,350.00	4,900.00	4,900.00	20,010.00	
		Other	6,395.00	6,580.00	6,760.00	6,950.00	26,685.00	
	SUB-TC	TAL	226,000.00	316,665.00	380,120.00	30,850.00	953,635.00	953,635
		Staff - Salary					-	
		Consultant - International		42,500.00	42,500.00		85,000.00	
		Consultant - Local					-	
		Travel (Ministry Staff)		5,200.00	5,200.00	5,200.00	15,600.00	
		Travel (PMU)		5,200.00	5,200.00	5,200.00	15,600.00	
		Travel (Consultant)	-	14,120.00	14,120.00	-	28,240.00	
1.2. Drought response	Activity 4.2: Developing Outer Island Drought Response Plans	Field costs (transport, fuel etc)		1,000.00	1,000.00	1,000.00	3,000.00	163,905
plans developed and	Response Plans	Consumables		680.00	680.00	680.00	2,040.00	
implemented		Office Supplies		-	-	-	-	
		Workshops / Meetings / Forums		1,360.00	1,360.00	680.00	3,400.00	
		Community Training		2,450.00	2,450.00	2,450.00	7,350.00	
		Community Consultations	1	1,225.00	1,225.00	1,225.00	3,675.00	
		Other		-	-	-	-	
	SUB-TOTAL		1			1		163,905

	ACTIVITY	BUDGET CATEGORY		BUDGET E		TOTAL		
OUTPUT			July 2020 - June 2021	July 2021 - June 2022	July 2022 - June 2023	July 2023 - June 2024	TOTAL BY CATEGORY	ACTIVITY BUDGET
			USD	USD	USD	USD	USD	USD
		Staff - Salary					-	
		Consultant - International		42,500.00	42,500.00		85,000.00	163,905.00
		Consultant - Local					-	
		Travel (Ministry Staff)		5,200.00	5,200.00	5,200.00	15,600.00	
		Travel (PMU)		5,200.00	5,200.00	5,200.00	15,600.00	
		Travel (Consultant)	-	14,120.00	14,120.00	-	28,240.00	
4.3. Water safety plans	Activity 4.3: Developing Outer Island Water Safety Plans	Field costs (transport, fuel etc)		1,000.00	1,000.00	1,000.00	3,000.00	
developed and	Safety Flans	Consumables		680.00	680.00	680.00	2,040.00	
implemented		Office Supplies		-	-	-	-	
		Workshops / Meetings / Forums		1,360.00	1,360.00	680.00	3,400.00	
		Community Training		2,450.00	2,450.00	2,450.00	7,350.00	
		Community Consultations		1,225.00	1,225.00	1,225.00	3,675.00	
		Other		-	-	-	-	
	SUB-TO	TAL	-	73,735.00	73,735.00	16,435.00	163,905.00	163,905.00
	Activity 4.4: Developing outer island Asset Management Plans	Staff - Salary	1	1		1	-	
		Consultant - International		30,000.00	30,000.00		60,000.00	
		Consultant - Local					-	
		Travel (Ministry Staff)		5,200.00	5,200.00	5,200.00	15,600.00	
		Travel (PMU)		2,550.00	2,550.00	2,550.00	7,650.00	
4.4. Asset		Travel (Consultant)	-	14,120.00	14,120.00	-	28,240.00	1
management plans		Field costs (transport, fuel etc)		1,000.00	1,000.00	1,000.00	3,000.00	130,955.00
developed and implemented		Consumables		680.00	680.00	680.00	2,040.00	
		Office Supplies		-	-	-	-	
		Workshops / Meetings / Forums		1,360.00	1,360.00	680.00	3,400.00	
		Community Training		2,450.00	2,450.00	2,450.00	7,350.00	
		Community Consultations		1,225.00	1,225.00	1,225.00	3,675.00	
	Other			-	-	-	-	
	SUB-TOTAL		-	58,585.00	58,585.00	13,785.00	130,955.00	130,955.00
	COMPONENT TOTAL							

Component 5: Facilitating	ng the sustainability of project outcomes in	to the outer islands and at the national lev	el							
				BUD	GET BY YEAR					
OUTCOME	ACTIVITY	BUDGET CATEGORY	July 2020 - June 2021	July 2021 - June 2022	July 2022 - June 2023	July 2023 - June 2024	July 2024 - December 2024	TOTAL BUDGET	TOTAL ACTIVITY BUDGET	
			USD	USD	USD	USD	USD	USD	USD	
		Consultant - International	27,000.00	18,000.00	18,000.00	18,000.00	-	81,000.00		
		Travel (Consultant)	5,970.00	5,970.00	5,970.00	5,970.00	-	23,880.00		
5.1. Gender and social	Output 5.1. Gender and social inclusion	Travel (Gender Officer)	2,450.00	2,450.00	2,450.00	2,450.00	-	9,800.00	124,460.00	
inclusion embedded	embedded across activities and within outer	Equipment	2,500.00	-		-	-	2,500.00		
across activities and within	island consultations and trainings	Workshops / Training	1,360.00	340.00	340.00	340.00	-	2,380.00		
outer island consultations		Community Consultations	1,225.00	1,225.00	1,225.00	1,225.00	-	4,900.00		
and trainings		Other	-	ı	-	-	-	-		
	SUB-T	OTAL	40,505.00	27,985.00	27,985.00	27,985.00	-	124,460.00	124,460.00	
		Staff - Salary	29,750.00	30,000.00	30,000.00	30,000.00	15,000.00	134,750.00		
	Activity 5.2. Community engagement, Knowledge Management, Communication and Outreach	Consultant (Communication)	30,000.00	20,000.00	20.000.00	20.000.00	_	90.000.00	1	
		Existing networks	12,255,00	13,275.00	13,900.00	14,300.00	_	53,730.00		
		Consultant - Local (Community Engagement Plan)	9,000.00	-	-	-	-	9,000.00	642,940.00	
!		Travel (Communication Mngr)	2,450.00	2,450.00	2,450.00	2,450.00		9,800.00		
i i		Travel (Consultant - Communication)	5,970.00	5,970.00	5,970.00	5,970.00		23,880.00		
5.2. Knowledge products		Travel (Consultant - OICEP)	1,735.00	1	-	-	-	1,735.00		
developed and utilised by		Equipment	2,500.00					2,500.00		
targeted stakeholders		Office Supplies / Consumables	1,360.00	1,360.00	1,360.00	1,360.00	-	5,440.00		
		Workshops / Training (Tarawa)	1,360.00	680.00	680.00	680.00	-	3,400.00		
!		Training (Outer Islands)	1,225.00	1,225.00	1,225.00	1,225.00	-	4,900.00		
i i		Community Consultations	1,225.00	2,450.00	2,450.00	2,450.00	-	8,575.00		
		Branding, tools, products, publications	30,000.00	40,000.00	50,000.00	80,000.00	-	200,000.00		
1		Annual Forums	23,830.00	23,800.00	23,800.00	23,800.00	-	95,230.00		
	SUB-T	OTAL	152,660.00	141,210.00	151,835.00	182,235.00	15,000.00	642,940.00	642,940.00	
	Activity 5.3. Establishing effective data management mechanisms	Consultant - International	30,000.00	5,000.00	-	-	-	35,000.00		
		Consultant - Local	27,000.00	27,000.00	27,000.00	27,000.00	-	108,000.00		
5.3. Centralised and		Travel (Consultant - International)	5,970.00	5,970.00	5,970.00	-	-	17,910.00	194.310.00	
coordinated data		Data Portal / Database	30,000.00		-	-	-	30,000.00	194,310.00	
management		Workshops / Trainings	680.00	1,360.00	1,360.00	-	-	3,400.00		
ļ l		-	-	-	<u> </u>	-	-			
	SUB-T	OTAL	93,650.00	39,330.00	34,330.00	27,000.00		194,310.00	194,310.00	
	COMPONE	NT TOTAL	286,815.00	208,525.00	214,150.00	237,220.00	15,000.00	961,710.00	961,710.00	

# **Project Management Budget**

Detailed Budget (in US\$)								
Budget Categories	Year 1	Year 2	Year 3	Year 4	Year 5 (6 mths)	Total Budget (per category)	Total Budget (per sub-outcome)	
	USD	USD	USD	USD	USD	USD	USD	
	1							
Project Staff: Project Manager	39,150.00	39,150.00	39,150.00	39,150.00	20,000.00	176,600.00	594,000.00	
Project Staff: Finance Manager	29,800.00	29,800.00	29,800.00	29,800.00	29,800.00	149,000.00		
Project Staff: Project Officer	29,800.00	29,800.00	29,800.00	29,800.00	15,000.00	134,200.00		
Project Staff: M&E Officer	29,800.00	29,800.00	29,800.00	29,800.00	15,000.00	134,200.00		
Sub-Total (Salaries)	128,550.00	128,550.00	128,550.00	128,550.00	79,800.00	594,000.00	594,000.00	
Travel	9,000.00	9,000.00	9,000.00	9,000.00	3,000.00	39,000.00		
Monitoring and Evaluation	-		-	-	50,000.00	50,000.00		
Equipment / Office Supplies	15,000.00	8,000.00	8,000.00	5,000.00	-	36,000.00	202 000 00	
Audit	4,000.00	4,000.00	4,000.00	4,000.00	4,000.00	20,000.00	202,000.00	
Workshops / Forums	4,000.00	3,000.00	3,000.00	-		10,000.00		
Project Steering Committee	10,000.00	10,000.00	12,000.00	15,000.00	-	47,000.00		
Sub-Total (Admin Expenses)	42,000.00	34,000.00	36,000.00	33,000.00	57,000.00	202,000.00	202,000.00	
	170,550.00	162,550.00	164,550.00	161,550.00	136,800.00	796,000.00	796,000.00	

# Implementing Agency Budget

	Description	USD					
1	Project development						
	Developing proposal: Staff costs, travel, field costs, consultations	\$40,000					
2	Implementation and Supervision						
	Project implementation oversight, planning workshops, inception workshop: Staff costs, technical advice, travel, field costs	\$110,000					
	Technical consultants: ESS Advisor, M&E Advisor, technical advice as required	\$167,000					
	Financial oversight, Audits	\$65,920					
	Monitoring, evaluation and reporting	\$40,000					
3	Completion and Evaluation						
	Preparation of project completion report; prepare project closing documents, evaluation	\$50,000					
	Prepare final financial documentation	\$30,000					
4	Reporting						
	Preparation and submission of reporting requirements	\$60,000					
5	IA Corporate Costs						
	Legal costs, internal audit costs, IT and systems costs	\$218,500					
	Total Costs	\$781,420					

## H. Disbursement Schedule

Include a disbursement schedule with time-bound milestones.

	Upon signature of Agreement	One Year after Project Start a)	Year 2b)	Year 3	Year 4 c)	Total
Scheduled date	June 2020	June 2021	June 2022	June 2023	June 2024	
Project Funds	2,519,780.00	2,424,905.00	2,579,105.00	1,500,965.00	168,480.00	9,193,235.00
Implementing Entity Fees	311,500.00	142,500.00	145,000.00	182,420.00		781,420.00
Total	2,831,280	2,567,405	2,724,105	1,683,385	168,480	9,974,655

<sup>&</sup>lt;sup>a)</sup>Use projected start date to approximate first year disbursement

<sup>&</sup>lt;sup>b)</sup>Subsequent dates will follow the year anniversary of project start

## PART IV: ENDORSEMENT BY GOVERNMENT AND CERTIFICATION BY THE IMPLEMENTING ENTITY

## A. Record of endorsement on behalf of the government<sup>1</sup>

The endorsement letter should be attached as an annex to the project/ programme proposal. Please attach the endorsement letter with this template.

Dr Teuea Toatu

Vice President and Minister of Finance and

**Economic Development** 

Republic of Kiribati

Date: December 202019

### B. Implementing Entity certification

I certify that this proposal has been prepared in accordance with guidelines provided by the Adaptation Fund Board, and prevailing National Development and Adaptation Plans i.e. Kiribati 20 Year Vision 2016 - 2036, Kiribati Water Resources Policy 2008, Kiribati National Sanitation Policy 2010, Kiribati Climate Change Policy, Kiribati Integrated Environment Policy 2013, Kiribati Gender Equality and Women's Development Policy 2019 - 2022, and subject to the approval by the Adaptation Fund Board, commit to implementing the project/programme in compliance with the Environmental and Social Policy of the Adaptation Fund and on the understanding that the Implementing Entity will be fully (legally and financially) responsible for the implementation of this project/programme.

Kosi Latu

Director

Secretariat of the Pacific Regional Environment Programme (SPREP)

Date: December 2019

Tel. and email: +685 21929; Email:

kosil@sprep.org

Project Contact Person: Melanie King, Manager - Project Coordination Unit

Tel. And Email: +685 21929 ext 346; Email: melaniek@sprep.org

<sup>&</sup>lt;sup>6</sup> Each Party shall designate and communicate to the secretariat the authority that will endorse on behalf of the national government the projects and programmes proposed by the implementing entities.

## **ANNEXES**

## Annex A. Gender Strategy and Action Plan

## **ENHANCING THE RESILIENCE OF THE OUTER ISLANDS IN KIRIBATI**

## **GENDER STRATEGY AND ACTION PLAN**



**Photo: Kate Walker** 

## TABLE OF CONTENTS

TABLE OF CONTENTS		150
ACRONYMNS		
INTRODUCTION	153	
Country Context		154
Enabling Legal Mechanisms	158	
Women and Girls role in water collection and use	159	
INSTITUTIONAL ARRANGEMENTS	160	
PROJECT BACKGROUND	163	
THE GENDER MAINSTREAMING STRATEGY		164
KEY CONCEPTS OF THE ADAPTATION FUNDS GENE	DER STRATEGY BUILT INTO THIS PROPOSAL	166
GENDER ACTION PLAN	169	
BIBLIOGRAPHY	181	

#### **ACRONYMNS**

#### LIST OF ABBREVIATIONS

ADB Asian Development Bank

AF Adaptation Fund

CEDAW Commission on Elimination of Discrimination Against Women

EE Executing Entities

IE Implementing Entities

IPCC Intergovernmental Panel on Climate Change

GAP Gender Action Plan

KJIP Kiribati Joint Implementation Plan for Climate Change and Disaster Risk Management

KV20 Kiribati 20 Years Development Vision

KIEP Kiribati Integrated Environment Policy

MELAD Ministry of Environment, Lands and Agriculture Development

MIA Ministry of Internal Affairs

MWYSA Ministry of Women, Youth and Social Affairs

MFED Ministry of Finance and Economic Development

NAP National Adaptation Plan

NAPA National Adaptation Program of Action

OB Office TeBeretitenti (Office of the President)

OPG Operating plans guidelines

PWD People with Disabilities

KNAP Kiribati National Adaptation Plan

SPC Secretariat of the Pacific Community

SDG Sustainable Development Goals

UNDP United Nations Development Program

UNICEF United Nations Emergency Fund

WASH Water, Sanitation and Health

#### INTRODUCTION

The overall objective of the project is to strengthen the resilience of 11 outer islands in Kiribati to the impacts of climate change through improved access to sustainable portable water supply as well as improved health and sanitation conditions. The absence of rivers and lakes in Kiribati means that regular and reliable rainfalls are essential to maintain supplies of fresh water for the health and well-being of its citizens. On the small islands of Kiribati, water is sourced primarily from rainwater stored in tanks, and from water well extraction from the small underground freshwater aquifers beneath coral atolls. Climate change, increased water salinity means that there is threat of saltwater intrusion into these underground freshwater aquifers which place atoll populations at risk. Women and men are differently affected by climate change and water access in Kiribati, thus the importance of inclusion of women and other vulnerable groups on any discussions on planned project interventions, training, implementation and monitoring. Interventions that target water access and sanitation in the outer atolls should be preceded by community consultations that are inclusive of women and other vulnerable groups. This is to ensure that interventions are supported by all sectors of the community, there is support for projects being implemented and the benefits are equitable and can be sustained long term through the participation n of all sectors of the community.

With reference to the 1992 Rio Declaration on Environment and Development -Principle 20 on women's "vital role in environmental management and development" and Chapter 24 of Agenda 21 which focus on women's considerable knowledge and experience in managing and conserving natural resources, this project acknowledges the wealth of knowledge of women and experience in using and managing water resources in the outer islands of Kiribati. Women play a key role in the provision, management and use of water for basic household needs, know where to source water from in times of droughts and natural hazards and thus have knowledge of water use that is important to be part of any development plans on water security and access.

The Adaptation Fund's principles-based Gender Policy (GP) and its accompanying Gender Action Plan (GAP), 2 approved in March 2016, aim at mainstreaming gender and ensuring that projects and programmes supported by the Fund provide women and men with an equal opportunity to build resilience, address their differentiated vulnerabilities and increase their capability to adapt to climate change impacts. The project targets equal and improve access to water and sanitation amenities and improved water and sanitation also mean improved health and living conditions and welfare for all sectors of the population. Long term access to water and proper sanitation facilities will build the resilience of the community including women and other vulnerable groups.

The gender mainstreaming strategy builds on the existing gender policies and actions plans of other climate funds. The Gender Strategy and Action Plan systematically integrates key principles in the AF ESP including access and equity, marginalized and vulnerable groups, and human rights & expends the principle 5 of gender equality and women's empowerment. The Gender Strategy and Action Plan is part of the Social safeguards for the project that ensures long term sustainability and accountability and ensures long term resilience for the people.

Enabling mechanisms to ensure gender integration and consideration into the project is already in existence with gender integrated into key government strategies National Adaptation Programme of Action (NAPA) and the Plan on Climate Change and Disaster Risk Management (KJIP) in 2014 which had identified gender inclusion as a key principle that should be integrated into all strategies and actions of the plan There has been continuous progress on gender mainstreaming work in Kiribati through the inclusion of gender strategies in the NAP with specific gender inclusive approaches identified, the National Gender Policy which sets the platform for gender inclusive work and work on gender mainstreaming undertaken by other projects like the UNICEF WASH project which had engaged women and men in different areas with the target of providing equal opportunities and services to women, men and other vulnerable groups.

## **Country Context**

The population of Kiribati is at 110,136 at 2017 and 51% of the population are female. 52% of the female population live in the urban areas of Tarawa Gender composition of population in the 11 islands do not differ much with most populations at 50% men and women or vary between 49% for men and 51% for women or the other way around. The majority of the population lives in Tarawa and for most of the outer islands many of their men and younger people have migrated to Tarawa. The high rural-urban migration has resulted in a loss of manpower in outer islands and the pull for younger people to migrate because of the lack of work or income earning opportunities in the islands.

**Table 1: Population of Targeted Outer Islands** 

Island	Male	Female	total	%Male	%Female
Makin	1006	984	1990	51%	49%
Butaritari	1573	1615	3224	49%	51%
Marakei	1387	1412	2779	50%	50%
Abiang	2743	2825	5568	49&	51%
Maiana	998	994	1982	50%	50%
Nonouti	1407	1336	2743	51%	49%
Beru	1026	1025	2051	50%	50%

Niukunau	900	889	1789	50%	50%
Kuria	535	511	1046	51%	49%
Onotoa	730	663	1393	52%	48%
STabiteua	672	634	1306	51%	49%

#### **Gender Status**

22% of total households of Kiribati are female headed and Island Councillors total 142 and 135 are men and 7 women <sup>98</sup>. For employment, Table 2 below shows that agriculture remains the largest employer in Kiribati, followed by public administration, wholesale and retail trade and fisheries. From employment figures from the last Census, 47% of older women are unemployed while 73% of young women are unemployed. Percentage distribution of employed population working in services, aged 15 years and over are 60% for women and 56% for men, while women employed in the cultural industries are 20% women and 16% men for those over 15 years. Percentage of those working in industry is 27% women and 12% men for those 15 years and over, showing certain areas where there is more participation of women than men. There is not much difference in unemployment rate for those over 15 years with 73% for women and 62% for those between the ages of 15 to 25

There is little participation of women in fisheries activities given that most fishing is concentrated in the outer reef and is undertaken by men. There are more women than men employed in the Education, Health, Handicrafts, hotels and restaurants and personal services sectors and these are usually regarded traditional areas of women participation. For these employment figures most participation of women and men in the outer islands is in Agriculture, Fisheries and handicrafts.

Complementary data from the Kiribati Provident Fund (KPF) on contributors to the KPF system show that the number of private sector contributors has increased from 2,130 in June 2010 to 3,982 in June 2016, which depicts a rise of 87 per cent. The number of contributors from the public sector however rose from 6,789 in 2010 to 6,917 in 2016. This data is not segregated thus there is no clear indication of gender participation in the private sector.

.

<sup>&</sup>lt;sup>98</sup> Kiribati Gender Statistics Abstract 2017, National Statistics Office, Ministry of Finance & Economics, Kiribati

Table 2. 2015 Census Data on Employment in Kiribati<sup>99</sup>

	TOTAL	MEN	WOMEN
Agriculture	4104	2984	1119
Public Administration	3521	2192	1329
Wholesale & Retail	3457	1749	1708
Fisheries	2708	2228	480
Education	1940	595	1345
Transport	1233	908	325
Health	977	289	688
Handicrafts	919	74	845
Hotels and Restaurants	659	263	396
Personal Services	646	245	399

According to the 2014 Kiribati Digest of Education Statistics (Republic of Kiribati, 2014), the country had achieved gender parity in primary education, while in secondary education the number of female students outnumbered the number of males. The Kiribati Statistics Office produced a *Kiribati Gender Statistics Abstract* in 2017 which provided basic sex disaggregated data on employment, health, education and many other parameters. These data sets help provide basic information and sex disaggregated data on gender relations in Kiribati.

<sup>99</sup> Population Census Report. Kiribati National Statistics Office

#### **Cultural Norms**

There exist in Kiribati distinct cultural norms and beliefs which influence women's roles, their time use when compared to men, their involvement in development projects and their ability to be agents of change in climate adaptation. These norms and beliefs determine attitudes and value systems and can either enable or disable women to be part of development. Decision making in the outer islands is still largely made at maneaba<sup>100</sup> meetings which women are not allowed to, however, in some instances traditional barriers to women participation has started to be broken down and these has been possible through education, the work of development partners which mostly require gender inclusion as a social safeguard and the gender awareness work that has been built up through years of working on gender issues.

Women can inherit or own land in i-Kiribati tradition, but they usually still have less access to modern types of resources such as formal credit. The position of a woman in i-Kiribati society is largely defined by her age and marital status. A married woman with children has prestige but her husband holds considerable authority over her, and this has much bearing on the freedom she can exercise to take part in activities. There are many restrictions on women's movements to safeguard their reputation, in line with traditional values regarding chastity<sup>101</sup>. No specific regulations or policy disallow women from participation in decision making, community development and trainings that may take place but traditional practices, traditional gender roles and societal acceptance of roles of men and women in communities had hindered progress.

The Adaptation Fund supports women, youth and other vulnerable groups as positive change agents with deep knowledge of adaptation and relevant food, water or energy systems which are at the forefront of climate change and by actively addressing the disproportionally higher vulnerability of women, youths and other vulnerable groups to climate change impacts and natural disasters due to persisting gender inequalities. Anecdotal evidence from project staff and government executives has indicated that women in Kiribati play a pivotal role in driving a number of progressive initiatives. Examples of this include the significant work carried out during KAP III to improve community and beach cleanliness, as well as WASH initiatives spearheaded by Mother Communities comprised primarily of women. Women have been instrumental in both supporting these initiatives and ensuring a degree of activity continuation. Important decision-making roles that women play in Kiribati communities and in Government ranks and the private sector is currently unrecognized / undocumented. 102 Youths have also been actively involved in community and national campaigns and advocacy work on climate change and can be mobilized to be active agents of change on climate change.

Entry points that support gender mainstreaming can be varied and should be diversified to ensure inclusion of social structures and expectations within an outer island. In Kuria for example, the team presented on project to the elders in the maneaba over dinner, thus indicating an entry point which can be used to raise gender issues. In Maiana, cultural practices of elder men's meetings were

<sup>&</sup>lt;sup>100</sup> Meetings held in traditional houses called the maneaba

<sup>&</sup>lt;sup>101</sup> SPC, 2014

<sup>&</sup>lt;sup>102</sup> FP091: South Tarawa Water Supply Project, GCF ADB Project.

still strictly followed, however, the Mayor and the Island clerk stated that gender issues could be proposed through the Council to the unimwane. These differences in outer islands visited suggest that there is a need to fully understand existing traditional structures and mechanisms and find entry points to ensure gender mainstreaming into interventions.

#### **ENABLING LEGAL MECHANISMS**

The United Nations Framework Convention on Climate Change (UNFCCC) Article 2 recognizes the "anthropogenic interference" – meaning the interference of both men and women -- within the climate system and over the past 15 years, a number of UNFCCC decisions have addressed the gender dimensions of climate change<sup>103</sup>. Kiribati ratified CEDAW- the Convention on Elimination on Discrimination Against Women in March, 2004 and in 2014 the Family Peace Act (Te Rau N TeMweenga) was passed in Parliament and the penal code amended so that domestic violence is a crime.

Parties to the United Nations Framework Convention on Climate Change also committed to integrating gender in responses to climate change, among which the National Adaptation Plan (NAP) process is a key opportunity. The 2015 Paris Agreement refers to gender-responsive approaches, as well as to the goals of gender equality and empowerment of women<sup>104</sup>. It recognizes that climate Gender equality is also included in the Sustainable Development Goals (SDGs), as both a stand-alone goal and an issue across a number of other goals to be reached by 2030.

Interventions proposed under this project will be gender inclusive, recognizing that adaptation efforts will not be effective or sustainable if they do not take gender considerations into account (Dekens, 2017).

Kiribati has put in place legislations and policies to meet and monitor the implementation and reporting of its obligations under ratified international conventions, including the 1948 Universal Declaration of Human Rights and the 1979 CEDAW. In 2010, the Cancun Agreements in decision 1/CP.16 underscored that gender equality and the effective participation of women are important for long-term cooperative action on all aspects of climate change.

Legal mechanisms to support the implementation of gender considerations in Climate Change Adaptation work exist under the inclusion of gender equality in the Constitution of the country. In the Kiribati 20-year Vision development Plan (KV20)<sup>105</sup>, under the governance Section 3, the government clearly outlines a strong commitment to addressing gender inequality.

https://unfccc.int/files/bodies/election\_and\_membership/application/pdf/cop18\_gender\_balance.pdf.

158

<sup>103</sup> UNFCCC, Decision 1/CP.16; http://unfccc.int/resource/docs/2010/cop16/eng/07a01.pdf#page=2UNGA (1992), Report of the United Nations Conference on Environment and Development

<sup>&</sup>lt;sup>104</sup> UNFCCC, Decision 13/CP.18;

<sup>&</sup>lt;sup>105</sup> Kiribati 20 years Development Plan

The Gender Policy for Kiribati has been endorsed in Cabinet in February 2019 and Kiribati has developed the National Adaptation Plan (NAP) document and the Joint Implementation Plan on Climate Change and Disaster Risk Management (KJIP) in 2014 which had identified gender inclusion as a key principle that should be integrated into all strategies and actions of the plan. The existence of these policies provides the basis for gender mainstreaming as required under the Adaptation Fund. To strengthen gender considerations in the revision of the KJIP, the NAP Global Network collaborated with the Office of the President and held stakeholder consultations in the capital, South Tarawa, in August 2017.

#### WOMEN AND GIRLS ROLE IN WATER COLLECTION AND USE

Gender plays a significant role in the interaction with water and the impact of waterborne disease. Women 's roles in water and sanitation include water collection from wells and communal rainwater harvesting systems, responsibility for household hygiene and sanitation, decision making on use of household resources and care for household members whose illnesses are a result of waterborne diseases such as diarrhoea. In addition, women mobilize communities and disseminate information on the impacts of poor water and sanitation attitudes and practices, management and monitoring of water collection, distribution and use and the impact of ensuring that the household has safe water affects women's time and options for income generating and other activities. Of particular interest is the report on the South Tarawa Water Project that 11% of women report managing the household resources, compared to 6% of men, 21% of women and 16% of men report a main role in general housework, with 9% of men reporting fetching water as a main role, as compared to 1% of women. The role of men in fetching water is linked to the purchase of rainwater for HH consumption. Males can be seen along the roads in South Tarawa carrying containers of water such as pails or other receptacles. This work is considered heavy work and as such

is undertaken primarily by men. Household wells are generally located within a few feet from the residence so carrying water from the well is not usually an onerous task.

Due to I-Kiribati roles both in carrying water as well as in undertaking general household work, the Gender Equity and Social Inclusion Action Plan (GESIAP) requires that males overall be adequately represented in project orientation and public awareness sessions. In this case the shifting gender roles is evident thus the proposal to have men in the Gender inclusion plan to take account of new emerging gender roles.

#### Gender based violence

There is a high incidence of violence against women and girls in Kiribati. The 2010 Kiribati Family Health and Support Study: A study on violence against women and children (SPC 2010) found that 68% of women (2 in 3) between the ages of 15 and 49 years who have ever entered into relationships have reported experiencing physical or sexual violence, or both, by an intimate partner, a very serious cause for concern. This level of prevalence is among the highest in the world. Physical violence was more common than sexual violence, although there was also significant overlap between these two forms of violence. The Government of Kiribati has in

159

<sup>&</sup>lt;sup>106</sup> GCF documentation, 2019. South Tarawa Water Supply Project, ADB

place a policy "Ending Violence Against Women (EVAW)" supported by a Cabinet endorsed National Action Plan for i	mplementing
the policy for 2011-2021. In December 2013, Parliament unanimously passed the Family Safety Bill criminalizing dom	nestic violence.9

## **INSTITUTIONAL ARRANGEMENTS**

Mapping of stakeholders helps to identify institutional arrangements and how and where to ensure the equitable representation of
women. Identifying institutional arrangements also assist in implementation of the Gender Action Plan as stakeholders' roles and
responsibilities can be ensured in the gender inclusion.

Organization	Role	Roles in Adaptation work

<sup>&</sup>lt;sup>9</sup>SPC, 2010. Kiribati Family Health and Support Study. A study on violence against women and children.

Island Representatives	AiaMwaeaAinen Kiribati (AMAK) was established as a non-government organization in 1982 to serve as an umbrella organization for the various church affiliated women's organizations.	Work with women organizations in Kiribati including Outer Islands	The Umbrella Organization for Women has membership from all outer islands and can be instrumental in mobilizing of women for training and for other activities.
	Women's Church Groups	The two major church groups- have women associations in almost all atolls	The church groups can be platforms for women only discussions and information dissemination to community members.
	Women Groups in outer islands	All atolls have women groups and associations and have their reach into all outer islands.	These women organizations provide the support to members and could be instrumental in spearheading interventions that are especially targeted to women.
	Island Women Association		
	MIA	Work in close association with all Island Councils	Have Island officers who work with community groups.
	MWYSA	Women Interest Officer in outer islands	Can be the liaison person for all gender interventions, and can be part of gender trainings and monitoring, reporting.
	Youth Associations	Most outer islands have youth groups and associations who are beneficiaries and will be relied on to implement some of the activities to be done.	Will be part of the Implementing of projects and should be part of training on maintenance, data collection, monitoring.
	Island Councils- Local government.	The Councils are the Local Government in outer islands and Representatives of the National Government.	Will be responsible for most of the work to be done in the outer islands- working with community groups and external stakeholders.
	Unimwane- Council of Elders	Decision making body in all outer islands.	Can be instrumental in supporting work that needs to be done at the community level.

National Government	Ministry of Infrastructure and Sustainable Energy	The Executing Entity for the proposed project and the Ministry in charge of the management and distribution of water resources with a Water Technical present on each outer island.	Key ministry in implementation and the inclusion on gender considerations in projects.
	Ministry of Women, Youth and Social Affairs	Coordinates efforts to engage and empower women and youth with representatives in each of the outer islands.	Coordinate women groups in the 3 islands. Part of IE with responsibility for gender training in government.
	Ministry of Health	Work on sanitation interventions	Technical expertise on sanitation
	Department of Environment MELAD- Ministry of Environment, Land and Agricultural Development / Lands Department	Monitoring oversight relating to chemical composition and bacteria and water quality respectively	Will have information and expertise in water quality work in Tarawa and outer islands.
	Climate Finance Unit	Looks after all climate financed projects	Provide government contribution on project proposals and projects approved for implementation.
	Office of the President	Climate Change Unit – that oversee Implementation of Climate related projects	Policies that support any work on climate change and political support for climate change work.
	National Statistics Office	Data collection and statistical information	Could assist with data analysis and data management.
	Ministry of Public Works and Utilities	Monitoring water reserves	Monitor water reserves thus have good knowledge of water resources
	Ministry of Internal Affairs / Local Government Division	Coordinates local government representation and consultations on outer islands through Island Councils	Gender inclusion at the island level will depend on discussions with this Ministry.
NGOs	NGOs	Different NGOs- FSPI, etc work at community level in Outer Islands	Can be partners in community gender awareness training.

Developme	ent Partners	Other Development Partners	Development Partners already	Can be partners in community training- on
		UNICEF, ADB, SPC, etc.	have existing projects in	Sanitation and water use and management.
			different areas in different	
			parts of Kiribati.	

#### PROJECT BACKGROUND

The proposed project is intended to strengthen the resilience of 11 Outer Islands in Kiribati to the impacts of climate change through improved access to sustainable portable water supply as well as improved health and sanitation conditions. The access to sustainable water supply and associated improvement in health and sanitation condition is planned to include all sectors of the communities specifically ensuring the inclusion of women, youth and other vulnerable groups. Social benefits particularly to vulnerable communities, including gender considerations will be ensured and at the same time there will be mitigation of negative impacts, in compliance with the Gender Policy of the Adaptation Fund.

#### **Impacts of the Projects**

Men, women, boys and girls are affected differently by climate change due to culturally established roles such as the gendered division of labour and these differences persist because of societal expectations. Women have largely been seen and treated as subordinates to men and have no role in decision making both at household and at community level. Where the unimwane <sup>107</sup>system of leadership is strong. Maneaba<sup>108</sup> meetings exclude women, thus women are not part of the decision-making process of communities.

Capacity building and training of women and having women and youth and other vulnerable people participate in technical component of the project can change prevailing perceptions of women's roles and what they can do. Gender targeted interventions and activities and gender responsive approaches go beyond sensitivity to gender differences—they actively seek to promote gender equality (WHO, 2009; CARE & International Centre for Research on Women [ICRW], 2007). This often involves specific actions to empower women in their households and communities as well as broader policy and planning processes (Burns & Lee, 2015). Proposed Inclusion of women in training and skill building mean that women will enter into spaces they had not worked in before thus the breaking down of cultural barriers that will in the long-term help empower women to be part of mainstream development. Increased salinity of fresh water sources mean search for water sources by men and fetching water from long distances for household purposes. Women, in women headed households, will also have to search for water sources with increased saltwater intrusion into fresh water sources. At the same time, contamination of available water sources because of open defecation mean that there will be increased water borne diseases and increased women's burden in caring foe households. Women's daily household

<sup>107</sup> Unimwane system of leadership include all men over 50 and this is the traditional decision-making body in all communities.

<sup>&</sup>lt;sup>108</sup> Maneaba meetings are meetings held in the traditional meeting house called the maneaba.

chores and domestic duties mean that saltwater intrusion into water sources because of climate change mean double burdens, of the hardship of fetching water for immediate household needs, and looking for alternative sources of water to get water from. For women, water for cooking, drinking and for washing and cleaning are their responsibility. As caregivers in the families, women need water for children and the elderly, thus their interest will be in ensuring safe and accessible water. Through this project women's double or triple burden of doing household work, meeting community obligations and ensuring supply of fresh water for cooking, washing and drinking will be eased. The proposal is designed to be scaled up to other islands and villages.

The long impact of accessible and sustainable water supply is the improvement of general sanitation levels of households and there is lesser water borne diseases and lesser effort by women to maintain the health of family members and lesser time attending to sick people. It will also mean healthier families and lesser incidences of water borne diseases.

The ability of the Ministry of Women, MIA, women's networks and gender and women's rights advocacy organizations, local women's cooperatives and community-based organizations, to scale up and expand work on gender equality to other outer islands can help ensure gender requirements are inbuilt into the program implementation plans. IE under the Adaptation Fund is expected to be able to implement gender inclusive trainings and capacity building and this require capacity building for IE at the government level. Modes of communication used and media used for information sharing and outreach to both men and women should take into account that there are gender differences in access to information technology. Different media outlets and various media forms could be used to ensure understanding of issues and awareness of adaptation strategies.

Improved media forms and communication strategies will impact women and vulnerable groups positively and empower women by building their knowledge thus the ability to be part of the discussions and planning, implementation and monitoring of the planned adaptation interventions.

#### THE GENDER MAINSTREAMING STRATEGY

## **Objectives**

Develop a plan of action that identifies opportunities and entry points for mainstreaming gender into all interventions and activities undertaken.

The Gender mainstreaming strategy includes the following strategies and interventions;

Key strategies for promoting gender equity and social inclusion through the project will be through capacity building and institutional development, facilitating gender analysis of issues and women's participation and capturing and reporting on gender outcomes. The Gender Action Plan (GAP) addresses potential gender inequality risks, and promotes women, youths and vulnerable groups<sup>109</sup> as project beneficiaries through provision of targets for female participation in community discussions/consultations on the design and implementation of water supply improvements; female participation in implementation and monitoring Activities that ensure gender considerations, gender inclusive approaches and processes are used, and gender responsive interventions are developed Gender-sensitive and social inclusive approaches are important factors in adaptation to ensure effective and sustainable interventions.

Women have experience, expertise, perspectives and capacities, as men do, which contribute to community resilience. Women's often deep understanding of their immediate environment, their experience in managing natural resources water use and other resources, their involvement in planning and implementation of projects will make them valuable decision makers.

There is sufficient human, financial and technical capacity to do the work. Government IE has to be trained and capacity enhanced to be able to implement gender inclusive interventions, to conduct gender analysis and identify entry points and opportunities for gender mainstreaming

The IE to consult with stakeholders throughout all stages of the project/programme cycle in a gender responsive way and there has to be gender and social inclusion at IE and all other levels.

Gender-informed participatory methods are necessary to tackle the key challenge of under-representation of either women or men in consultation throughout all stages of the project/program cycle. Facilitating and actively supporting the increased participation of women as important stakeholder's guarantees the inclusion of their often-overlooked needs, concerns and abilities in project/programme planning, implementation and monitoring and evaluation.

Strengthening national and island-wide water resource, health, and hygiene and sanitation response action and providing equal opportunity for women and men to build resilience mechanisms, to address their differentiated vulnerability, and increase their capability to adapt to climate change impacts.

Other project related capacity building activities; employment of females for project related infrastructure; training on GAP implementation and gender awareness to be carried out for all Project Management Units (PMU), IE and partners. Initial community consultation/information sessions funded and implemented under the GAP will present all engineering, social and environmental design features of the proposed Project components, including the installation of tanks and water pumps. Based upon the gender analysis completed during the project preparation phase specific involvement recognizes the differences between labour, knowledge, needs, and priorities of men and women.

Gender mainstreaming will ensure maximizing the potential of women and youths and vulnerable groups as active agents of change and drivers of climate-resilient development. Women play a critical role in responding to climate change through, among other things, their essential skills and knowledge in natural resource management.

Inclusion of gender considerations will be at government and community level to be in line with the Adaptation Fund requirements that IEs as implementing partners of the Fund under the Operational Policies and Guidelines (OPG) to screen for gender

\_

<sup>&</sup>lt;sup>109</sup> Vulnerable groups include people with disabilities (PWDs), elderly, children (boys and girls)

responsiveness at various stages of the project/programme design and preparation, appraisal and monitoring process (Adaptation Fund Board, 2017).

Key strategies for promoting gender equity through the project will be through collection of sex-disaggregated data, baseline information collection, capacity building and institutional development, facilitating gender analysis of issues and women's participation, and meeting activities as specified under the gender action plan. This adaptation project will integrate gender considerations in the project indicators, targets and activities and facilitate women, youth and PWDs participation in areas where women and other vulnerable groups are underrepresented.

The time and location of consultation meetings is crucial. Women and men might be only available at certain and differing times. The location for meetings should be easy to reach and comfortable for both men and women, some meeting locations might undermine women's participation because they may not be culturally appropriate, or women may not be allowed to stay in a public place<sup>110</sup>

Facilitating and actively supporting the increased participation of women through targeted community trainings on water and sanitation, proposed adaptation strategies and in specific maintenance and support work for provision of water supply will guarantees the inclusion of their often-overlooked needs, concerns and abilities.

Inclusion of women, youth and other vulnerable groups in training on monitoring and data collection will ensure a more holistic information base and inclusive monitoring process.

Women's Empowerment and expansion of agency throughout women's lives especially through participation in the different stages of the project will increase women's sense of self-worth, women's right to determine choices and women's right to have access to opportunities and resources.

# KEY CONCEPTS OF THE ADAPTATION FUNDS GENDER STRATEGY BUILT INTO THIS PROPOSAL

Adaptation Funds Concepts	Mainstreamed into Proposal
Gender meaning social attributes and opportunities associated with being male & female and the relationships between women and men; context/time-specific and changeable	These social attributes are significant given the strong cultural practices that do not favour women's inclusion in decision making processes that hinders women participation in meeting places and puts women at a disadvantage in development projects in Kiribati. Entry points to ensure that these cultural and social attributes are addressed have been identified. Participation of women in projects includes ensuring that female and male relationships are managed through targeted training and gender awareness.

\_\_

<sup>&</sup>lt;sup>110</sup> Adaptation Fund, 2017

Gender Equality: equal rights, responsibilities and opportunities and access of women and men; equal consideration of their respective interests, needs and priorities. Is also including the rights of PWD, youths and children and other vulnerable groups. Not a woman's issue but concern and fully engage men as well as women.	In the case of Kiribati, this means the full inclusion of all other vulnerable groups in interventions and planned activities to be undertaken with gender considerations which include men and women issues.  What does equal rights mean for women and men when ownership of land and access to resources is not equal and is embedded in cultural rights and ownership- community approach and participatory tools used to include women and other groups to address differences in ownership and access.  Equal consideration of men and women respective interests, needs and priorities mean that all proposed activities to be seen through a gender lens and any risks or unnecessary burden on women/men to be managed before project implementation starts.
	Equal consideration of women and men's respective interests, needs and priorities mean that livelihood sources and roles of men and women have been identified, existing mechanisms for inclusion of women considered and time use surveys exercises done to ensure that priorities and existing activities of men and women are taken into account.
Gender Equity: process of being fair to men and women	Gender equity and social inclusion have been ensured through balanced participation at meetings, gender awareness training and workshops.  Resource allocation to women and youth activities and their participation in planned interventions will ensure equity.
Gender Mainstreaming: a globally accepted strategy for making the experiences and concerns of women and men an integral part of the design, implementations, monitoring and evaluation of policies & programmes	Concerns and experiences of women are an integral part of the design and have been included in the implementation interventions and monitoring and evaluation of programs. The government of Kiribati has a Gender Policy and has mainstreamed gender into the Kiribati National Adaptation Process and other Climate related processes indicating that Gender mainstreaming has already been undertaken through other projects.
Gender responsive: consideration of gender norms, roles and relations and to addressing inequality generated by unequal norms, roles and relations through changes within a given social setting through remedial action	Gender roles and norms have existed for generations thus the existence of inequities and the slow change in women status. Thus, the need for gender responsive interventions and actions at all levels that address inequalities to ensure change in behaviour and expectations.
Gender sensitive: similar to gender responsive but does not necessarily address inequality generated by unequal norms, roles and relations.	Gender responsive approaches meaning that even where inequality is not seen or perceived, there will be gender sensitive approaches to awareness,

	work, training, capacity building, communication and information dissemination.
Women's Empowerment – expansion of agency throughout women's lives, especially via participation and decision-making. It generally refers to differential or pro-active support to increase	Planned interventions and activities will ensure women empowerment at all levels- household, community.
Women's sense of self-worth, women's right to have and determine choices, women's right to have access to opportunities and resources, of women's right to have power to control own lives both within and outside the home and Women's ability to influence the direction of social change to create a more just social and economic order, nationally and internationally.	Through gender mainstreaming strategies women will start to have a sense self-worth, make own decisions, and have the power to control their own lives and facilitate social change.

#### **GENDER ACTION PLAN**

Gender inclusion or mainstreaming is a strategic priority of the Adaptation Fund and all projects and implementing partners shall strive to uphold women's rights as universal human rights and to attain the goal of gender equality and equal treatment of women and men, including equal opportunities for access to Fund resources and services, in all Fund operations through a gender mainstreaming approach. The Project has developed a Gender Action Plan which will be applied in conjunction with this ESMP throughout project design and implementation.

The AF's gender policy has the following objectives:

- i. To ensure that the AF will achieve more effective, sustainable and equitable adaptation outcomes and impacts in a comprehensive manner in both its internal and external procedures;
- ii. To provide women and men with an equal opportunity to build resilience, address their differentiated vulnerabilities, and increase their capacity to adapt to climate change impacts; recognizing the need for targeted efforts in order to ensure women's participation;
- iii. To address and mitigate against assessed potential project/programme risks for women and men in relation to concrete adaptation actions financed by the AF;
- iv. To contribute to addressing the knowledge and data gaps on gender-related vulnerabilities and to accelerate learning about effective gender-equal adaptation measures and strategies; and
- v. To consult with affected women and men actively, considering their experiences, capabilities and knowledge throughout the AF processes.

#### **Overall objective:**

Attain the goal of gender equality, social inclusion and achieving of strategic and practical needs of women and the equal treatment of women and men, including through targeted efforts to ensure participation of both women and men in adaptation actions financed by the Fund. Costs for interventions and activities identified in the Gender Action Plan are built into the project costs. The Gender Action Plan also ensures that there is accountability to gender inclusion through the monitoring of gender impacts.

Gender baseline

As baseline for the gender mainstreaming work, Kiribati has achieved gender parity in education and in many areas of work. In Secondary Education and in some areas of work women have surpassed men in attainment and in employment participation. Gender awareness is medium to high with key Government policies inclusion of gender specific targets that could result in transformative gender changes. Key government policies on climate change (NAPA) and the Plan on Climate Change and Disaster Risk

Management (KJIP) in 2014 which had identified gender inclusion as a key principle that should be integrated into all strategies and actions of the plan. Project impacts under this proposal will involve the active involvement of women in areas of work they had not been previously engaged in. It will mean women working on water management, access and monitoring and participation of women and young people in these activities should demonstrate progression from just being gender aware and included to the gender transformative stage.

#### Gender Tools and Approaches to be used.

The Project will employ participatory engagement tools that will ensure the full participation of all sectors of the community and will ensure that women, youth and vulnerable members of society will be included. Example of a toolkit that can be used is the Gender and Climate Change toolkit. 111 There will be explicit targeting of women heads of households and excluded populations, e.g. PWDs; children (boys & girls) and unemployed youth. Consultations with male and female beneficiaries/stakeholders will be done separately and in mixed groups. In addition, there will be consultations with groups of men and women respectively by other social identities such as age or island origin in order to get gender responsive feedback. In addition, the team doing fieldwork will also include women facilitators to ensure gender responsive interactions. Participatory tools like time use surveys that can identify productive hours of men and women, social and resource mapping which will identify areas of work focus and the different gender roles and the problem tree which will identify the root causes of hindrances to women full inclusion in proposed project interventions will be used to ensure gender inclusive participation. These consultations will also enable the identification of strategic and practical needs of women and how proposed interventions and activities that specifically target gender inclusion can have desired impacts and be sustained in the long term. Culture continue to be a root cause of women inability to be part of decision making and to be included in development discussions, thus gender strategic needs will be met through training of the Council of elders and the community and the training of women and other vulnerable groups to be active players in water supply management and monitoring,

All attempts will be made to have community consultations away from the Maneaba, the traditional meeting house as women, youth and other vulnerable groups will not speak freely in these settings. Meeting times should be at times suitable for women when they are free from household chores so there is more gender equal participation. Have at least 40% participation by women and youth at meetings and have women facilitators where there could be a difference in the participation of women. All gender training and community consultations to be done in close liaison with the Ministry of Women and women associations in each location. Some of the tools to be used will be sourced from existing gender toolkits. The approach used in outer islands will vary from that used in Tarawa as traditional nuances that strongly influence the right for women and other vulnerable groups to speak in the outer islands may not be the same as in Tarawa.

\_

https://www.pacificclimatechange.net/document/pacific-gender-climate-change-toolkit-complete-toolkit

#### **Risks and Management**

The Gender Action Plan outlines strategies and activities plus timelines, deliverables, partners to work with and indicators. There are however, risks that have to be expected and below are a list of risks and possible management strategies.

Risks	Management
The IE may not have the necessary gender expertise to conduct	IE gender focal point to be assessed (and gaps in knowledge
training for other partners or to conduct the gender work as stated in the proposal.	addressed through preparatory workshops/training sessions
There may not be gender focal points appointed in the different	Partners to designate own gender focal point in order to
partners in government.	facilitate the exchange with partners on any gender-specific
	issue
Monitoring, including identifying challenges, barriers and	These gaps and challenges should be addressed and mitigated
constraints to gender responsive implementation	during implementation.
The targeted inclusion of women in all decision-making processes and capacity-building activities (for example through progressive quotas aiming for gender-balance) may face real-time challenges	It is important for the IE to conduct regular project/programme review meetings with the EEs and stakeholders so that adaptive management might be necessary to ensure the sustainability of gender-responsive activities after the project/programme implementation has started.

#### **Table 4: Plan of Activities**

Funding for the gender strategy and action plan is inbuilt into the Project Funding.

Priority Areas,	Stakeholder/partners	Timeline	Deliverable	Indicators	
Objectives &					
Activities					
Priority Area 1: Capacity- building, knowledge sharing and communication. Meets					
Component 4: Strengthening coordination mechanisms for water resource management at Government, Island and Village level					

Capacity building, knowledge sharing, and communication involve the participation of women.	IE and Partners	On-going	40 % of female stakeholders targeted and training to be targeted to age appropriate level, youths and elders.	40% women trained in staff gender training and at least 1 training per site conducted targeting youth and other groups
Enhance the capacity of stakeholders to develop gender-responsive strategies, capacity building and equitable access to information.	Government IE and Island Councils.	At the start of the project	Gender responsive strategies built into interventions developed.	Training of trainers on gender inclusion conducted with IE and with the three island councils. Number of women trained as trainers
Equitable access to knowledge of the project and planned interventions.	Government IE and Project Teams.	On-going	Vigorous consultations on the project to target men, women and other vulnerable groups.	All men and women in communities have equity in information and knowledge about the project.
Communication strategies to take into account differences in access and power by women and men.	IE and Partners	Once implementation starts	Communication tools targeting the different needs of men and women developed.	Improved communication with more than 50% of women and vulnerable groups reached.
Effective gender planning to ensure the participation of men and women in all project interventions and training.	Government partners and NGOs/Women organizations.	Project design phase	All planned project interventions/activities are gender inclusive	Specific outcomes target women inclusion and participation.

Skills building and training in monitoring of water resource and sanitation to include women and other vulnerable groups.	IE and Project Team	Implementation phase ongoing	A gender approach in all training modules & equitable access to awareness raising, knowledge management and monitoring	50% women included in monitoring and other work undertaken.
Collection of sex disaggregated data in all target sites to set gender livelihoods, water reliance baseline.	IE and Partners, NGOs. Councils.	From consultation phase and on-going	Young men and women in communities trained in data collection and monitoring.	Sex disaggregated data available as baseline and to be used for monitoring of project.
Consultations include mixed groups and separate sex/age /status focus group meetings in communities		Consultation phase prior to start of project	Participatory approaches used for all consultations and the women/men only and mixed groups meetings conducted.	All PRA sessions at community level to be in different gender, age and status groupings
Systematic integration of gender sensitive and participatory education, training, public awareness, of information from national to local level.	IE and Council	On-going	Gender sensitization covers all diverse range of stakeholder's women.	Gender sensitization training/ lessons learnt to 150 local stakeholders.
Planned benefits to include women and other minority groups finding employment and	Women NGOs and Ministry of Women	Implementation and mid-term evaluation	Women are employed in the coastal adaptation work.	More than 20% of community members working on the project are women.

being part of the coastal adaptation work.						
Increased participation of women through training of project staff in gender inclusive approaches.	Implementing Agencies	On-going implementation stages Following implementation	Training on gender mainstreaming from National to local level.	Training of trainers undertaken. A Pool of trainers at government level.		
Increased access to water supply and good sanitation amenities	Implementing Agencies	On-going	Access to sustainable and safe water supplies and sanitation amenities	More than 50% of all women headed households have access to safe water.  Women in all households have access to safe water and good, working sanitation facilities.		
Priority Area 2: Gender balance, participation and women's leadership  Component 2: Water harvesting and supply systems in the outer islands						
Balanced representation of men, women and other vulnerable groups in village committees, in trainings conducted on water harvesting	IE and partners	On-going	Gender balanced participation in planning process. Women to be part of all decisionmaking processes related to the project.	40% participation in all committees, in trainings conducted at the community level is by women, youth and other vulnerable groups.		

and supply systems in outer islands,				
Capacity development to Government level / partners	Ministry of Women and Rural Development Ministry.	First 6 months-before implementations	All sectors (IE) have the capacity to integrate gender into their work. Tools developed to assist in gender mainstreaming activities.	Gender Toolkit developed and used.
Water and sanitation infrastructure implemented through consultation and participation of women, men and all sectors of the community.	IE & Partners	1 <sup>st</sup> year of implementation-ongoing	Women equally participate in water infrastructure, and sanitation projects	Equitable participation of men, women, youth and vulnerable groups in water and sanitation infrastructure developments.
Women, men, youth and vulnerable groups in selected villages on selected outer islands are using and maintaining the installed water resource infrastructure	IE, Partners and Island Councils, Women Associations	Implementation stage	Women, youth and minority groups are participating and included in implementation and use of installed water resource infrastructure.	More than 50% of women and vulnerable groups using and maintaining installed water resources infrastructure

Drienity Ang. 2: Consulta	otion and callabarations					
Priority Area 3: Coordination and collaboration:  Component 5: Facilitating the sustainability of project outcomes into the outer islands and at the national level						
Strengthening coordination mechanisms and decision-making through developing and implementing integrated water and sanitation management plans	IE & Councils	First 6 months	Decision making to include all government stakeholders, island partners and Women Organizations.	Coordination mechanism set up includes gender focal points in Implementing Entities and women organizations at the community level.		
Component 1: Establish		or water and sanitation int	erventions at the island a	and village level		
Awareness and capacity building for all IE- inclusion of scientific, cultural and social knowledge	CSIRO/IE	Before finalization of project design/implementation	IE & partners training and awareness on evidence base for water and sanitation intervention	Training on scientific components of the project to include women at IE and community levels done.		
Institutional strengthening in water resource and sanitation responses at Government, Island and Village levelthrough training and capacity building.	Implementing Entities & Partners	On-going	Identifying and training of gender focal points in the different Implementing agencies.	Trainings for Women Organizations conducted in all target sites  40% of staff in IE, partners, women organizations has capacity to conduct and implement gender mainstreaming in project interventions.		

Component 3:_Culturally		ion and means of implement on that can assist other collets, animal pens etc.		Number of gender focal points in the different implementing agencies
Implementation of interventions and activities are gender inclusive and culturally accepted.	IE & Government partners	Implementation phase and on-going	All implementation activities are culturally sensitive.	Women participate through culturally appropriate entry points in management of water quality and in the water safety plan approach
Communication form and take account of the gender differences in access to information. technology.	IE and partners	Project implementation phase.	Technology, non- written forms of communication to be used (radio, interviewers, picture- based leaflets) to reach the most vulnerable women	Gender responsive communication media developed.
Community members need to be involved in the design of solutions  Agreement with the island councils and Unimwanes in the	Unimwane and IE & Partners	Implementation stage	Designing of solutions to include all the relevant stakeholders, i.e. youth groups and women. This will ensure that designs are fit for purpose	All decision-making forums relating to water and sanitation solution have at least 40%

choice of water and sanitation solutions is important, and notions of fairness to be taken important, and notions of fairness to be taken  Labour needs and	Unimwane and IE &	Design and preparation	Gender fairness and	Decisions taken include
inclusion of women to take domestic and other roles into account.	Partners	stage	equity taken into account in design of projects	gender consideration and equity.
	inity-based approach to propriate levels of servi	enable communities to fulce in relation to costs	lly engage in deciding the	eir priorities, weighing
A community-based	IE and Women	Pre- implementation	Inclusion of women	Young women & men
approach to enable communities to fully engage in deciding their priorities, weighing the different options, appropriate levels of service in relation to costs	Associations	stage	does not mean double or triple burdens	included, shift in roles to accommodate women inclusion in the projects evident.
Undertake an analysis of cultural norms to identify barriers and constraints relating to sanitation options	Island Councils and IE	Pre-implementation	Analysis undertaken with gender norms and gender barriers identified,	Entry points to address identified barriers identified.
Community-level collection of qualitative data on existing sanitation practices and how	Ministry of Women, UNICEF, and IE	Pre-implementation	Existing sanitation practices identified, and risks management undertaken, awareness	Risks management strategies identified and tools to address developed

sanitation practices are embedded in cultural, social, economic and geographic contexts						
Continued education and training of communities in the WASH principles	IE & partners, UNICEF	Design phase and pre- implementation and ongoing	TOT on WASH to target community leaders including women.	Team of trainers trained, and work carried out in all sites.		
Engage with broader sectors of the community i.e. women, youth, minority groups - to develop and implement WASH information and awareness trainings.	Ministry of Women &UNICEF	Implementation stage	Women and other groups fully engaged in wash trainings	Balanced number of men and women trainers undertakes education and training in communities.  Behaviour change evident in all three sites.		
•	Priority Area 5: Monitoring and reporting include gender specific indicators.  Component 1: Establish a 'whole-ofisland' approach to monitor water quality. Implementation of a training and mentoring programme					
Monitoring of water quality training undertaken at community level	CSIRO staff/Staff from IE	Implementation stage	Training and mentoring on monitoring at community level	Monitoring training is gender balanced. At least 1 woman monitor in each island.		
Collection of sex disaggregated data	IE & Local community members	At start of project and on-going	Sex disaggregated data on gender water dependence, water use and management	50% of those trained for data collection both in government and at the		

			collected and tabulated.	local level are women & from minority groups.
Specific gender inclusive activities tracked for progress of women.	IE & partners/local community authorities	Implementation and Ongoing	Women progress tracked and changes to gender roles Monitored through indicators	Indicators developed to monitor progress of women.

### **BIBLIOGRAPHY**

Adaptation Fund, 2016. Gender Policy and Action Plan of Adaptation Fund, Adaptation Fund, Washington DC.

Climate Finance Readiness Seminar, July 13, 2p16

Adaptation Fund, 2017. *Guidance Document for Implementing Entities on Compliance with the Adapation Fund Gender Policy*. Adaptation Fund, Washington DC.

Adaptation Fund Board. ADB, 2019. *Gender Assessment, FP091: South Tarawa Water Supply Project. Gender documents for FP091*. Green Climate Fund.

Australian Agency for International Development (AusAID), 2012. AusAID Pacific social protection series: poverty, vulnerability and social protection in the Pacific, Kiribati Country Case Study. AusAID, Canberra.

AusAID, 2012. Kiribati Country Case Study: AusAID Pacific social protection series: poverty, vulnerability and social protection in the Pacific, AusAID, Canberra.

Dekens, J. 2017. Strengthening Gender Considerations in Kiribati's National Adaptation Plan (NAP) Process. Nap Global Network. Government of Kiribati

FAO and UNDP, 2018. Promoting gender-responsive adaptation in the agriculture sectors: Entry points within National Adaptation Plans. FAO, Rome.

Government of Kiribati, 2018. Kiribati Climate Change and Disaster Risk Finance Assessment Draft Report January 2019.

Government of Kiribati. Government of Kiribati. 2014. Kiribati Program Poverty Assessment. Department of Foreign Affairs and

Trade,

Government of the Republic of Kiribati, 2013. *Kiribati Integrated Environment Policy*. Coordinated by Environment and Conservation Division (ECD) of Ministry of Environment, Lands and Agriculture Development (MELAD), Government of Kiribati.

Government of the Republic of Kiribati. (2017). *Kiribati 20-Year Vision 2016–2036. KV20.* Consultation draft. Ministry of Finance. Retrieved from http://www.mfed.gov.ki/sites/default/files/KV20%20VISION.pdf

Government of Kiribati. (2014). Kiribati Joint Implementation Plan for Climate Change and Disaster Risk Management (KJIP) 2014–2023.

Government of Kiribati, 2016. Kiribati Trade Policy Framework 2017-2027. Government of Kiribati

Secretariat of the Pacific Community, 2010. A Study on Violence Against Women and Children in Kiribati, SPC, Noumea.

UNFCCC, Decision 1/CP.16; http://unfccc.int/resource/docs/2010/cop16/eng/07a01.pdf#page=2UNGA (1992), Report of the United Nations Conference on Environment and Development

UNFCCC, Decision 13/CP.18; https://unfccc.int/files/bodies/election and membership/application/pdf/cop18 gender balance.pdf.

UN-Women, UN DESA, UNFCCC Secretariat Expert Group Meeting. 2015. "Implementation of gender-responsive climate action in the context of sustainable development", Co-organised by the United Nations Entity for Gender Equality and the Empowerment of Women(UN-Women), United Nations Department of Economic and Social Affairs (UN DESA) and United Nations Framework Convention on Climate Change Secretariat (UNFCCC).

Various, 2013, *Pacific Gender and Climate Change Toolkit: Tools for Pracititioners*, Accessed https://www.pacificclimatechange.net/sites/default/files/documents/Gender-CC-Toolkit About-the-toolkit.pdf

## Annex B. Key policies and Project linkages

No.	Government Policy <sup>112</sup>				Proje Compon		
1	Kiribati 20 Year Vision 2016 – 2036	Wealth Pilar Peace and Security Pilar Infrastructure Development Pilar Governance Pilar Cross-cutting issues Increase access to safe and reliable water	<b>1</b> ✓	<b>2</b> ✓	3	<b>4</b> ✓	<b>5</b> ✓
3	Kiribati Water Resources Policy 2008	<ul> <li>Increase access to safe and reliable water supplies</li> <li>Achieve sustainable water resource management</li> <li>Improve understanding and monitoring of water resources and their use</li> <li>Improve protection of public freshwater sources</li> <li>Increase community awareness of and participation in the protection, management and conservation of water</li> <li>Improve governance in the water sector</li> <li>Decrease unaccounted for water losses, improve cost recovery and find alternate sources of water</li> </ul>	<b>✓</b>	<b>✓</b>	<b>✓</b>	<b>✓</b>	<b>*</b>
4	Kiribati National Sanitation Policy 2010	<ul> <li>Develop technically appropriate and costeffective sewerage and sanitation options for the urban, peri- urban and rural circumstances of Kiribati</li> <li>Increase coverage and access to effective and reliable sewerage and sanitation systems in South Tarawa, and the Outer Islands.</li> <li>Obtain community support and commitment for appropriate sewerage and sanitation options and sustainable operations</li> <li>Improve understanding of effective sanitation and the benefits to improved community health, natural resources and the environment</li> <li>Improved and well maintained systems and practices/behaviour that avoids pollution of groundwater resources and lagoon waters</li> </ul>	<b>√</b>	1	1	1	<b>√</b>

\_

<sup>&</sup>lt;sup>112</sup> The water resource, sanitation, and integrated environment policies are currently under review

<sup>&</sup>lt;sup>113</sup> The KV20 mentions water as a constraint for achieving private sector development and maintaining peace and cites water and sanitation as a social determinant of health. The greatest emphasis on water and sanitation is in the section on utilities. The KV20 also mentions equitable distribution of and access to water, sewerage and sanitation services under the cross-cutting issue of Gender, Youth, Vulnerable Groups and Equity.

No.	Government Policy <sup>112</sup>	Government Policy 112 Policy Objectives/Priorities*		Project Component**			
		i oney especiation inclined		2	3	4	5
		<ul> <li>Well-engineered and technically appropriate sewerage and sanitation systems</li> <li>Increase community awareness of and participation in the choice, provision, management and maintenance of effective sanitation</li> <li>Community health education, awareness and behaviour</li> <li>Reduce risks of cross- contamination of water supplies and ground water sources</li> <li>Improved maintenance and operation of public systems and household sanitary installations and fittings</li> <li>Improve governance of the sanitation sector</li> <li>Efficient institutional arrangements and roles</li> <li>Review building code to include plumbing and drainage regulations</li> <li>Asset management plans for sewerage and sanitation systems and services</li> <li>Cost recovery for sewerage and sanitation services</li> </ul>			3	4	3
5	Kiribati Climate Change Policy	<ul> <li>Coastal protection and infrastructure</li> <li>Food security</li> <li>Water security</li> <li>Energy security</li> <li>Environment al sustainability and resilience</li> <li>Health security</li> <li>Disaster risk management</li> <li>Unavoidable climate change impacts</li> <li>Capacity building and education</li> <li>Climate finance</li> </ul>	<b>✓</b>	<b>✓</b>	<b>√</b>	<b>√</b>	<b>~</b>
6	Kiribati Integrated Environment Policy 2013 <sup>114</sup>	<ul> <li>Strengthen national capacity for effective response and adaptation to climate change, with a particular focus on environmental protection and management</li> <li>Strengthen national capacity and institutional frameworks for the effective conservation, management and sustainable use of Kiribati's terrestrial and marine biodiversity</li> </ul>	<b>✓</b>	<b>√</b>	<b>√</b>	<b>√</b>	<b>✓</b>

<sup>114</sup> In 2008 the environment emerged as a Key Policy Area of the KDP. This first appearance of the environment on the development agenda for Kiribati at national level is considered a 'break through success' for the environment sector. Building on this, the Ministry of Environment, Lands and Agriculture Development (MELAD) took the opportunity to enhance the mainstreaming of the environment into the national development agenda, through the development of the Kiribati Integrated Environment Policy (KIEP). The KIEP was aimed at strengthening the coordination, collaboration and coherent implementation of the existing thematic environmental area plans and activities. It clarified the roles and responsibilities of the different networks of relevant and key sectors and stakeholders in a rapidly expanding national environmental planning regime, and developed mechanisms for increased effective stakeholder consultation, interaction and cooperation. It was not intended to replace the existing thematic area plans and action strategies, but rather to provide an integrated framework for their effective implementation. The KIEP was tied into the term of the 2012-2015 KDP.

No.	Government Policy <sup>112</sup>	Sovernment Policy Objectives/Priorities*		Project Component*			k
		. oney expectives, inclinate			3	4	5
		<ul> <li>Foster behavioural changes through education, awareness raising campaigns, enforcement of regulations, and capacity building that minimise waste generation and promote best waste management and pollution prevention practices</li> <li>Ensure that the management of waste and control of pollution are financially self-sustaining.</li> <li>Mainstream chemical and waste management into national development programmes</li> <li>Facilitate long-term planning and preparations to respond to the impacts of global climate change in order to build the resilience of the environment through integrated waste management and pollution control programs undertaken at a national level through MELAD</li> <li>Promote use and development of Kiribati's non-living land, water, coastal and mineral resources</li> <li>To advance the development of capacities and systems for implementing effective environmental governance</li> </ul>					
7	Kiribati Gender Equality and Women's Development Policy 2019-2022	<ul> <li>Gender mainstreaming</li> <li>Women's economic empowerment</li> <li>Stronger, informed families</li> <li>Women's political participation and leadership</li> <li>Eliminate sexual and gender-based violence</li> </ul>	<b>✓</b>	<b>√</b>		<b>✓</b>	<b>√</b>

<sup>\*/</sup> Policy priorities with potential for support from the project indicated in bold.

- 1. Empowering community and government in joint decision-making
- Institutional strengthening for water resource and sanitation responses Establishing the evidence base for water and sanitation interventions Water harvesting and supply systems in outer islands Piloting sanitation approaches in outer islands

<sup>\*\*/</sup> Project components with potential for making a contribution to Kiribati policy priorities are indicated. The project components are:

## **Annex C. Environmental and Social Management Plan**

# Republic of Kiribati

# Enhancing the Resilience of the Outer Islands of Kiribati

**Environmental and Social Management Plan** 

## Enhancing the Resilience of the Outer Islands of Kiribati

Environmental and Social Management Plan

## **Quality Information**

Document Environmental and Social Management Plan Revision B

Date November 2019

Prepared by Kate Walker, SPREP

### **Revision History**

Revision	Revision Date	Details
А	October 2019	Draft ESMP for Project Preparation
В	November 2019	ESMP for Project Proposal

## Glossary

AF	Adaptation Fun
AP	Affected Persons
CFD	Climate Finance Division
DPO	Disabled Person's Organisation
EE	Executing Entity
ESMP	Environmental and Social Management Plan
ESS	Environmental and Social Safeguards
GoK	Government of Kiribati
GRM	Grievance Redress Mechanism
IC	Island Council
IE	Implementing Entity
ILO	International Labour Organisation
KIRIWATSAN	Kiribati Water and Sanitation Project
KMS	Kiribati Meteorological Society
MELAD	Ministry of Environment, Land and Agriculture Development
MFED	Ministry of Finance and Economic Development
MIA	Ministry of Internal Affairs
MISE	Ministry of Infrastructure and Sustainable Energy
МоН	Ministry of Health
MWYSA	Ministry of Women, Youth and Social Affairs
NGO	Non-Governmental Organisation
OHS	Occupational Health and Safety
PMU	Project Management Unit
SCT	Self-Composting Toilets
SECP	Stakeholder Engagement and Consultation Plan
SPC	Secretariat of the Pacific Community
SPREP	Secretariat of Pacific Regional Environmental Program
TOR	Terms of Reference
UNICEF	United Nations Children's Fund
USAID	United States Aid Program
WASH	Water, Sanitation and Hygiene
WHSS	Water Harvesting Storage System
WIW	Women's Island Worker

### Contents

<u>1</u>	Intro	oduction	192
	<u>1.1</u>	Project Overview	192
	<u>1.2</u>	Integration of ESMP	193
	<u>1.3</u>	<u>Disclosure</u>	194
<u>2</u>	Lega	ll and Policy Framework	195
	<u>2.1</u>	Relevant Legislation	195
	<u>2.2</u>	International Agreements	195
	<u>2.3</u>	Adaptation Fund Safeguard Requirements	196
	2.3.	1 Gender Action PlanError! Bookmark no	ot defined.
<u>4</u>	<u>Stak</u>	eholder Engagement	201
	<u>4.1</u>	Stakeholder Identification	201
	<u>4.2</u>	Stakeholder Groups	201
	<u>4.3</u>	Stakeholder Engagement and Consultation Plan (SECP)	203
	4.3.	1 Implementation Plan	203
	4.3.2	2 Resources and Responsibilities	205
	<u>4.4</u>	Consultations to Date	205
	<u>4.5</u>	Grievance Redress Mechanism	207
<u>5</u>	<u>Envi</u>	ronmental and Social Impacts	210
	<u>5.1</u>	Water Security Investments	210
	<u>5.1.:</u>	1 Environmental Impacts	210
	5.1.2	2 Social Impacts	210
<u>6</u>	<u>Envi</u>	ronmental and Social Management Plans	217
	<u>6.1</u>	<u>Introduction</u>	217
	<u>6.2</u>	Management Plan for Water Security Measures	218
	6.2.	1 Environmental and Social Management Plan	218
	6.2.2	Monitoring Plan for Water Security Interventions	224
	<u>6.3</u>	Site Selection for Water Security Interventions	229
	<u>6.4</u>	Technical Assistance and Policy Development	229
	<u>6.4.2</u>	Policy, Regulations and Plan Development	229
	6.4.2	<u>Consultants</u>	230
	6.4.3	Capacity Building and Materials Development	230
<u>7</u>	ESM	P Implementation	231
	<u>7.1</u>	Integration of ESMP into Project Management	231
	<u>7.2</u>	Roles and Responsibilities	231
	7.2.	1 Steering Committee	231

### Enhancing the Resilience of the Outer Islands of Kiribati Environmental and Social Management Plan (ESMP) Rev B November 2019

<u>7.2.</u>	2	Implementing Entity	231
<u>7.2.</u>	3	Project Management Unit under MISE	231
<u>7.2.</u>	4	Technical Coordinator	232
7.2.	<u>5</u>	Contractors	232
7.2.	6	Technical Advisors / Consultants	
7.3	ESIV	IP Budget	233
		IP Training	
		utes of Consultations	

### Introduction

### **Project Overview**

The Republic of Kiribati is located in the Central Pacific and is one of the smallest, most remote, geographically dispersed and climate vulnerable Least Developed Countries (LDC). Comprised of 33 atolls in three groups (Gilbert Islands, Line Islands and the Phoenix Islands), these far-flung atolls are mostly less than two meters above sea level, lack surface water and soil, have fragile groundwater systems and limited terrestrial biodiversity, and are vulnerable to the impacts of climate change.

Water supply issues in Kiribati are amongst the most complex in the world, and feature among the key priorities in the Government's Kiribati Vision 2020 (KV20). Water resources in Kiribati are very vulnerable, limited and scattered and have to be protected and utilised carefully. Households in the outer islands rely on groundwater and rainwater harvesting to provide for their daily water needs including drinking, cooking and washing. However, groundwater resources and rainwater water supply are critically dependent on weather conditions, climate variability and even seawater inundation during extreme sea level events arising from a combination of high tides, storm waves and elevated regional sea levels, affecting water quality and having an increasingly negative impact on health.

The Adaptation Fund's 'Enhancing the Resilience of the Outer Islands Kiribati' project (the Project) responds directly to the Government of Kiribati's KV20 vision for all Kiribati households to have access to potable water and sanitation facilities by 2036. In contribution towards this broad vision, the Project has two core objectives that: (i) people in targeted villages in the outer islands have equitable access to water facilities; and, (ii) people in the targeted villages are using the facilities and train in their maintenance. These objectives will be achieved through four complimentary end-of-project outcomes and six intermediate project outcomes: End of Project Outcomes:

- 1. Government of Kiribati and local communities are mainstreaming the use of evidence to inform policy and make decisions to enhance resilience under future climate.
- 2. Joint decision making between the Government of Kiribati and Island Councils to determine water facilities based on evidence.
- 3. Practices of the Government of Kiribati and outer island communities are consistent with the protection and, sustainable and equitable use of water.
- 4. Village led, culturally appropriate, sanitation facilities are in use in the targeted sites.

#### Intermediate Project Outcomes:

- 1. Government of Kiribati and local communities are aware of available evidence, options and resources, and using these in decision-making and planning
- 2. Government of Kiribati and local communities are motivated and given opportunities to mainstream the evidence, options and resources into decision-making and planning
- 3. Government of Kiribati and Island Councils have in place enhanced governance arrangements to facilitate accountability and decision-making

- 4. Government of Kiribati and Island Councils have in place an enhanced knowledge management system to enable access of data and information when needed
- 5. Government of Kiribati and local communities have mechanisms for achieving behaviour change in water, sanitation and hygiene
- 6. Government of Kiribati and local communities work together in trial sites to develop and implement culturally and technically appropriate sanitation solutions

This Environmental and Social Management Plan (ESMP) has been prepared to document the environmental and social risks and impacts presented by the Project and sets out the associated mitigation and management measures that will be implemented as part of project delivery.

Initial project screening based on field investigations, stakeholder meetings and a desktop study of similar projects in the region as well as a review of potential options confirms an assessment of Category B for the Project. It finds that potential impacts are less than significant, site specific, mostly reversible and that a range of potential measures for mitigation can be readily designed in the majority of cases. In accordance with the Adaptation Funds (AF) Environmental and Social Safeguard (ESS) policy, an environmental assessment was required to adequately screen and assess potential environmental and social impacts, and to prepare an ESMP.

Therefore, this ESMP has been produced to ensure the integration of environmental and social stewardship into the Project as required by the Republic of Kiribati's relevant laws and regulations and the Environmental and Social Safeguards Policies of the Adaptation Fund.

The ESMP provides the set of mitigations, monitoring, and institutional measures to be taken during the implementation and operation of the Project to eliminate adverse environmental and social impacts, offset them or reduce them to acceptable levels. The ESMP also includes the actions needed to implement these measures.

At this stage of project preparation, there are still some unknowns such as the outer islands to be targeted in this project, the villages selected on those targeted islands and the specific locations of water security interventions therefore this ESMP provides guidance for screening of potential locations to assist with the final selection process, and covers all foreseeable risks and impacts and provides the relevant suite of mitigation measures.

### Integration of ESMP

It is the responsibility of SPREP as the Implementing Entity (IE) and the Ministry of Infrastructure and Sustainable Energy (MISE) as Executing Entity (EE) to ensure that the ESMP is fully integrated into the Project. It is the IE's responsibility that proper processes and monitoring is in place to ensure the Project is delivered with no significant negative environmental or social impact.

### SPREP and MISE will:

- Ensure that all relevant government employees and contractors are sensitized on aspects of the plan and received appropriate training to fulfil their individual environmental and social responsibilities;
- Ensure that the necessary resources and skills are retained to successfully carry out all mitigation measures;
- Formally monitor and report on the environmental and social performances of all activities;

• Require that contract services manage their environmental and social performance in line with this ESMP.

MISE will also coordinate the Project Management Unit (PMU) to:

- Continually monitor and report as needed issues related to social and environmental risk;
- Raise awareness amongst target communities on the Environmental and Social Policy of the AF and this ESMP.

The ESMP shall form part of any bid documentation or Terms of Reference (TOR), and it shall be the IE's responsibility to ensure that ALL procurement documents and contractual specifications are subject to review against this ESMP to ensure that all appropriate safeguard measures are captured at the bid stage and in all contracts.

It is further the responsibility of the IE's to ensure that this ESMP is considered in review of any TOR for Technical Assistance developed for the Project. The safeguard requirements for any design or supervision of the Project will be fully integrated into TOR to ensure that all safeguard responsibilities allocated within the ESMP are realized at the tender stage.

In this way, the ESMP will be fully integrated within the Project so that the required measures will be fully appreciated by all responsible parties and successful implementation will be achieved.

### Disclosure

As part of the requirements of national laws and AF ESS policy, the ESMP is to be publicly disclosed by MISE who will ensure the ESMP is disclosed in hard copy and online, in a manner that can be easily downloaded with existing network bandwidth and the accessibility that people currently have to the internet. A public flyer and/or radio advert will alert the public to the disclosure of the instruments. Likewise, MISE will ensure that several copies of all prepared safeguard instruments are available locally at the relevant outer island offices and easily accessible to affected groups and local Non-Governmental Organisations (NGOs).

The ESMP will be reviewed, updated and approved if necessary. For each approved updated version of this ESMP, MISE will be responsible for disclosure through the above channels.

## Legal and Policy Framework

### Relevant Legislation

Legislation	Relevance to the Project
Environment Act 1999 (as amended 2007)	Activities are 'scheduled' according to their environmental significance, activities considered to create significant environmental impact require application for environmental license and some activities further require an EIA report. The proposed project activities are not listed in the schedule and therefore no Environmental License is required.
Native Lands Ordinance (1956)	Provides processes for leasing native lands include processes for approval, registration, terms, surveying, compensating damage.
	The project will require secured leases or easements for all infrastructure installed. Leases will be held by MISE and will follow the process described in this ESMP.
Public Utilities Ordinance (1977)	Places the responsibilities towards protection and conservation of water resources to the Ministry of Infrastructure and Sustainable Development (MISE) Water and Sanitation Engineering Unit (WSE). Under this ordinance, MISE through WSE are responsible for ensuring that the people of Kiribati have enough access to reliable, safe water supplies. The ordinance gives the authority to declare water supply areas and within that area to supply, distribute and sell water to perform their duties.
Public Health Ordinance (1977)	Provides for public health measures including sanitation, solid
and Public Health Regulations	waste management and drainage.
Local Government Act (1984)	Empowers local government bodies to issue bylaws relating to environmental protection which, in the case of this project, could be used to protect the quality of the ground water resources.

### International Agreements

Additionally, the following conventions, protocols and regional agreements are relevant and to Kiribati:

- (i) Convention on Biological Diversity
- (ii) Cartagena Protocol
- (iii) World Heritage Convention
- (iv) Framework Convention on Climate Change
- (v) Convention to Combat Desertification
- (vi) Basel Convention and Waigani Convention to control the trans-boundary movements and disposal of hazardous wastes
- (vii) Stockholm Convention

### Adaptation Fund Safeguard Requirements

The Adaptation Fund Environmental and Social Safeguard Policy requires that all projects be screened for their environmental and social impacts, that those impacts be identified, and that the proposed project be categorised according to its potential environmental and social impacts. Regardless in which category a project is screened, all environmental and social risks shall be adequately identified and assessed by the IE in an open and transparent manner with appropriate consultation.

The scope of the environmental and social assessment shall be commensurate with the scope and severity of potential risks. The assessment should assess all potential environmental and social risks and include a proposed risk management plan, or in this case an Environmental and Social Management Plan.

All projects supported by the AF shall be designed and implemented to meet the ESS Policy principles, although it is recognised that depending on the nature and scale of a project not all principles will be relevant to every project.

During project planning, the 15 principles of the Adaptations Funds Environmental and Social Safeguard Policy were assessed. It was determined that the following nine (Table 1) out of 15 principles are applicable to the proposed project activities.

SPREP also implement all projects according to their own Environmental and Social Safeguards Policy through a series of 'Environmental and Social Standards'. As an Implementing Entity for AF, SPREP are in the process of auditing and updating their ESS to ensure that they comply with and fully encompass the AF policy. The table below highlights the SPREP standards in relation to the AF principles.

Table 4: Adaptation Fund Safeguard Principles assessment against project activities

### AF ESS Principle

## Principle 1: Compliance with the Law

All projects supported by the Fund shall be in compliance with all applicable and domestic laws.

### SPREP Social and Environmental Policy (Clause 3)

### Relevance to Project

The AF ESP Guidelines state that this principle is triggered by all AF funded projects or programmes. Although, according to national environmental legislation, the Project does not require an Environmental License for its activities, it will still need to act in compliance with the various requirements as in Section E of the Project Proposal document. The two key risks to non-compliance with the law are:

- i. Failure to follow the formal process for identifying and securing long term access to lands for installation of water investments. The risk here is the viability of access to water for the target households should the correct legal process not be followed in securing the land. The failure to do so leaves the Project beneficiaries vulnerable to the loss of access should the landowner chose to deny it and also the loss of physical investments (well heads, pumps, tanks, etc) installed on lands legally still belonging to the landowner through them laying legal claim to ownership of it.
- Construction of water security investments will create opportunities for pollution of water and soils from concrete slurry and pollution from poor solid waste management practices.

The project has been planned to incorporate the national legislation, thereby ensuring a legally compliant project plan. To ensure a legally compliant project design and implementation phase, the ESMP integrates the legal requirements with the AF safeguard requirement to provide complete management measures to comply with this principle. The ESMP Monitoring Plan includes

# Principle 2: Access and Equity

Projects/programmes supported by the Fund shall provide fair and equitable access to benefits in a manner that is inclusive and does not impede access to basic health services, clean water and sanitation, energy, education, housing, safe and decent working conditions, and land rights. *Projects/programmes* should not exacerbate existing inequities, particularly with respect to marginalized or vulnerable groups

# **SRPEP Standard 1:** Human Rights

monitoring for ongoing compliance with the law throughout design and implementation.

Equitable Access to the installed water security investments will be a crucial guiding principle for the selection of all installation sites and the process of allocating access to these project benefits will be fair and impartial. A fair process treats people equally without favouritism or discrimination, and an impartial process treats all rivals or disputants equally.

The exact sites for installation of water security interventions in the Outer Islands are not yet determined. If the site selection and consultation process detailed in the ESMP is not correctly implemented, then there is the risk that there may be unintended bias from the consultations and therefore a lack of access and equity to the improved water resources.

To address these risks and impacts, the Project ensures that equity begins with the Project staff, and then with the approaches and processes in design and finally in project implementation. The principles of access and equity have been captured in the Projects ESMP which all project staff and relevant community members will receive training on.

The intervention process of the Project is designed to bring benefits to vulnerable communities in a staged approach to first level the playing field of basic access to water ('easy win') and then with a longer term strategic approach to climate resilient water security with fair and equitable access to activities, equipment, resources and training throughout both planning and implementation phases.

All groups who have requested participation during the consultation process have an equal opportunity to access to the training and capacity building activities proposed by the Project. All target groups will also have equal opportunity to participate in the consultation and engagement activities of the Project through considerate and appropriately planned, specifically targeted sessions.

Equitable access requirements of the Project have been clearly and transparently communicated with communities, relevant stakeholders, Island Council and government agencies.

The projects M&E Framework will measure developments related to 'access and equity' throughout the Project duration and the Project will be adaptive should the evaluations require changes.

# Principle 3: Marginalised and Vulnerable Groups

*Projects/programmes* supported by the Fund shall avoid imposing any disproportionate adverse impacts on marginalized and vulnerable groups including children, women and girls, the elderly, indigenous people, tribal groups, displaced people, refugees, people living with disabilities, and people living with HIV/AIDS. In

Through its equitable access approach, the Project focuses on marginalized and vulnerable groups (women, youth, elderly, disabled etc.) and aims to assist them to improve their water supply and sanitation access thus their living conditions. The project will be focusing on reducing the specific impacts of climate change by building resilience in the water security, with both individual households and community services. In this way, all vulnerable groups are expected to be positively impacted. The project does not have negative impact on these groups.

screening any proposed project/programme, the implementing entities shall assess and consider particular impacts on marginalized and vulnerable groups.

**SPREP Principle 1:** Human Rights

### SPREP Principle 3: Child Protection SPREP Safeguard 1:

Assessment and Management of Environmental and Social Risks and Impacts (requirement 3)

## Principle 4: Human Rights

Projects/programmes supported by the Fund shall respect and where applicable promote international human rights.

The AF ESP Guidelines state that this principle is triggered by all projects funded by the AF.

The project affirms the fundamental rights of people in targeted areas, and thus does not affect their freedom. Furthermore, the Project does not integrate any activities contrary to custom law or traditions. Participation in the Project will be participatory, voluntarily and free.

## **SPREP Principle 1:** Human Rights

The project affirms the fundamental rights of people in targeted areas, and thus does not affect their freedom. Furthermore, the Project does not include any activities contrary to the custom law or traditions.

Necessary monitoring for this principle is limited to those parameters already included in the ESMP Monitoring Plan.

# Principle 5: Gender Equity and Women's Empowerment

*Projects/programmes* supported by the Fund shall be designed and implemented in such a way that both women and men 1) have equal opportunities to participate as per the Fund gender policy; 2) receive comparable social and economic benefits; and do not suffer disproportionate adverse effects the during development process

**SPREP Principle 2:** Gender Equality

Gender plays a significant role in the interaction with water and the impact of waterborne diseases. Women's role in water and sanitation include water collection from wells and communal rainwater harvesting systems, responsibility for household hygiene and sanitation, decision making on use of household resources and care for household members whose illnesses are a result of waterborne diseases such as diarrhoea.

In the context of Kiribati, no specific regulation or policy disallows women form participation in decision making, community development and capacity building. However, traditional practices, traditional gender roles and societal acceptance of roles of men and women in communities hinders the active participation of women in projects such as this.

To ensure that the Project (a) does not include elements that are known to exclude or hamper a gender group based on the Kiribati customary system and (b) does not maintain or exacerbate inequality or the consequences of gender inequality, a Gender Action Plan (GAP) has been developed and included in the Project Proposal document. The GAP is developed to attain the goal of gender equality and the equal treatment of women and men, including through targeted efforts to ensure participation of both men and women in the Project activities and outcomes. The GAP is designed to ensure that there is accountability over gender inclusion and empowerment of women through rigorous monitoring tied into the results framework of the Project.

## Principle 6: Core Labour Rights

Projects/programmes supported by the Fund shall meet the core labour standards as identified by the International Labour Organisation.

The Republic of Kiribati is a member of the International Labour Organisation and has ratified 7 fundamental ILO conventions.

The project will be implemented in compliance with legislation including the Employment Act. No child labour nor forced labour is expected to result from this project. Core labour rights concern gender, respect, work hours, etc., and any labour standard will be observed and respected on infrastructure interventions.

**SPREP Safeguard 4:** Labour and Working Conditions

Additionally, the Project will ensure that appropriate wages will be paid per assigned task. This is particularly important in the case of requiring community members to provide construction labour free of charge as has been the case in previous projects on the outer islands. No child will be employed. Core labour rights on gender, respect, work hours and national labour standards will be respected.

# Principle 7: Indigenous People

The Fund shall not support projects/programmes that are inconsistent with the rights and responsibilities set forth in the UN Declaration on the Rights of Indigenous Peoples and other applicable international instruments relating to indigenous peoples.

Most of the population within the potential Project sites are indigenous, in the sense of having ancestral attachment to their land which is still important in the livelihoods of the majority who are rural dwellers. This reliance on natural resources and both customary and legal rights are recognised under national law.

As Indigenous Peoples are the overwhelming majority of direct project beneficiaries safeguard measures have been integrated into the Project's overall design through the ESMP. They include: (i) Free, prior, and informed consultation leading to broad community support during project preparation; (ii) Measures to ensure culturally appropriate processes and benefits; (iii) Measures to ensure that adverse impacts are mitigated and (iv) Measures for disclosing key project documents in a language understandable to them.

# SPREP Safeguard Indigenous Peoples

Community consultation and regular engagement with the community is integral and the ESMP stipulates that this will be undertaken through the life of the Project.

### Principle 12: Pollution Prevention and Resource Efficiency

Projects/programmes supported by the Fund shall be designed and implemented in a way that meets applicable international standards for maximizing energy efficiency and minimizing material resource use, the production of wastes, and the release of pollutants.

Installation of water security investments will require the production of concrete which has the potential to pollute soil or water if the concrete wastewater or slurry isn't correctly managed. The ESMP provides the measures that must be implemented to avoid spillage and pollution.

During construction of water infrastructure other impacts can occur (noise, solid waste, wastewater, dust, accidents, etc.)

The environmental integrity (air pollutants, oil spill, wastewater, noise, solid waste) will be monitored and proper measures will be put in place according to the ESMP.

# **SPREP Safeguard 5:**Resource Efficiency and Pollution Prevention

**Principle 13: Public Health** *Projects/programmes supported by the Fund shall* 

By supplying more and better water and sanitation services a positive impact is expected on the public health of targeted communities, due to waterrelated diseases and vectors. Proposed education and training in water

be	designed	and
implem	ented in a	way that
avoids	μ	otentially
signific	ant negativ	e impacts
on pub	lic health.	

management and planning at community level can be extended to prevent water-related diseases (amoeba, cholera, etc.) and vectors as mosquito, avoiding Zika, Dengue, Malaria, etc.

# **SPREP Safeguard 6:**Community Health, Safety and Security

There is a risk that water storage facilities may increase mosquito habitats, which carry vector-borne diseases. The ESMP contains measures to specifically avoid mosquito and vector risks.

All Program workers (staff, personal, technicians, extension agents, labours and consultants) will be equipped with safety equipment to protect them, according the potential risk of their respective tasks.

### Gender Action Plan

Gender is a strategic priority of the Adaptation Fund and all projects and implementing partners shall strive to uphold women's rights as universal human rights and to attain the goal of gender equality and equal treatment of women and men, including equal opportunities for access to Fund resources and services, in all Fund operations through a gender mainstreaming approach. The Project has developed a Gender Action Plan which will be applied in conjunction with this ESMP throughout project design and implementation.

The AF's gender policy has the following objectives:

- i. To ensure that the AF will achieve more effective, sustainable and equitable adaptation outcomes and impacts in a comprehensive manner in both its internal and external procedures;
- ii. To provide women and men with an equal opportunity to build resilience, address their differentiated vulnerabilities, and increase their capacity to adapt to climate change impacts; recognizing the need for targeted efforts in order to ensure women's participation;
- iii. To address and mitigate against assessed potential project/programme risks for women and men in relation to concrete adaptation actions financed by the AF;
- To contribute to addressing the knowledge and data gaps on gender-related vulnerabilities and to accelerate learning about effective gender-equal adaptation measures and strategies; and
- v. To consult with affected women and men actively, considering their experiences, capabilities and knowledge throughout the AF processes.

### Stakeholder Engagement

Stakeholders will require engagement across the Project, for physical investments, management planning, policy development and other aspects.

### Stakeholder Identification

A stakeholder is defined as a person or group who has an interest in a particular decision or activity relating to the Project, either as an individual or as a representative of a group. This includes people who can influence a decision, or can influence actions, as well as those affected by it.

For this project, stakeholder groups will vary across the Project activities, islands and sites. Stakeholders have been and will continue to be identified on an ongoing basis by:

- Identifying the various categories of parties who may be affected by or interested in the Project; and
- Identifying specific individuals or organisations within each of these categories considering:
  - The expected impact area of the Project, that is the geographic area over which it may cause impacts (both positive and negative) over its lifetime, and therefore the localities within which people and businesses could be affected;
  - The nature of the impacts that could arise and therefore the types of government bodies, NGOs, academic and research institutes and other bodies who may have an interest in these issues.

### Stakeholder Groups

Stakeholder groups applicable to the Project are listed and described below.

Category	Group	Relevance
	Ministry of Finance and Economic Development / Climate Finance Division	Responsible for coordinating the development of climate adaptation projects proposed for the Republic of Kiribati. Responsible for engaging with the IE and the Government of Kiribati throughout the planning phase through to project approval.
	Ministry of Infrastructure and Sustainable Energy	The Executing Entity for the proposed project and the Ministry in charge of the management and distribution of water resources with a Water Technical present on each outer island.
National Government	Ministry of Women, Youth and Social Affairs	Coordinates efforts to engage and empower women and youth with representatives in each of the outer islands.
	Ministry of Health	Responsible for public heath related water quality monitoring on outer islands.
	Ministry of Internal Affairs / Local Government Division	Coordinates local government representation and consultations on outer islands through Island Councils.
	Ministry of Environment, Land and Agricultural Development / Lands Department	Responsible for the management of land leasing processes, land surveying and payment of land leases to landowners.
Island	Island Council	The Islands Councils carry out the work of the local government on the islands including management of water resources at the island level.
Representatives	Mayor	The elected leader of the Island Council
	Island Council Clerk	Often the main point of contact on the islands for project teams to facilitate site visits and coordinate meetings on

island. Also, a key player in the communication chair relation to reporting.  Old Men's Group  The elders who play a critical role in guiding the commun towards decision making and are a key support to the Isl Council in implementing any activities at the communication level. The support of the Old Men's Group is necessary successful project implementation. This group are holders of traditional and historical knowledge on islands.  Women's  Interest Workers  Workers  Touth Affair's Representatives  Affair's  Each island has a Women's Interest Worker (WIW) from MWYSA and they coordinate activities which empowenen into decision making and support incomplete activities which integrate the youth the decision making and knowledge sharing space in Island Council. A key stakeholder given the level of reliation the islands for the physical manpower of the youth.  Water Technician  A skilled paid employee of the MISE responsible for maintenance and installation of water extraction infrastructure on each of the islands.
Old Men's Group  The elders who play a critical role in guiding the commun towards decision making and are a key support to the Isl Council in implementing any activities at the commun level. The support of the Old Men's Group is necessary successful project implementation. This group are holders of traditional and historical knowledge on islands.  Women's  Interest Workers  Houth Workers  Affair's Representatives  Affair's Representatives  Water Technician  A skilled paid employee of the MISE responsible for maintenance and installation of water extractions.
towards decision making and are a key support to the Isl Council in implementing any activities at the commu level. The support of the Old Men's Group is necessary successful project implementation. This group are holders of traditional and historical knowledge on islands.  Women's Interest Each island has a Women's Interest Worker (WIW) from MWYSA and they coordinate activities which empo women into decision making and support inco development  Youth Affair's Each island has a youth's representative from the MW and they coordinate activities which integrate the youth the decision making and knowledge sharing space in Island Council. A key stakeholder given the level of relia on the islands for the physical manpower of the youth.  Water Technician A skilled paid employee of the MISE responsible for maintenance and installation of water extrace
Council in implementing any activities at the commulevel. The support of the Old Men's Group is necessary successful project implementation. This group are holders of traditional and historical knowledge on islands.  Women's Interest Worker (WIW) from MWYSA and they coordinate activities which empowemen into decision making and support incondevelopment  Youth Affair's Representatives  Affair's Representatives  Affair's Representatives  Water Technician  A skilled paid employee of the MISE responsible for maintenance and installation of water extractives
level. The support of the Old Men's Group is necessary successful project implementation. This group are holders of traditional and historical knowledge on islands.  Women's Interest Workers Each island has a Women's Interest Worker (WIW) from MWYSA and they coordinate activities which empowemen into decision making and support incondevelopment  Youth Affair's Each island has a youth's representative from the MWYSA and they coordinate activities which integrate the youth the decision making and knowledge sharing space in Island Council. A key stakeholder given the level of reliation the islands for the physical manpower of the youth.  Water Technician A skilled paid employee of the MISE responsible for maintenance and installation of water extractives.
successful project implementation. This group are holders of traditional and historical knowledge on islands.  Women's Interest Workers Each island has a Women's Interest Worker (WIW) from MWYSA and they coordinate activities which empowement into decision making and support incondevelopment  Youth Affair's Each island has a youth's representative from the MWYSA and they coordinate activities which integrate the youth the decision making and knowledge sharing space in Island Council. A key stakeholder given the level of reliation the islands for the physical manpower of the youth.  Water Technician A skilled paid employee of the MISE responsible for maintenance and installation of water extractives.
holders of traditional and historical knowledge on islands.  Women's Interest Each island has a Women's Interest Worker (WIW) from MWYSA and they coordinate activities which empowement into decision making and support incondevelopment  Youth Affair's Representatives Each island has a youth's representative from the MW and they coordinate activities which integrate the youth the decision making and knowledge sharing space in Island Council. A key stakeholder given the level of reliation the islands for the physical manpower of the youth.  Water Technician A skilled paid employee of the MISE responsible for maintenance and installation of water extractions.
islands.  Women's Interest Each island has a Women's Interest Worker (WIW) from MWYSA and they coordinate activities which empowement into decision making and support incondevelopment  Youth Affair's Representatives Each island has a youth's representative from the MW and they coordinate activities which integrate the youth the decision making and knowledge sharing space in Island Council. A key stakeholder given the level of reliation the islands for the physical manpower of the youth.  Water Technician A skilled paid employee of the MISE responsible for maintenance and installation of water extractions.
Women's Interest Workers Each island has a Women's Interest Worker (WIW) from MWYSA and they coordinate activities which empowemen into decision making and support incondevelopment  Youth Affair's Representatives Each island has a youth's representative from the MW and they coordinate activities which integrate the youth the decision making and knowledge sharing space in Island Council. A key stakeholder given the level of reliation the islands for the physical manpower of the youth.  Water Technician A skilled paid employee of the MISE responsible for maintenance and installation of water extractives.
Workers  MWYSA and they coordinate activities which empower women into decision making and support incondevelopment  Youth Affair's Each island has a youth's representative from the MW and they coordinate activities which integrate the youth the decision making and knowledge sharing space in Island Council. A key stakeholder given the level of reliation the islands for the physical manpower of the youth.  Water Technician  A skilled paid employee of the MISE responsible for maintenance and installation of water extractions.
women into decision making and support incondevelopment  Youth Affair's Representatives  Representatives  and they coordinate activities which integrate the youth the decision making and knowledge sharing space in Island Council. A key stakeholder given the level of reliation the islands for the physical manpower of the youth.  Water Technician  A skilled paid employee of the MISE responsible for maintenance and installation of water extractions.
development  Youth Affair's Representatives  Representatives  Island Council. A key stakeholder given the level of relia on the islands for the physical manpower of the youth.  Water Technician  A skilled paid employee of the MISE responsible for maintenance and installation of water extractions.
Youth Affair's Representatives  Representatives  Affair's and they coordinate activities which integrate the youth the decision making and knowledge sharing space in Island Council. A key stakeholder given the level of relia on the islands for the physical manpower of the youth.  Water Technician  A skilled paid employee of the MISE responsible for maintenance and installation of water extractions.
Representatives  and they coordinate activities which integrate the youth the decision making and knowledge sharing space in Island Council. A key stakeholder given the level of relia on the islands for the physical manpower of the youth.  Water Technician  A skilled paid employee of the MISE responsible for maintenance and installation of water extractions.
the decision making and knowledge sharing space in Island Council. A key stakeholder given the level of relia on the islands for the physical manpower of the youth.  Water Technician  A skilled paid employee of the MISE responsible for maintenance and installation of water extractions.
Island Council. A key stakeholder given the level of relia on the islands for the physical manpower of the youth.  Water Technician A skilled paid employee of the MISE responsible for maintenance and installation of water extractions.
on the islands for the physical manpower of the youth.  Water Technician  A skilled paid employee of the MISE responsible for maintenance and installation of water extract
Water Technician  A skilled paid employee of the MISE responsible for maintenance and installation of water extractions.
maintenance and installation of water extrac
infrastructure on each of the islands.
Social Affairs Each island has a female social affairs representative f
Representatives the MWYSA, and they coordinate activities which empo
women and support social development.
UNICEF Based in Tarawa with extensive and ongoing activities in
outer islands related to WASH programs. Many of the UN
activities align with the proposed activities of this project
therefore close consultation will help to maximise resi
incorporate lesson learnt and reduce duplication ac
shared activities.  Disabled Persons Te Toa Matoa is a DPO based on Tarawa but representations.
<u>'</u>
Local Groups Organisations disabled people on the outer islands of Kiribati and are a
and NGOs stakeholder when considering equitable access to w
resources for people with mobility issues.  Women's Groups These groups are often associated with their churches
are an important representative of women at the commu
level.
Island Church Groups Important representatives of the communities, and o
have a role in play in hosting and managing distributio
some communal water harvesting systems.
Local Communities The construction phase is likely to have minor short-t
impacts on the communities in and around the Project s
(works, ancillary and haulage routes). The operational ph
of the Project is likely to have long term positive impact
Project Affected the community. Consultation for both phases will be crit
Communities Landowners Owners of sites selected for water infractructure
and Individuals   Landowners   Owners of Sites Selected for Water limitastructure   Upgrade/installation under this project are cri
stakeholders are their (and their heirs) cooperation du
stakeholders are their (and their heirs) cooperation du the land leasing process is a key determiner for pro

### Stakeholder Engagement and Consultation Plan (SECP)

The SECP needs to be implemented, updated and refined throughout the lifecycle of the Project. During this process the focus and scope of the SECP will change to reflect the varying stages of project implementation and to encompass any changes to project design. The implementation plan is included in *Table 5*.

The mode of consultation will vary according to the participants, but in all cases will promote participation by ensuring that the venue is culturally appropriate and accessible for all groups, the timing convenient and the manner of conduct of the consultation socially and culturally appropriate. It is a requirement of this ESMP that separate consultations are held for women and also for the youth. It shall be necessary to ensure that key consultations are held outside of the Maneaba system to encourage meaningful participation from those not traditionally able to talk in a Maneaba system. Consultations will be announced to give sufficient notice for participants to prepare and provide input to project design.

Minutes will be recorded for all consultation meetings. Consultations undertaken prior to finalisation of the ESMP have been addressed and incorporated into project design and/or management measures where appropriate throughout the ESMP. For subsequent consultations, the EE will be responsible for taking any comments forward to either the IE or the Contractor for incorporation. Minutes of consultations and actions taken based on those comments will be included in project reporting.

### Implementation Plan

The Implementation Plan (Table 5) for the Project constitutes the following components:

**Activity**: the various operational consultation activities that will be undertaken as part of the SECP **Objective**: the target that each activity needs to reach

**Stakeholder:** the various stakeholders to be targeted during implementation of the SECP activity; and **Medium:** the method by which the engagement or consultation will be done

The EE PMU will be responsible for facilitating and undertaking the consultations with representatives.

Table 5: Stakeholder Engagement and Consultation Implementation Plan

No	Project Activity	Timetable	Objective	Stakeholders	Medium
		A: Water	Security Interventions		
A1	Disclosure of the ESMP	On completion of ESMP	To disclose ESMP	All identified	Public flyer, radio announcement, Maneaba and Island Council meetings, hard copies on islands and website.

No	Project Activity	Timetable	Objective	Stakeholders	Medium
A2	Selection of 'early win' activities	During first 6 months of project scoping	Engage with communities on the proposed site selection for installation or upgrades of 'low hanging fruit'	All identified	Community meeting with refreshments (separate meetings each for women and youth)  Structured local government group meeting with refreshments  Informal household interviews
A2	Final selection of project water security and sanitation interventions	Once draft designs have been completed	Seek direction and/or approval from islands on the proposed solutions for the individual islands water supply systems.  Seek direction and/or approval from the island communities on proposed sanitation piloting schemes including technology to be used and sites for installation.	All identified	Community meetings with refreshments (separate meetings each for women and youth)  Structured local government group meetings with refreshments.  Informal household interviews
АЗ	Commencement of Works	Two weeks before commencement of any works.	To reconfirm ongoing consultation, feedback and GRM processes	Island Councils Women's Groups Youth Groups Community Landowners	Community Notice Boards Community Meeting
Α4	During Works	Midway through construction per island	To identify any risks to successful implementation and ensure that communities are satisfied with the Project	All identified	Community meeting with refreshments (separate meetings each for women and youth)  Structured local government group meeting with refreshments  Informal household interviews  Technical capacity building sessions

### Resources and Responsibilities

The implementation of the SECP will be the overall responsibility of the EE, with support from the Island Councils and Contractors as required. The EE Communications and Outreach Officer and Gender Officer will be responsible for arranging and facilitating the meetings as is appropriate and they will also be the focal points for all stakeholder queries and contacts in relation to the implementation of the SECP or the GRM.

It is also the responsibility of the Gender Officer to ensure that gender balance is achieved throughout the implementation of the SECP and should ensure culturally appropriate strategies are used to achieve this such as separate meetings for males and females or targeting female input through women's groups.

### Consultations to Date

Consultations of key stakeholders at national, island and public levels and has been undertaken as part of the development of the detailed project plan. The following meetings were held during the September 2019 project planning site visit.

Island	Community	Government	NGO / Projects
South Tarawa	n/a	<ul> <li>Office of the President / Climate Change Unit</li> <li>Ministry of Finance and Economic Development (MFED)</li> </ul>	UNICEF  KIRIWATSAN Project (SPC)
		Climate Finance Division,     MFED	
		Ministry of Infrastructure and Sustainable Energy	
		<ul> <li>Ministry of Women, Youth and Social Affairs (MWYSA)</li> </ul>	
		Ministry of Health (MoH)	
		Ministry of Environment	
		Ministry of Internal Affairs     Local Government     Division (MIA)	
		<ul> <li>Ministry of Internal Affairs         / Rural Planning         Development     </li> </ul>	
		Kiribati Meteorological     Services (KMS)	
		<ul> <li>Ministry of Environment /         Land and Agriculture         Development,         Environment &amp;</li> </ul>	

		C:	District	
		Conservation (MELAD)	Division	
Kuria	Island Council Mayor Island Council Clerk Old Men's Group Women's Groups Youth representative Women Interest Workers (x 4) Social Welfare Group (ASWO)	Water Technician		USAID Drought Management Project
Abaiang	Island Council Mayor Island Council Clerk Old Men's Group Women's Groups Youth representative	Water Technician		n/a
Maiana	Island Council Mayor Island Council Clerk Old Men's Group Women's Groups Youth representative	Water Technician		n/a

Key recurring themes during the consultations are described below. The input of the communities has been incorporated into project design wherever feasible, otherwise they have been incorporated through the mitigation planning of this ESMP. Full minutes of the community and stakeholder consultations have been included in Appendix 1.

### Land

Almost all previous water investments are on private land. Several of the previous water infrastructure projects on the outer islands have not secured any formal agreements or leases between the private landowner and government for the installation sites. This means that there are many sites on the outer island where the water supply for communities or for several households are dependent on the landowner and his heirs abiding by this arrangement. This brings about an inherent vulnerability and risk to the long-term secure access to this water by the dependant households. It also means that the landowners can claim ownership of all infrastructure installed on the land.

It is critical that this uncertainty is avoided by this project by requiring all infrastructure installations only occur on land that has been formally secured by the processes described in the meeting notes with LNR.

The ESMP details the process to be followed to ensure secure land.

### **Community Engagement**

It has become clear from the site visits and consultations that an important lesson to be learned from previous water security projects is that poor community engagement leads to poor implementation of the Project. Communities have become disengaged from previous water supply projects which has had a detrimental impact especially where significant elements of the projects have required voluntary community contributions through labour and aggregate material. A lack of adequate and considerate consultations which are well planned has also prevented women and youth being able to contribute to the project in any meaningful way. A further negative impact from inadequate consultations has been a general feeling among the communities consulted during this mission that the solutions delivered by previous projects have not met the actual needs of the people on those islands and have been unsuitably designed, located or installed.

Meaningful consultations will be an important part of this project throughout the entire project cycle and the ESMP will contain a Community Engagement Plan which will be implemented by trained a trained Communications Officer and a Gender Officer based in the PMU. The project budget ensures that the PMU is able to undertake the various consultations that will be required as part of the ESMP.

### **Equitable Access**

One of the Adaptation Fund Safeguard Principles focuses on Equitable Access of project benefits to all, especially marginalised and vulnerable groups. In the context of this project, the benefits can be expected to be freshwater security, improved sanitation and capacity building. There are several areas in the Project design where equitable access could be at risk if not carefully designed. Some of the key risk areas are: no formal agreement between landowner and MISE for installation sites; assets being installed on land leased by other institutions such as churches, schools, clinics, etc; lack of involvement of women, youth and other vulnerable groups in the development of the design solutions or trainings; and, failure to provide a back-up system to any solar pumps installed.

### Grievance Redress Mechanism

Any parties wishing to raise grievances caused by or associated with the Project will be able to do so. In the first instance grievances will be managed by the EE Project Management Unit.

A grievance redress mechanism (GRM) is presented below to uphold the Project's social and environmental safeguards performance. The purpose of the GRM is to record and address any complaints that may arise during the implementation phase of the Project and/or any future operational issues that have the potential to be designed out during implementation phase. It should address concerns and complaints promptly and transparently with no impacts (cost, discrimination) for any reports made by project affected people (APs). The GRM works within existing legal and cultural frameworks, providing an additional opportunity to resolve grievances at the local, project level.

The key objectives of the GRM are:

- Record, categorize and prioritize the grievances;
- Settle the grievances via consultation with all stakeholders (and inform those stakeholders of the solutions);
- Forward any unresolved cases to the relevant authority.

Community level grievances are most likely with the proposed project.

The following process will be used to address the issues and concerns that an affected party (AP) may have. The key point of contact for the AP will be the Island Council who will likely liaise directly with the Contractor, Supervisor or PMU directly. The party receiving the complaint will receive and document all matters and issues of concern from the local community and forward copies of all grievances to the Project Manager.

At all times it is the responsibility of the Project Manager to record, manage and close all grievances. Management of grievances may include issuing instructions to the relevant party to resolve the matter. If the Contractor receives the grievance and is able to effectively resolve the matter to the satisfaction of the AP, the Contractor will provide the Project Manager with the details who will then record the matter.

For concerns such as damage to non-land assets, etc., the AP will discuss this with the IC, who will then raise the matter immediately with the offending party or their supervisors, if unresolved at the Project site. If the concern can be addressed without delay, and the outcome is satisfactory to the AP, the matter is closed. The Contractor will provide a report to the Project Manager as soon as the complaint has been resolved.

For more extensive complaints such as damage to buildings or land issues such Project/Contractor's encroachment on someone's land, the Project Manager will document and record the grievance and manage the response process. APs can submit these types of complaints through any number of channels including via the village council or other third party; directly to the Contractor or project team; in writing; anonymously; verbally; etc. The complaint must be acknowledged within 24 hours of it being lodged. The timing and manner in which it will be resolved will be conveyed to the AP within 48 hours. The delegated party will provide a corrective action report to the Project Manager as soon as the action has been taken.

Should the complainant remain unsatisfied with the response of the delegated party, the complaint will be referred by the Project Manager to the IE, SPREP.

All grievances received and handled will be reported by MISE to SPREP as the IE via periodic reporting. SPREP will review the handling of grievances to ensure they have been handled correctly.

The five-step grievance management process will be applied to the Project by the following process:

Table 6: Grievance Redress process in tabulated form

Step	Application/How	Responsibility	
Publicise the process	Develop a procedure which explains how the grievance mechanism will work on the specific project site	SPREP, MISE	
	Present the grievance mechanism at a public meeting help with affected communities	MISE PMU	
	Identify locations to receive grievances and ensure accessibility to all affected stakeholders	Receiving authorities (Island Councils, Village Leaders,	
Receive and register	Recognise that some grievances may be submitted in writing while others will be communicated verbally. All grievances are to be	Construction Supervisors), MISE PMU	

		<del> </del>	
	treated with the same level of		
	seriousness and respect.		
	Log all complaints into a database		
	Review and investigate grievances		
	Explain the process and the		
Povious and investigate griovances	timeframe for the GRM process	MISE PMU	
Review and investigate grievances	Appoint an appropriate person to		
	obtain information and		
	investigate.		
	Develop a proposed resolution	MISE PMU	
	process, involving communities		
	where appropriate		
	Implement the agreed solution		
	Follow-up with complainant to		
Develop resolution options,	ensure satisfaction		
response to grievances and	If unsatisfied: Discuss further		
closeout	options. Identify local partners	MISE PMU and Receiving	
	who might be able to assist in	Authority	
	finding solutions	,	
	If still unresolved, refer matter to		
	third-party mediation or external		
	review.		
	Regularly monitor the number and		
	type of grievances received,		
	resolved and outstanding	MISE, SPREP	
Monitor and Evaluate	Evaluate trends over time and	TANGE, OF INE	
Wilding and Evaluate	stages of project development		
	Report all grievances to the SPREP	MISE	
	via relevant periodic reporting	IVIIJE	
	via relevant periodic reporting		

SPREP will also maintain an email-based grievance mechanism, so that the public can also lodge grievances directly to SPREP, should they wish to do so. Lodgment of grievances will follow the processes set out in the SPREP Fraud Manual (See website here: <a href="http://www.sprep.org/corporate-documents/sprep-fraud-manual">http://www.sprep.org/corporate-documents/sprep-fraud-manual</a>).

### **Environmental and Social Impacts**

The Project has the potential to create a variety of impacts through the implementation of the proposed project activities. These potential impacts can either be positive or negative depending on the receptors involved and the activity. The impact of this Project on the physical, biological and social environment has been assessed to determine likelihood and identify effective mitigation measures.

There are site-specific and component specific impacts which have been identified and of those identified, only the key impacts requiring specific mitigation are discussed below. All impacts (including minor) are addressed through mitigation measures included in the management plans in Section 6.

Impacts below are presented under the associated impact generating activity.

### Water Security Investments

The following potential significant impacts have been identified in relation to activities under this component which provides for the installation and/or repair of rainwater harvesting systems, groundwater wells and self-composting toilets.

### **Environmental Impacts**

### *Construction of Infrastructure*

- 1. Construction of water security investments will create opportunities for pollution of water and soils from concrete slurry.
- 2. Overburdening of islands existing solid waste systems and pollution (from leachate into ground water or direct dumping of waste into marine environment) stemming from poor solid waste management practices.

#### Protective measures

- All concrete production will be undertaken on impermeable surfaces and the area will be bunded to prevent contaminated run off or wastewater/slurry entering the environment.
- All excess concrete will be allowed to harden before being disposed of or donated to the communities for use as clean fill.
- All solid waste, construction waste and construction packaging materials will be removed off island, unless required by the communities for recycling or reuse.

### **Social Impacts**

### Water Infrastructure Site Selection

- Installation of any physical interventions on privately owned land carries the risk of limiting access if the landowner choses to query or dispute the use of his land once the Project is completed.
- 2. In addition to this, any interventions which involve community access to improved ground water wells on private land carry with it the need for landowner to agree to long term management of the land surrounding the wells to avoid contamination of the water source. For example, placement of pig pens, waste collection pit latrines, etc., placed near the well head has the potential to introduce contaminated leachate into the water source.
- 3. Previous outer island water security projects in Kiribati have found that installation of rainwater harvesting systems on buildings such as churches or schools have led to a lack of

- equitable access to the water through limited times of day for allowing water access, limited access to church members, selling water as a mechanism for raising funds.
- 4. Land use management around well heads is not well enforced leading to potential contamination of the well water from land activities (piggeries, solid waste accumulation, etc.)

### Protective measures

- Consultations with the landowners will be ongoing through the design process.
- No installations will be made on private land without a formal registered lease between the landowner and MISE being in place.
- All water security investments will be made on land specifically leased for this purpose and not tied to usage restrictions by third parties.
- Leases will include the MISE standard land use 'buffer zone' required around well heads.
- There are two methods for formally securing land. Either one of these methods (as follows) shall be used in all instances:
  - Lease Agreements
    - Consultations with correctly identified landowner to get agreement over leasing identified land. Identify correct landowner with the clerks on the outer islands.
    - 2. The landowner and the islands magistrate undertake boundary determination of the site together.
    - 3. The Court Clerk minutes the boundary determination and writes to the lands office on Tarawa to request a land survey.
    - 4. Lands survey team is sent from Tarawa to undertake a formal survey of the identified subdivision. This is normally paid for by the Island Council, but the process can be expedited if the Project pays for the survey and travel costs. Survey fee is \$33.75 per subdivision plus logistics.
    - 5. The survey data is passed to the cartographers at the central Lands Office to map and the lease is issued based on this map. The lease will be certified in the islands court and returned to the central Lands Office to be registered.
    - 6. The Lands Payment Clerk calculates the rate to pay and centralized payment from the Lands Office is made to the landowner each January.
  - Voluntary Donation of Land
    - 1. Steps 1 to 4 is the same as for the Lease Agreement process above.
    - 2. The survey data is passed to the cartographers at the central Lands Office to map and a modified lease agreement is issued based on this map.
    - 3. The modified lease agreement is returned to the Island Court and registered by the Court Clerk on the island.
- Any trees which are removed from leased or donated land for the Project will be paid for by the Project. The trees will be identified and valued by the Lands Survey team during the surveying. Non-land assets such as trees have a compensatory value which is set by the GoK.

### Extraction of Well Water

1. Some methods of collecting water from well heads have the potential to contaminate both the water collected and the water in the well. If the collecting scoop is stored on the ground around the well, it has the potential to collected pathogens or contaminates from the soil

- surrounding the well head. This then has the potential to transfer into the ground water or into the water that has been collected creating a public health risk.
- 2. Solar or electrical pumps are often used as a way to extract water from wells without having to 'touch' the water with a contaminated bucket or scoop. Pumps introduce a risk to the use of the well as they will inevitably break down and are often not able to be replaced or repaired in the Pacific Islands meaning communities will revert back to the bucket or scoop.
- 3. Uncovered wells allow for manual bucket collection of water but increase the risk of well contamination from run off, mosquitos and contamination from debris and detritus.

### Protective measures:

- All wells targeted under the Project will be covered.
- Use the Kiribati designed 'Tamana' pump to extract water. This pump required no electrical
  motor and is built from various sizes and lengths of PVC piping. This design is widely used
  throughout Kiribati to extract water with a great degree of success. The Tamana Pump's basic
  components are 25mm PVC pipe, usually up to 30m long; a 50mm PVC pipe, 1m long; 1 25mm
  to 50mm, 45o PVC reducer bend; a 25mm elbow; a 25mm PVC male adaptor; a foot valve;
  and, a piston made of one-half in PVC piping<sup>115</sup>.
- All electrical pumps installed will have a manual back up system in place of either a Tamana pump for moving water across distances, or the 'Abaiang' Pump for pumping water from a well to a header tank.
- The design solutions will minimise the use of electric (including solar) pumps and maximise the MISE standards for manual pumps and gravity fed systems.
- Conduct training and capacity building workshops for communities (including women and youth) for manual pump building and maintenance and well covering techniques.

### Failure of Pumps

Reliance on electric (including solar) pumps leaves an inherent vulnerability in the water security system due to the likely faults that the pumps will experience. The MISE Water Technicians are trained to maintain and repair the pumps, however this level of dependence on one person for the ongoing security of the water distribution systems is unsustainable and reduces the resilience of the community to climactic events.

#### **Protective Measures**

- All electrical pumps installed will have a manual back up system in place of either a Tamana pump for moving water across distances, or the 'Abaiang' Pump for pumping water from a well to a header tank. Manual pumps will be built using the MISE standards and specifications.
- The design solutions will minimise the use of electric (including solar) pumps and maximise the MISE standards for manual pumps and gravity fed systems.
- Any electric pumps installed will be compliant with the MISE specifications and brands preferences.
- MISE Water Technicians will be offered upskilling to expand their knowledge and ability to repair pumps in the field.
- Youth and Women will be provided training on the repair and maintenance of manual pumps, the Water Technician will be required to inspect all repairs.

<sup>115</sup> http://www.unep.or.jp/ietc/Publications/TechPublications/TechPub-8d/kiribati1.asp

• All groups who request participation in technical training or capacity building will be enabled to participate.

### Community Engagement

Lessons learnt from previous outer island water security projects has demonstrated that a lack of community support to the plans is directly linked to the success or failure of project activities. A failure to engage with the wider community on a regular and meaningful basis can lead to decisions being made which disenfranchise the community members and support being withdrawn from the Project. Specifically, the lessons learnt highlighted to this project by the outer islands from other projects include:

- 1. Expectation of the community providing free labour to the Project makes assumptions about the available free time of community members and doesn't consider their existing obligations towards income generating and subsistence activities.
- 2. The youth are often the community members who are expected to provide labour, however they are often not involved in the consultation processes or the capacity building opportunities due to budgetary constraints.
- 3. The cultural context of the islands means that it is oftentimes difficult or inappropriate for women or youth to contribute to discussions or consultations held in the Maneaba setting which results in the Project not being truly reflective of the needs of these groups and not benefitting from their input.
- 4. The importance of the relationship between the Island Council and the Old Men's Groups have not always been realized during project planning and implementation therefore the dissemination of project information and garnering of community support for the Projects has not been as effective as it should have been.
- 5. The 'top down' approach to consultations (where the Project meets with local government stakeholders and instructions trickle down to the community) does not give the community members an opportunity to fully understand the Project and to 'buy in' to its activities.

### Protective Measures:

- Community members will not be required to provide free labour, workers will be paid for their work.
- The ESMP has developed a Stakeholder Engagement and Consultation Plan which will be fully resourced by the Project budget and will be implemented by the MISE PMU Communications and Outreach Officer.
- The projects Gender Action Plan also has requirements for inclusive consultations and will be implemented by the PMU Gender Officer.
- The ESMP and Gender Action Plan should be considered as one document for the purposes of consultations and the Communications and Outreach Officer and Gender Officer will work together to implement.
- The project is designed to include an island level 'sign off' on all key decisions to ensure that island support is built into project design.

### Design of Self Composting Toilets (SCT)

While the installation of SCTs is not a confirmed final design solution for this project, they are a popular choice for many water security projects and, as such there are lessons to be learnt from the installation of these units in other islands.

- 1. If SCT are designed in such a way to allow too much light into the toilet itself the result is an over-use of bulking agent<sup>116</sup> to cover the sight of human waste. Overuse of the bulking agent will result in a poor compositing process, drying out of the pile and an increased effort to source and refill the bulking agent container. Additionally, the idea of using the SCT is not attractive to many users if they can see the waste pile as it gives the impression of sitting on top of someone else's business. Designs of SCT in the Pacific Islands have frequently neglected this aspect of design. <sup>117</sup>
- 2. A key element in the success of a SCT is the free availability of a bulking agent. Bulking agents provide a dry high carbon source which is critical for the composting process. A significant problem with SCTs in the Pacific Islands has been to find a free bulking agent to use with the toilets. Where no bulking agent is used, the toilet won't work well, will likely smell and the composting process is disrupted. People are likely to abandon SCT if they do smell. Most SCT deigns used in the Pacific Islands are based on a NZ or Australian model which used sawdust as the bulking agent. This is often not available in an atoll island. Casuarina needles have been used in Kiribati but may not be available in the Project sites. Another source of bulking agent is coconut husk fibers which are pulled out, so it is very loose. This option might create an additional burden on women who are likely to be the ones responsible for maintaining and cleaning the SCTs. A third option for the Project sites is dry brown leaf litter which is often swept up during yard cleaning activities and may be both abundant and require little additional effort to collect. A bucket of brown leaf litter can last several weeks if properly applied.
- 3. If the SCT is designed with a urine separation facility which can either drain into plants or be collected in a container for use as a soil conditioner. Urine is sterile, not normally containing pathogens, so it is safe to handle but often smells strong due to the ammonia in it and is not pleasant to have within a community.
- 4. The location of SCTs need to be culturally appropriate to ensure that they will be used by the community who often practice defecation in private areas of bushland rather than in central communal areas.

### Protective measures:

- Ensure the waste pile is some distance below the toilet seat and that little light is getting in so that it is hard to see into the toilet. The design should use a pedestal with a round hole at the lower end rather than a toilet seat placed onto a box.
- Consultations with the communities to discuss their preferred bulking agent and also raise awareness of the likely additional workload and importance of using this bulking agent. All consultations to be undertaken in such a way to ensure meaningful input by women.

<sup>&</sup>lt;sup>116</sup> Bulking agent is a dry high carbon material (such as sawdust or leaf litter) which provides carbon to mix with the high nitrogen of human waste. This ensures that proper composting can take place.

<sup>117</sup> Compost Toilets and the Potential for use in the Pacific Islands, SPC, April 2017

- Banana circles planted close to the toilet to take the urine drain and process the leachate from the toilet is a very effective and sanitary solution
- The SCT designers should be required to use the SPREP document 'Composting toilets and the
  potential for use in the Pacific Islands' as a guide for considerate design of SCTs at the Project
  sites.

### Use and Maintenance of Self Composting Toilets

- 1. Maintenance of the SCT will often fall to women to undertake creating an additional burden on their workload.
- 2. All known pathogens (including Round Worm) will die outside the human body within 2 years in the Pacific Islands. Poor maintenance of SCTs will lead to pathogens remaining active in the mix. Poor maintenance of the SCT includes lack of bulking agent availability, lid not being kept closed and chamber not being emptied according to schedule.
- 3. Poor maintenance of SCTS will also lead to the toilets being abandoned due to lack of cleanliness and bad smells.
- 4. Not all SCTs are designed to house compost for 2 years in the chamber, therefore secondary processing in a separate container is required to make the compost sanitary and kill all pathogens. This requires the compost to be in a healthy state in the first instance before it is transferred, otherwise the secondary process will not be effective. The longer the compost remains in the toilet chamber the better, but it should be for at least 6 months to ensure that it is safe to handle (with sanitary precautions). The secondary processing site is vulnerable to run off, rodent access or public access (public health issues) if it is not contained in a secure manner.
- 5. The 2-year-old compost can be used on tree crops. The compost should not be used directly on vegetable crops as there is a potential risk of food contamination if the compost has not been correctly processed.

### Protective measures:

- Detailed training on the need for and correct method of SCT maintenance should be given to both men and women. Separate consultations should be held with women to get their input and opinion on the likely success of the SCT maintenance given that this will likely fall to them. Equal gender representation is important during trainings to ensure that men feel responsibility towards this task and do not see it as a 'women's job'. An understanding of local traditions and customs is needed for this as discussion of sanitary matters is often 'tapu' and can be difficult to get input. A local language speaker should lead these trainings and discussions rather than any international representatives.
- Maintenance and monitoring of the secondary processing container needs to be undertaken to ensure that it is meeting all necessary standards for correct processing.
- Information posters should be installed in communities to ensure ongoing reminders of correct use and maintenance of SCTs.
- Provide training on when and where to use the compost. Training should include: no use on
  food crops around harvesting time to provide additional time for any remaining pathogens to
  die off, after compost has been spread cover it with mulch to avoid the possibility of the
  compost drying to dust and being carried by the wind, it is best to dig the compost into the
  ground, do not use on ground being prepared for vegetable crops, do not apply directly on

Enhancing the Resilience of the Outer Islands of Kiribati Environmental and Social Management Plan (ESMP) Rev B November 2019

vegetable crops, if compost is fully matured and older than 3 years then all pathogens will be dead and the compost will be safe to use for any kind of agriculture.

## **Environmental and Social Management Plans**

#### Introduction

Sections 6.2 below contains the required management plan for the physical investments as well as the associated Monitoring Plan for each of the physical investment areas. The management plan includes measures to satisfy both National legislation as well as the Adaption Fund (and SPREPs) safeguard policies. They describe details of the mitigation measures required, the responsible entity and the applicable project phase.

Monitoring Plans are also provided for physical investments. These plans include items which require a one-off check prior to commencement of works and parameters which need to be monitored weekly to ensure ongoing compliance during construction phase. Where appropriate, there are also recommended monitoring requirements for the operational phase of the works, however these will be the responsibility of the relevant authority to include in their own maintenance arrangements after project completion.

Section 6.3 provides the Project team for a guide to site selection for water security investments, particularly the sites for well upgrades. These tend to be 'rules of thumbs' and will need to be applied in the context each village.

Section 6.4 provides some higher-level guidance to the EE and IE on how to ensure environmental and social safeguards are implemented into the technical advisory activities. This ensures that all contracts, TORs, policies, plans, frameworks, etc developed under this project are screened to ensure that the development process and the recommendations follow the principles of the Adaptation Fund.

## Management Plan for Water Security Measures Environmental and Social Management Plan

Activity	Significant Potential Impacts	Mitigation Measures	Cost	Timing/ Duration	Who Implements	Who Supervises
1 Design/Pre-Cor	struction Phase – Water Security Mea	sures				
Site Selection for Water Security Investments	Equitable access to communal water supply compromise if investment is installed on private land without formal lease agreement in place, if land use around well head isn't managed and if investments are installed on land owned by other institutions.	<ul> <li>Consultations with the landowners will be ongoing through the design process.</li> <li>No installations will be made on private land without a formal registered lease between the landowner and MISE being in place.</li> <li>All water security investments will be made on land specifically leased for this purpose and not tied to usage restrictions by third parties.</li> <li>Leases will include the MISE standard land use 'buffer zone' required around well heads.</li> <li>The correct process for leasing as detailed in this ESMP shall be used in all instances.</li> <li>No compulsory land acquisition will be used for any investment.</li> </ul>	Included in ESMP Budget	During project scoping period	PMU Comms Officer	Technical Coordinator
Design of Toilets	Lack of use of any toilet facilities is design and location are not culturally appropriate	<ul> <li>Implement the Stakeholder Engagement and Consultation Plan to assist selection of appropriate toilet systems and installation sites.</li> </ul>	Included in ESMP Budget	During project scoping period	PMU Comms Officer	Technical Coordinator
	Self-Composting Toilet (SCT) design allows too much light into toilet chamber causing to user to see other human waste leading to overuse of bulking agent and/or abandonment of SCT.	<ul> <li>Ensure the waste pile is some distance below the toilet seat and that little light is getting in so that it is hard to see into the toilet. The design should use a pedestal with a round hole at the lower end rather than a toilet seat placed onto a box.</li> <li>The SCT designers are required to use the SPC document 'Composting toilets and the potential for use in the Pacific Islands' as a guide for considerate design of SCTs at the Project sites (https://integre.spc.int/images/telechargements/comp ost_toilets_and_the_potential_for_use_in_the_Pac_isla ndsANG.pdf).</li> </ul>	Part of standard design costs	During design	Designers	Technical Coordinator

Activity	Significant Potential Impacts	Mitigation Measures	Cost	Timing/ Duration	Who Implements	Who Supervises
	Lack of readily accessible and easily gathered bulking agent leading to disrupted composting process, foul odours, additional burden on women to gather some types of bulking agent and/or abandonment of composting toilets	preferred bulking agent and also raise awareness of the likely additional workload and importance of using this bulking agent. All consultations to be undertaken in such a way to ensure meaningful input by women.	Part of standard design costs	During design	Designers	Technical Coordinator
	Urine separation facility can lead to foul smelling odour from soils receiving output waste	<ul> <li>Banana circles planted close to the toilet to take the urine drain and process the leachate from the toilet is a very effective and sanitary solution</li> <li>The SCT designers should be required to use the SPC document 'Composting toilets and the potential for use in the Pacific Islands' as a guide for considerate design of SCTs at the Project sites.</li> </ul>	Part of standard design costs	During Design	Designer & Community	Technical Coordinator
Design of water extraction from wells	For mechanical extraction, risk of failure of electrical (including solar) pumps	<ul> <li>Use the Kiribati designed 'Tamana' pump to extract water. This pump required no electrical motor and is built from various sizes and lengths of PVC piping. This design is widely used throughout Kiribati to extract water with a great degree of success. The Tamana Pump's basic components are 25mm PVC pipe, usually up to 30m long; a 50mm PVC pipe, 1m long; 1 25mm to 50mm, 45o PVC reducer bend; a 25mm elbow; a 25mm PVC male adaptor; a foot valve; and, a piston made of one-half in PVC piping.</li> <li>The design solutions will minimise the use of electric (including solar) pumps and maximise the MISE standards for manual pumps and gravity fed systems</li> <li>All electrical pumps installed will have a manual back up system in place of either a Tamana pump for moving water across distances, or the 'Abaiang' Pump for pumping well water to a header tank.</li> <li>Any electric pumps installed will be compliant with the MISE specifications and brands preferences.</li> </ul>	Design elements – part of standard design costs  Capacity building elements - Included in Project budget	During Design	Project designers	Technical Coordinator

Activity	Significant Potential Impacts	Mitigation Measures	Cost	Timing/ Duration	Who Implements	Who Supervises
	Potential contamination of open	<ul> <li>MISE Water Technicians will be offered upskilling to expand their knowledge and ability to repair pumps in the field.</li> <li>Youth and Women will be provided training on the repair and maintenance of manual pumps, the Water Technician will still be required to inspect all repairs.</li> <li>All groups who request participation in technical training or capacity building will be enabled to participate.</li> <li>All wells targeted under this project will be covered.</li> </ul>	Included in	Prior to	Project	Technical
	wells from run off, debris and mosquitos	<ul> <li>Use the Tamana pump (to MISE specifications) to extract water.</li> <li>Capacity building for all interested community members (including women and youth) for manual pump building and maintenance and well covering techniques.</li> </ul>	Project budget	finalization of designs	designers	Coordinator
Community Engagement	Disengagement of the community from the Project process and lack of 'buy in' leading to difficulties during implementation	<ul> <li>Community members will not be required to provide free labour, workers will be paid for their work.</li> <li>The ESMP has developed a Stakeholder Engagement and Consultation Plan which will be fully resourced by the Project budget and will be implemented by the MISE PMU Communications and Outreach Officer.</li> <li>The projects Gender Action Plan also has requirements for inclusive consultations and will be implemented by the PMU Gender Officer.</li> <li>The ESMP and Gender Action Plan should be considered as one document for the purposes of consultations and the Communications and Outreach Officer and Gender Officer will work together to implement.</li> <li>The project is designed to include an island level 'sign off' on all key decisions to ensure that island support is built into project design.</li> </ul>	Included in ESMP Budget	Ongoing throughout Design	PMU Comms Officer	PMU Project Manager
Construction Pha	se – Water Security Intervention					
Solid waste production during construction	Overburden on existing waste management practices	<ul> <li>All solid waste will be securely stored at construction laydown site until disposal.</li> <li>Solid waste which cannot be reused, recycled, composted or otherwise utilised by the community will</li> </ul>	Part of Standard Practices	Throughout construction	Contractor	Project Managemen t Unit

Activity	Significant Potential Impacts	Mitigation Measures	Cost	Timing/ Duration	Who Implements	Who Supervises
		be removed from the island and disposed of at a permitted landfill on the main island of that state.				
Operation of laydown site	Environmental risks to ground water, coastal water and soil from poorly planned and managed construction staging and laydown site	<ul> <li>Laydown areas will be sited on public or government owned land.</li> <li>Areas will be securely fenced.</li> <li>Bunded and covered areas will be installed for the storage and handling of hazardous materials and/or substances, the wash down of machinery and the preparation of concrete.</li> <li>Run off from these bunded areas will be collected, treated and tested before being either reused for construction purposes or allowed to discharge into the ground, away from the marine environment. Discharge will be at a rate to allow absorption without causing surface flooding.</li> <li>Segregated storage for solid waste will be provided. This area will be clearly marked and designed to ensure that as waste is secure.</li> <li>Water conservation measures will be implemented, and workers trained on this.</li> <li>Regular inspection of machinery to ensure it is in good working order.</li> </ul>	Part of Standard Practices	Throughout construction	Contractor	Project Managemen t Unit
Concrete production for foundation pads or well heads	Ground water pollution	<ul> <li>Concrete will be prepared on bunded and covered hard stand surface of laydown areas.</li> <li>All wastewater from concrete production will be collected and treated to lower the pH and allow particulates to settle out before being recycled for construction purposes.</li> <li>Slurry from concrete production will be collected and treated. Treatment can vary depending on viscosity of slurry but can include the same measures described for treating concrete wastewater or can be by facilitating the solidification of the slurry to form a gel which can be stored and disposed of according to the Solid Waste Management Plan.</li> </ul>	Part of standard practices	Throughout construction	Contractor	Project Managemen t Unit

Activity	Significant Potential Impacts	Mitigation Measures	Cost	Timing/ Duration	Who Implements	Who Supervises
		<ul> <li>Solid and cured concrete waste is considered safe to be reused by the community for infrastructure maintenance.</li> <li>The Contractor's will have a spill response plan in place to manage accidental spills or leakages of concrete wastewater or slurry.</li> </ul>				
Community Engagement	Lack of progress or support towards construction	<ul> <li>The ESMP has developed a Stakeholder Engagement and Consultation Plan which will be fully resourced by the Project budget and will be implemented by the MISE PMU Communications and Outreach Officer.</li> <li>The projects Gender Action Plan also has requirements for inclusive consultations and will be implemented by the PMU Gender Officer.</li> <li>The ESMP and Gender Action Plan should be considered as one document for the purposes of consultations and the Communications and Outreach Officer and Gender Officer will work together to implement.</li> </ul>	Included in ESMP Budget	Throughout implementation	PMU Comms Officer	PMU Project Manager
Operation Phase	- Water Security Interventions	-				
Maintenance of water harvesting and ground water systems (household)	Contamination of harvested water from dirty guttering and/or mosquito infiltration of storage tank  Interruption of household supply through broken pumps	<ul> <li>Training materials to be developed in local language to cover the key areas of maintenance – Tamana pump repair, period clearing or gutters, maintenance of any mosquito screens, etc.</li> <li>Detailed training on the need for and correct method of maintenance will be given to both men and women during project implementation.</li> <li>Information posters should be installed in communities to ensure ongoing reminders of correct use and maintenance.</li> </ul>	Included in Project Budget	Ongoing after project completion	Project Coordinating Unit	MISE

Activity	Significant Potential Impacts	Mitigation Measures	Cost	Timing/ Duration	Who Implements	Who Supervises
Use and Maintenance of Self Composting Toilets	Poor maintenance of SCTs will lead to pathogens remaining active in the compost mix.	<ul> <li>Training materials to be developed in local language to cover the key areas of maintenance – lack of available bulking agent, lid not being kept closed, chamber not being emptied according to designers schedule.</li> <li>Detailed training on the need for and correct method of SCT maintenance should be given to both men and women.</li> <li>Information posters should be installed in communities to ensure ongoing reminders of correct use and maintenance of SCTs.</li> </ul>	Included in Project Budget	Ongoing after project completion	Project Coordinating Unit	MISE

## Monitoring Plan for Water Security Interventions

Activity	Mitigation Measures	Monitoring / Frequency When Who will monitor		Supervision	
1 Design/Pre-Construction	n Phase – Water Security Measures				
Site Selection for Investments	<ul> <li>through the design process.</li> <li>No installations will be made on private land without a formal registered lease between the landowner and MISE being in place.</li> <li>All water security investments will be made on land specifically leased for this purpose and not tied to usage restrictions by third parties.</li> <li>Leases will include the MISE standard land use 'buffer zone' required around well heads.</li> <li>The correct process for leasing as detailed in this ESMP shall be used in all instances.</li> <li>No compulsory land acquisition will be used for any investment.</li> </ul>	One off: Signed land lease sighted for all installations on private land. Lease to include land use 'buffer zone' from well head as per MISE policy standards.	Prior to finalization of site selection	MISE	SPREP
Design of Toilets	<ul> <li>Implement the Stakeholder Engagement and Consultation Plan to assist selection of appropriate toilet systems and installation sites.</li> </ul>	One off: Community input is evidenced in selection of final design and site	Prior to approval of design	MISE	SPREP
	<ul> <li>Ensure any SCT waste pile is some distance below the toilet seat and that little light is getting in so that it is hard to see into the toilet. The design should use a pedestal with a round hole at the lower end rather than a toilet seat placed onto a box.</li> <li>The SCT designers are required to use the SPC document 'Composting toilets and the potential for use in the Pacific Islands' as a guide for considerate design of SCTs at the Project sites.</li> </ul>	One off: Design of SCT to ensure it meets these standards	Prior to approval of design	MISE	SPREP
	<ul> <li>Consultations with the communities to discuss their preferred bulking agent and also raise awareness of the likely additional workload and importance of using this bulking agent. All consultations to be undertaken in such a way to ensure meaningful input by women.</li> <li>The SCT designers are required to use the SCT document 'Composting toilets and the potential for use in the Pacific Islands' as a guide for considerate design of SCTs at the Project sites.</li> </ul>	One off: Evidence that bulking agent has been selected based on community consultation	Prior to approval of design	MISE	SPREP

Activity	Mitigation Measures	Monitoring / Frequency	When	Who will monitor	Supervision
	<ul> <li>Banana circles planted close to the toilet to take the urine drain and process the leachate from the toilet is a very effective and sanitary solution</li> <li>The SCT designers should be required to use the SPC document 'Composting toilets and the potential for use in the Pacific Islands' as a guide for considerate design of SCTs at the Project sites.</li> </ul>	One off: design incorporates banana circle and evidence that this has been consulted with the community	Prior to approval of design	MISE	SPREP
Design of water extraction from wells	<ul> <li>Use the Kiribati designed 'Tamana' pump to extract water.</li> <li>The design solutions will minimise the use of electric (including solar) pumps and maximise the MISE standards for manual pumps and gravity fed systems</li> <li>All electrical pumps installed will have a manual back up system in place of either a Tamana pump for moving water across distances, or the 'Abaiang' Pump for pumping well water to a header tank.</li> <li>Any electric pumps installed will be compliant with the MISE specifications and brands preferences.</li> <li>MISE Water Technicians will be offered upskilling to expand their knowledge and ability to repair pumps in the field.</li> <li>Youth and Women will be provided training on the repair and maintenance of manual pumps, the Water Technician will still be required to inspect all repairs.</li> <li>All groups who request participation in technical training or capacity building will be enabled to participate.</li> </ul>	One off:  Design incorporates Tamana pump for all upgraded well heads  Design incorporates back up manual pump for electrical pumps  Training has been offered and planning is underway	Prior to approval of final design	MISE	SPREP
	<ul> <li>All wells targeted under this project will be covered.</li> <li>Use the Tamana pump (to MISE specifications) to extract water.</li> <li>Capacity building for all interested community members (including women and youth) for manual pump building and maintenance and well covering techniques.</li> </ul>	One off:  All wells are designed to be covered  Households have manual pumps  Training has been offered and planning is underway	Prior to approval of final design	MISE	SPREP

Activity	Mitigation Measures	Monitoring / Frequency	When	Who will monitor	Supervision
Community engagement	<ul> <li>Community members will not be required to provide free labour, workers will be paid for their work.</li> <li>The ESMP has developed a Stakeholder Engagement and Consultation Plan which will be fully resourced by the Project budget and will be implemented by the MISE PMU Communications and Outreach Officer.</li> <li>The projects Gender Action Plan also has requirements for inclusive consultations and will be implemented by the PMU Gender Officer.</li> <li>The ESMP and Gender Action Plan should be considered as one document for the purposes of consultations and the Communications and Outreach Officer and Gender Officer will work together to implement.</li> <li>The project is designed to include an island level 'sign off' on all key decisions to ensure that island support is built into project design.</li> </ul>	One off per island: agreements with communities do not require 'free labour'.  Design solutions are approved by Island Councils  Periodic:  SECP and GAP consultation requirements are being implemented correctly.	Ongoing throughout	MISE	SPREP
Construction Phase – Water	er Security Measures				
Solid waste production during construction	<ul> <li>All solid waste will be securely stored at construction laydown site until disposal.</li> <li>Solid waste which cannot be reused, recycled, composted or otherwise utilised by the community will be removed from the island and disposed of at a permitted landfill on the main island of that state.</li> </ul>	Weekly: Waste collection at laydown area is secure, well signed and clean.  Good housekeeping around project sites.  Waste is being stored neatly prior to disposal.	For duration of works	Project Management Unit	MISE
Operation of laydown site	<ul> <li>Laydown areas will be sited on public or government owned land.</li> <li>Bunded and covered areas will be installed for the storage and handling of hazardous materials and/or substances, the wash down of machinery and the preparation of concrete.</li> <li>Run off from these bunded areas will be collected, treated and tested before being either reused for construction purposes or allowed to discharge into the ground, away from the marine environment.</li> </ul>	One off: All mitigation measures are in place	Prior to commencement of works	Project Management Unit	MISE

Activity	Mitigation Measures	Monitoring / Frequency	When	Who will monitor	Supervision
	Discharge will be at a rate to allow absorption without causing surface flooding  Segregated storage for solid waste will be provided. This area will be clearly marked and designed to ensure that as waste is secure.  Water conservation measures will be implemented, and workers trained on this.  Regular inspection of machinery to ensure it is in good working order.	Weekly: all mitigation measures are in place and functional as per ESMP.	For duration of works.	Project Unit	MISE
Concrete production for foundation pads or well heads	<ul> <li>Concrete will be prepared on bunded and covered hard stand surface of laydown areas.</li> <li>All wastewater from concrete production will be collected and treated to lower the pH and allow particulates to settle out before being recycled for construction purposes.</li> <li>Slurry from concrete production will be collected and treated. Treatment can vary depending on viscosity of slurry but can include the same measures described for treating concrete wastewater or can be by facilitating</li> </ul>	One off: all mitigation provisions are in place	Prior to commencement of concrete production	Project Unit	MISE
	<ul> <li>treating concrete wastewater of can be by facilitating the solidification of the slurry to form a gel which can be stored and disposed of according to the Solid Waste Management Plan.</li> <li>Solid and cured concrete waste is considered safe to be reused by the community for infrastructure maintenance.</li> <li>The Contractor's will have a spill response plan in place to manage accidental spills or leakages of concrete wastewater or slurry.</li> </ul>	Weekly: concrete production is occurring at designated area; water catchment and treatment systems are functional	During concrete production works	Project Unit	MISE

Activity	Mitigation Measures	Monitoring / Frequency	When	Who will monitor	Supervision
Community Engagement	<ul> <li>The ESMP has developed a Stakeholder Engagement and Consultation Plan which will be fully resourced by the Project budget and will be implemented by the MISE PMU Communications and Outreach Officer.</li> <li>The projects Gender Action Plan also has requirements for inclusive consultations and will be implemented by the PMU Gender Officer.</li> <li>The ESMP and Gender Action Plan should be considered as one document for the purposes of consultations and the Communications and Outreach Officer and Gender Officer will work together to implement.</li> </ul>	Periodic: SECP and GAP consultation requirements are being correctly implemented	In monthly reports	Project Manager	MISE
Operational Phase					
Maintenance of water harvesting systems	<ul> <li>Trainings and materials to be developed in local language to cover the key areas of maintenance – Tamana pump repair, period clearing or gutters, maintenance of any mosquito screens, etc.</li> <li>Detailed training on the need for and correct method of maintenance will be given to both men and women during project implementation.</li> <li>Information posters should be installed in communities to ensure ongoing reminders of correct use and maintenance.</li> </ul>	Periodic: all elements of water harvesting system are cleaned and functional	Prior to hand over	Project Management Unit	MISE
Use and Maintenance of Self Composting Toilets	<ul> <li>Training materials to be developed in local language to cover the key areas of maintenance – lack of available bulking agent, lid not being kept closed, chamber not being emptied according to designers schedule.</li> <li>Detailed training on the need for and correct method of SCT maintenance should be given to both men and women.</li> <li>Information posters should be installed in communities to ensure ongoing reminders of correct use and maintenance of SCTs.</li> </ul>	One off: training materials produced, training undertaken and posters in place	Prior to hand over of SCT	Project Management Unit	MISE

#### Site Selection for Water Security Interventions

Some guiding principles for the site selection for these activities are:

- Sites will be primarily selected based on evidence-based recommendations presented to the national and island governments by international experts.
- Any toilets should be sited so that they can be used safely by all members of the local community, including children, older people and pregnant women and so that eliminate threats to security of users especially women and girls, day and night.
- Sites should be selected to ensure fair and equitable access for all members of the community especially women.
- Ensure that any toilets have hand washing facilities.
- Women must be consulted on the design and location of water security interventions.

Another important thing to consider is contamination risk. *Table 7* below provides some similar 'rules of thumb' for minimising the risk of water contamination.

#### 1 Table 7: Minimum distances from sources of pollution<sup>118</sup>

Feature	Minimum distance from water source
Community-level solid waste dump	100m
Storage (or dumps) of petroleum, fertilisers or pesticides	100m
Places where animals are slaughtered	50m
Cemetery	50m
Toilets / latrines (open pit)	30m
Household waste dump	30m
Animal pens	30m
Laundry place	20m
Large trees with extensive root system	20m
Dwellings	10m

## Technical Assistance and Policy Development

#### Policy, Regulations and Plan Development

Any development of policies or programs will follow this ESMP and the Gender Action Plan to ensure that all affected parties are engaged in the process of development and that broader impacts on gender, environment, etc. are considered.

#### Gender Mainstreaming

The design of the Project requires equal and active participation, however, there is a risk that gender may not be mainstreamed into long term water resources management plans developed under this project.

<sup>&</sup>lt;sup>118</sup> Environmental assessment and risk screening for rural water supply. Consortium for Sustainable Water, Sanitation & Hygiene in Fragile Contexts, 2015.

In order to ensure these activities fully incorporates the AF Gender Policy, the PMU Gender Officer supported by an International gender specialist should undertake a gender-sensitive review of any policy frameworks and plans. The specialist should refer to experiences and tools from previous Climate Change Adaptation and Disaster Risk Management projects in the Pacific Islands, e.g. PACC, GCCA, IWRM, Pacific Gender & Climate Change Toolkit as well as the Adaptation Fund's Gender Policy and Action Plan and the associated guidelines for this plan. The findings from the review will be used to inform and strengthen the final outputs of these activities.

#### Consultants

Consultants will be required for the technical water assessment and design elements of the Project. They may also be required for activities which depend on behavioural change strategies such as the sanitation activities. TORs for any consultants will require the consultant to comply with the ESMP and the AF safeguards and gender policies.

For all technical assistance consultants this ESMP will be included in the TOR and final contract.

#### Capacity Building and Materials Development

Awareness materials will be developed and awareness raising activities will be undertaken under the Project aimed at the general public for raising awareness on climate change. Gender balance shall be considered during the activities to ensure that women are equally represented.

## **ESMP Implementation**

#### Integration of ESMP into Project Management

This ESMP will be included in all bid document packages.

The safeguards requirements of this ESMP will be referenced in appropriate parts of the technical specification, Contractors contract and any TORs for supervision or issued under the Project. The IE will be required to review all bid documents prior to approval.

Prior to project implementation, the PMU will be required to attend a safeguards workshop with the IE Safeguards Specialist to ensure that all parties understand their obligations under the requirements of the ESMP and the safeguard policy of the Adaptation Fund.

#### Roles and Responsibilities

Details of the roles assigned to various agencies / organizations are summarised below –

#### **Steering Committee**

The Project Steering Committee is formed of representatives from the IE (SPREP) and the EE (MISE) as well as other government ministries and other key project partners. The PSC will convene once a year to review annual work plans and budgets and make decisions about resource allocations consistent with performance and priorities agreed to by the group as a whole. The Ministry of Internal Affairs will be represented on the Project Steering Committee and be expected to report on any issues or feedback from the outer islands concerning this project through this mechanism and directly to the Project Management Unit.

#### Implementing Entity

SPREP is the accredited IE for this project and provides a Country Programme Officer and high-level project management support to the Executing Entity. As the accredited IE, SPREP is fully responsible (legally and financially) for the implementation of this project including the safeguards standards required by the Adaptation Fund. The IE:

- Acts as a focal point for communications with AF on project related matters;
- Ensures compliance with WB funding requirements, including safeguard compliance;
- Provide inputs into project scope and design;
- Provide additional technical capacity to PMU where required
- Updating the ESMP as necessary to reflect changes in the designs;

#### Project Management Unit under MISE

The Project Management Unit staff may include a: Project Manager, Technical Coordinator, Project Officer and Finance Manager - who will assist the Manager in the daily management and implementation of the Project and activities. A Communication & Outreach Manager, Gender Officer and Monitoring & Evaluation Officer will also be appointed to undertake the implementation of respective activities. Other staff may also be involved or appointed on a part-time or casual basis as the Project develops. Additional positions including a Gender Officer, Monitoring & Evaluation Officer and Communication & Outreach Manager will also be appointed to assist the Project Manager and Technical Coordinator in implementing key activities.

Outer Island Liaison Officers will be recruited to assist the Project team in implementing the activities on-ground. The Liaison Officers will be responsible for assisting in logistical arrangements, and engaging with the Outer Island Councils, decision-making bodies and other island groups to ensure information from the Project is communicated directly to the Islands.

The PMU will have the responsibility to oversee the implementation of the ESMP and their responsibilities include, but are not limited to:

- Acts on behalf of the Project Board and works closely with all contracted parties to ensure that project objectives are delivered in a compliant manner consistent with national and AF safeguard requirements;
- Monitor and evaluate project activities and outputs and report the findings to the IE by periodic progress reports. These reports will include all aspects of safeguards compliance of the Project including the results of scheduled monitoring, and instances of non-compliance, any environmental incidents and any GRM submissions/responses.
- Monitors and manages all complaints/incidents reported to the Project GRM;
- Updating the ESMP as necessary to reflect project change;
- Facilitate meaningful consultations with stakeholders and communities to enable them to provide meaningful input and direction into the Project;
- Publicly discloses any project information and reports including this ESMP;
- Receive and review monthly reports from Outer Island Liaison Officers and share reports.

The PMU National Project Coordinator will be responsible for overall project coordination and technical guidance and will support the procurement of various packages and studies. Technical staff will be recruited as necessary to support the implementation of technical advisory components.

#### **Technical Coordinator**

Due to the technical specifications of the proposed project, a Technical Coordinator will be recruited to support the Project Manager through the oversight and management of the activities under Component 3, 4 and 5 i.e. developing the evidence-base for decisions on water harvesting and supply, constructing the infrastructure required and providing input into the sanitation pilot programme. This will also include oversighting the contracts for construction supervisors, foremen and other consultancies as required. The Technical Coordinator will work closely with the Implementing Partners to ensure coordination and integration across the activities. The Technical Coordinator will be responsible for managing and supervising the construction supervisors, foremen and other associated roles with the implementation of interventions.

It is the Technical Coordinators responsibility to:

- Comply with this ESMP in the development of the detailed design, procurement bid documents and other advice to the PMU;
- Avoid or minimise environmental and social impacts by design;
- Undertake meaningful consultation with stakeholders to inform the design process.
- Coordinate the construction supervisors and foremen to undertake construction monitoring as required in this ESMP.

#### Contractors

This section is applicable to any party undertaking physical building works under any project activity. It is the Contractors responsibility to:

- Carry out the Project activities in accordance with the ESMP;
- Not to undertake any works or changes to works unless first approved in an updated ESMP;
- Participate in community consultations as required in this ESMP in coordination with the PMU;
- Advise the Technical Coordinator of any changes to works or methods that are outside the scope of the ESMP for updating;
- Post all notifications specified in this ESMP at the site entrance;
- Report all environmental and OHS incidents to the Technical Coordinator for any action;
- Provide reports of all safeguard monitoring, incidents, complaints and actions to the Technical Coordinator;
- Maintain a database of all complaints, incidents or grievances received. Any issues which cannot be dealt with immediately should be reported to the Project Manager.

## Technical Advisors / Consultants

All technical advisors are required to comply with the ESMP and Safeguards Policy more broadly in terms of the work methodologies and outputs. They will be required to work with the PMU to ensure adequate citizen and stakeholder engagement in their work programme.

#### **ESMP Budget**

The following is an approximate budget for implementing the ESMP by the PMU, based on the tables in Section 6.2 and the responsibilities detailed in Section 7.2.

Budget Item	Detail	Timeframe	Cost Estimate (USD)
Stakeholder consultations	For each project island: Catering, venue hire, media, materials, travel and accommodation, translation and interpretation services, etc.	As per SECP repeated for each project island	40,000
ESMP Training for Project Teams	Travel and accommodation to Kiribati, catering, venue hire	On finalization of ESMP prior to commencement of works	15,000
Disclosure of safeguards instruments	Translation, report production, distribution	Prior to start of works	4,000
GRM related costs	Personnel, communication, transportation, office support costs	All of project implementation	5,000
Monitoring and Reporting	Non-staff costs: logistics and report production	All of project implementation	5,000
	Estimated Total Budget		69,000

## **ESMP Training**

The PMU and project teams will require training to ensure effective implementation and oversight of the ESMP.

Areas recommended for PMU training include the following –

- Adaptation Fund safeguard policies, in particular those triggered and relevant to the Project;
- Roles and responsibilities of different key agencies in safeguards implementation;
- How to effectively integrate the ESMP into project management, implementation, monitoring and reporting;
- Management of the GRM;
- How to facilitate meaningful community consultations;
- Integration of the ESMP and safeguard specific clauses into the contract and bid documentation.

On-going support will be provided by the IE for the duration of the Project.

## Annex 1: Minutes of Consultations

#### **PROJECT PLANNING MEETING 10/0919**

- Confirmation of final submission in December 2019.
- Office of President looking for a form of accountability system included in the outputs. Communities need some level of accountability for the upkeep of the infrastructure once it is handed over.
- MIF interested to know if there a way of having standardised method of managing water across all islands. MISE does have some standardisations in design and specs for hand pumps, solar pumps and desalination plants. MISE would like this project to use the same pumps, pipe systems, etc to make it easier for maintenance and procurement, etc. Previous projects haven't procured according to the MISE specs which has caused problems with construction and maintenance.
- MISE helps with or leads the water assessments. Construction works can either be contracted out or done with a MOA with the community for them to contribute the labour. MISE really wants to supervise the work through their outer island water technicians.
- (NB: No talk during the meeting of building in redundancy into the solar pump systems with a manual pump for time of solar pump outage)
- MIF is aware that GoK needs the ability to forecast rainfall, but we need to be mindful that this is a water project, so the balance needs to reflect that.
- MoH: Environmental services within MoH is mandated to undertake water quality monitoring and has recently been expanded to include chemicals. Outer island monitoring is already undertaken on the KIRIWATSAT sites. They also have baseline data for the islands. Budget is severely limited for outer island visiting and there is no scope on the island for the MoH rep to undertake e-coli testing or to take samples and send back to the lab on Tarawa.
- Sea level rise and climate data is already collected but improved methodology from this project could benefit other departments.
- Water technicians on outer islands collect salinity once a month and report back to MISE. Good potential to link up with MoH but the challenge is bringing the water back to the lab on Tarawa. Need to look up whether there is a simple and affordable field test kit low tech.
- MoE do water quality testing but mostly around landfills. Then they link up with MISE and MoH monitoring for coastal water quality for poor sanitation, but this is hampered by budget.
- MISE has trailed field test kits and they are good, but they can be expensive. MISE would like to explore this, and it is on their horizon. The mandates for different monitoring parameters of water quality is spread across different ministries. Need to be mindful of stepping on toes.
- Office of President sees the value in coordinating these efforts. Possibility that a subcommittee can be formed, and OP is trying to set up water quality subcommittee. This would then feed into a central database which is already in existence.
- MIF would like to see this integration of water quality monitoring trialled on this project as a basis for upscaling.
- Accountability: On the completion of the Project, the infrastructure is handed over to the community who take ownership of the system. On handover it belongs to the community.
   There is currently no reporting or monitoring requirements back by the community once project is completed. There is a signed agreement between government and

communities but there isn't a follow up. Links into sustainability of the Project. OP thinks there might be value in looking at some sort of performance ranking of communities to feed back into GoK decision making criteria when assessing which communities to provide future funding opportunities.

- Maintenance: Currently the community must source funds to maintain the equipment under the MOA. It is difficult to ascertain if this works. They need trainings in keeping their commitments. The current system in place is inadequate. Maintenance relies heavily on financial support. MISE is trying to move away from that. Desal project on Tarawa is proposing to pay to collect water but it is difficult on the outer islands different scale of cash economies. Pay per use is putting equitable access at risk. An innovative system which can be trailed is the idea to barter/trade with fish or copra bought to Tarawa for sale to fund maintenance.
- **Behavioural Change:** UNICEF are doing behavioural change for WASH but just in schools on the outer island. KIRWATSAN didn't do this very well. Needs a strong strategy. Implement little games, jingles, slogans, etc. Link in with UNICEF and women and youth ministry which had a program in the past but ran out of resources. UNICEF might have a handle on what is needed, where their gaps are. Min of Women are in perfect place to provide linkage).

#### ABAIANG ISLAND STAKEHOLDER MEETING 11/09/09

- KIRIWATSAN II always had delayed implementation. Big delay between getting the
  materials from Tarawa to the island. Delays were also from the community side related to
  motivation of community to provide free labour which takes them away from their work
  and other priorities at home.
- 50% of KIRWATSAN II projects are not yet started due to the lack of labour so now that the project has finished, the materials have been left with the communities.
- An MOU was signed by the chairperson of the village agreeing to the free labour, but implementation was difficult to do as there was resistance from the workers. (perhaps no buy in from the youth during consultation – the old men make the decision and expect the youth to do the work).
- No villages have any completed water extraction under KIRWATSAN II.
- Another reason for lack of motivation was using ground water from a village with a good lens to supply a village with a poor lens means that the work had to be undertaken in the village with the good lens and those workers weren't as motivated as the recipient village as they didn't have an urgent need and there was no pay.
- Materials stored very poorly on Tarawa, so cement had hardened, and some materials were missing.
- The KIRIWATSAN II supervision structure was poorly designed with one supervisor for the whole island and they weren't based on the island. They would come, give instructions and go. Often when they came back the work hadn't been done properly and so they would have to demolish and start again. Supervisor didn't provide correct training. There was no upskilling of the community through this project.
- The community would like the workers on this project to be paid.
- There is a need to find a way to supervise from within the community.
- Digging wells in areas of hard rock is difficult and creates injury which is another factor in lack of motivation for this unpaid work.
- Community would like to have a mechanical tool to help them, maybe a petrol driven jack hammer?

- Compost toilets have been installed in one out of 6 planned villages. They were built and completed but are not used. They have been built in a very public location between the road and the maneaba, so it is very visible when someone must go to the toilet which is not culturally appropriate.
- Suggestion from the floor is for there to be multiple supervisors which can work in several villages at the same time this will create a competitive atmosphere to push forward completion. This worked on an outer island clinic building project in the past.
- The Committee for Sanitation also don't want to handle the compost materials to transfer it to the secondary container. Not culturally appropriate to handle other people's waste material.
- 2015 USAID water project on Abaiang was very successfully completed it was a pilot project in 4 sites, just on this island. It was installation of water tanks with their own catchment and installation of Tamana pumps along with covering the wells. No solar pumps were installed. This project is a good success. A drought management plan for Abaiang was also written for this project (USAID and SPREP)
- For water infrastructure, maintenance requests come to the Island Council and delegates it to the water technician for repairs.
- KIRICAN installed rainwater catchments for 3 villages which are used for drinking and cooking.
- Mosquitos do get into water tanks and people either boil or filter larvae out of the water.
- No separate consultations were held for women or youth under KIRIWATSAN II. They need to hold consultations outside the maneaba system.
- Men fish, women glean, women cook, both genders collect water.
- Fishing generates income by sales on island or sales to the CBBL (central sales fisheries project)
- Women can co-share land, but men have decision making roles over the land as per their traditions
- Women tend to let men lead but they can raise their voices if they feel they need to. Traditional roles are starting to shift, and women are now starting to be able to go and represent their husbands (or their families if there is no husband) at meetings.
- There is a tradition and water policy which has a stated 30m set back area from wells (land use management). Water technician and health rep advise on the placement of the well and land use around it. There is no follow up monitoring on the land use management.
- Villagers boil well water, but they don't boil rainwater.
- For privately owned wells, there are informal arrangements which allow those without water to access it. No formal arrangements in place, just these agreements. If there are problems down the line, then the community can see the need for a lease.
- Formal agreement should be in place prior to any installation.
- Some of the KIRIWATSAN II installations were on private land where the informal agreement was with the land's caretaker rather than the landowner so after the project finished the landowner was going to take ownership of the well. KIRIWATSAN wouldn't let the community select a different site to avoid the conflict. Critical to work with the landowner rather than a caretaker.
- Schools and churches have communal tanks which are used in times of drought. In 2018 one village ran out of drinking water this lens is thin. The villages over thick lens only had a small saline impact and is still drinkable. There are 3 villages in the vulnerable thin lens zone.
- Emergency water is transported in buckets on bikes, some people have trailer or truck transport. There are hand and motorbike trailers.

- Application is in for rainwater tanks for emergency use in all village schools and churches. Application is in with the president's office under the disaster fund.
- KIRICAN did free labour with the promise of a bonus on completion. Project completed but no bonus ever appeared.
- A good thing to try and pilot would be to bring in potential candidates for supervisors from future islands to join any training and upskill them before the GCF funding rolls out.
- The procurement for KIRIWATSAN was very disorganised.
- Chartering cargo vessels is a better option than relying on the government ferry to transport materials.
- Laydown sites for storage are the responsibility of each community.
- Cargo is transferred to shore by tender.
- Supervisors tend to be contracted rather than MISE staff.
- Community needs to be able to nominate the supervisor or foreman.
- Aggregates sometimes need transporting so advance notice is needed to coordinate trucks. There are around 20 trucks on the island. Aggregates are donated as a community contribution. Hand tools for extracting aggregates are in shortage and must be shared with other villages. Communities need: generators, hand tools, etc. KIRIWATSAN put a lot of emphasis on community contribution.
- Funds for maintenance works come from the community rather than having a budget allocation from the Island Council.
- If community can't raise funds, then they escalate to IC and if they can't help then they escalate to MISE.
- Community needs to be included at steering committee or national level. We need to capture their input.
- Island Council has taken on the role of overseeing the leftover KIRIWATSAN projects therefore IC need to be consulted throughout implementation. We must leave behind a strong capacity to build and supervise otherwise wasted opportunity and not sustainable.
- Leaves in the gutters contaminate water and people are getting sick so they boil that contaminated water. Cleaning the gutters is complicated and involves breaking guttering apart.
- Most wells on Abaiang have Tamana pumps and are covered so the water is good.
- Each house on the USAID project was given materials for Tamana pump and well covered. If the house didn't have a well then, they had to dig it first.
- Tamana pump can abstract from a good distance.
- Solar pump has problems because it keeps pumping regardless of water lens conditions. Tamana pump can be more easily managed.
- Manual vs solar: Community would prefer hand pumps to overhead tanks and then gravity fed.
- 'Abaiang' pump can be used as a backup if the solar pump is broken.
- MISE has the designs for Tamana and 'Abaiang' pump.
- Prioritise wards within villages which have weaker lenses (some villages are split over a varying lens)
- Previous projects allocated solutions which were not the expectation of the communities e.g. people with good freshwater given tanks when another village with bad lens didn't get tanks.

#### MAIANA 12/9/19 ISLAND STAKEHOLDER MEETING

- 10 community members, 9 of them women

- Maiana has 1 main village with 12 wards.
- KIRIWATSAN I undertook water assessments and installed some rainwater tanks. 10 were planned and only 2 haven't been completed.
- Under KIRIWATSAT II 9 wards were targeted and only 5 have been completed.
- There is one construction supervisor, but he is not based on the island and this has slowed down the construction progress.
- There has also been a problem with some materials being taken from the islands stockpile site and being used for other things. It has taken time to get the missing items back so that has also contributed to the delays.
- 10 villages were identified for composting toilets, but most have not been completed as they are still working on the water systems as the priority.
- There needs to be more foremen on the island, there is only one.
- There were consultations during the design phase. The expectation was for more foremen to be recruited. Mostly consultations were about the community donations but not on other aspects of the project or the designs.
- As a priority they would like ground water in places of good water lens and rainwater catchment installed in places with poor ground water resources.
- Ideally the island community would prefer a desalination plant.
- Hand pumps are preferable to solar pumps for the community members
- There is a solar pump that was installed by MISE and it was working well.
- KIRIWATSAN II also installed a solar pump but it different brand and specs to the one that MISE installed so there is no institutional knowledge over how this pump will perform.
- 3 wards were not covered by KIRWATSAN II. 2 of these 3 wards currently get water from a bush well but this is on another wards land, so they share resources. This is working OK now but, in the future, there is no guarantee that they landowners or their children may be looking for this to be leased as there will be increased pressure on water resources. There is no long-term security over access to the water.
- For repairs to the hand pumps, this is easy and cheap to do and is the responsibility of the community. The solar pump comes under the remit of the water technician and MISE arranges and funds the repair of that.
- The cash economy on Maiana is fish, copra and handicrafts.
- The mayor of the island is female. She can make decisions for the island council and then they then send these decisions to the old men organisation for discussion and 'approval' and then the maneaba issues the instructions to the community to follow these decisions. The mayor cannot make decisions in the maneaba but can influence them.
- There wouldn't be a problem with women being foremen/supervisors on this island.
- For the project and any consultations, it is important to follow the correct protocol which is first the Island Council and then the communities (including old men) and have separate consultations for women and for youth.
- LDS church have also installed a rainwater catchment system on the island in 3 wards in 2016. It is a community water source with its own catchment system. Community assisted with the construction.
- They have had outbreaks of diarrhea in July this year, eye infections after heavy rains and skin diseased all linked to water borne disease.
- There is an Island Project Officer engaged by the mayor and paid for by MIA. Possibly train women to undertake safeguards monitoring and coordinate through the IPO and mayor for reporting.
- Manual labour is suitable for men, and other types of non-physical work for women.

- In terms of sanitation, a septic tank system is preferred and is based on the information they got from KIRWATSAN I UNICEF sanitation work.
- SCT have been completed in some wards but are never used.
- The 30m well head buffer is well known about and used to be adhered to but not so much anymore.
- UNICEF WASH project was carried out in schools but was not extended into villages so good sanitation practices are not followed up at home.
- Areas of good ground water lens have their own wells per household, areas with poorer resources share wells between a few houses. They would like to have the project consider interventions at the household level rather than just the community level. They would like each house to have their own tap access to water (preferably a covered well and hand pump).
- During times of drought the wards have the option to go to the furthest ward which has a
  very good lens and take their water from there. They haven't yet reached the stage where
  they have needed to do that.
- KIRIWATSAN did install new wells on private lands with no formal agreement with the landowner in place.
- The KIRWATSAN project installed a solar pump system on a new well concrete cast well with gallery system. The well is uncovered. No hand pump back up on the solar pump in case the pump fails. The tank is on a tower so there is no way to tell what the water level on the tank is, but a float switch has been installed so the tank won't overflow. The pump is different to what is normally used so it is untested in this context. The tank has enough pressure to feed 7 taps. Land issue isn't dealt with, system is on private land and there is no agreement in place with the landowner over permanent access.
- The KIRIWATSAN rainwater catchment designs are very poor quality and isn't properly done.
- Complaints from the community about being expected to provide unpaid labour when they have their own income generating work to do.
- Maiana has a much more traditional system of leadership compared to Abaiang therefore
  it is easy to neglect the communities' input. More difficult to get them to speak confidently
  as there is a greater influence of the maneaba.

#### KURIA 13/9/14 - INTRODUCTORY MEETING

- KIRIWATSAN I installed 6 x 10,000l rainwater harvesting systems on the island, one per ward. These systems are working well.
- The island is currently in a 2.5-month long drought, the coastal edge of the lens has become saline but the lens in the centre of the island is still good.
- People have started relocating to their land in the centre of the island to live close to the secure water resource. People can only move inland if they have land there.
- There are several ponds in the middle of the island, some large but most are small. The large pond is brackish and was created from aggregate extraction for the runway. The smaller ponds are old plantations, but they are brackish now.
- Fishing and Copra are the main cash generators.
- The community's preference is to have ground water distributed from the centre of the island out to the coastal wards.
- There is a more progressive governance system like Abaiang than Manaia.
- The Sodis project outreach is a joint awareness project between MISE and MoH

#### KURIA 14/9/19 - ISLAND STAKEHOLDER MEETING

- One island/village with 6 wards.
- Currently in the community's rainwater is the primary source of water and ground water is secondary.
- The fresh ground water is in the middle of the island, but most people live in the coastal area.
- KIRICAN designed a system on the island which is extracting water from one well in the middle of the island, pumping it to a header tank and distributing it to houses via gravity. So far this is connected to 4 homes but there are about 40 houses in the ward. There is no back up hand pump built into the system. No training was provided to the community. The materials arrived onto Kuria, but the project team didn't come so after several months the community mobilised to build and install the system themselves, with no training.
- KIRICAN didn't develop the project through MISE or the water technician.
- Community are waiting on the arrival of more materials before they can connect more houses to the tank but there haven't been any calculations done on how may houses the tank can feed with the pressure it generates.
- MISE has an improved standardised version of this header tank system which used multiple header tanks to move water to the coastal areas and gravity to move the water between the tanks. Good way to transport water across distances and only relies on one pump at the well.
- Only a few houses in Kuria have roofs suitable for catchment. KIRIWATSAN I installed one tank per village which isn't enough.
- If the rainwater gets contaminated from leaves, or other matter then the rainwater is emptied, and the tank cleared. Waste of very valuable water.
- Other villages drink 'dirty' rainwater and don't get sick so maybe they have some 'immunity'.
- In the past a well set back from 300m the village used to provide good water during dry spells. About 4 years ago that well became brackish and now the community needs to walk an addition 200m to good ground water lens.
- Previous water projects have come and put tanks on churches, but this has led to control
  measures imposed by the church over when the water can be accessed and by whom.
   No equitable access if you use the churches.
- The KIRICAN solar system has an informal involuntary agreement with landowner. There was a plan for a formal agreement to be signed however as the project managers didn't come to Kuria to install the system, after waiting 5-6 months the community went ahead and constructed without KIRICAN and therefore without the agreement in place.
- One ward does have a communal area on which they built a maneaba but that seems to be in on the island for communal areas.
- Other projects have installed water tanks etc on government leased land such as schools, but this usually comes with obligations (e.g. pay for water to raise money for school) so it isn't equitable access.
- Men fish and women/children collect water but if the men aren't fishing then they collect water too.
- There is the potential to empower women through activities like safeguard monitoring, but the more technical/maintenance roles are more traditionally male.
- If there is a husband in the family, then he will represent the house but a woman without a husband has a voice.
- Woman have a role is collecting and cutting copra. The price of copra has been doubled by the government, so it become a significant industry in the outer islands.

- Training: there is a demand for training on how communities can effectively manage their water from the source through to storage at home linked into hygiene and water safety.
- Tamana pump training is also desirable: building, installing, fixing, and covering well training for both men and women. The water technician has this knowledge already so we can come and train to build capacity and then the water technician can supervise the implementation at ward and household level.
- Ole men and youth work well together.
- Women and old men training to share water knowledge and training. The old men don't hoard knowledge.
- KAPIII installed a Tamana pump in one ward for 20 houses but it from the coastal wells not from the inland. Some of these wells are good for drinking, some just good for laundry.
- The community mostly practice open defecation, but they are aware of the potential contamination and are interested in exploring options.
- There is one composting toilet built at a school, but it is not used as there was no training. It is understood that the compost can eventually be used but this is culturally taboo, so it isn't appropriate. Burying it seems to be acceptable to the community. It is also potentially acceptable for moving the materials from the chamber to the secondary unit. The community are willing to explore the options of composting toilets. Location of toilet can't be in the community areas.
- UNICEF KIRIWATSAN II introduced the concept of dry pit toilets using ash. At least one family built one under their own motivation and it was working well. There was no smell. They stopped using it when they got a flush toilet.
- UNICEF WASH primary school program is planning on rolling out on Kuria in the future.
- Q: There is an interest in learning more about the composting toilets, but they have concern about placement as they are often put in inappropriate places. A: community have full say in selecting final options and sites. Project team provide options based on science and community makes final selection.
- Youth representative requested that there is no limitation placed on numbers of participants for trainings as when this happens, it is always the youth who miss out on the places and people in the trainings often don't share the knowledge they have learned.
- To Kuria, the success of the project would be that everyone has access to clean water leading to a reduction in the instances of water borne diseases and a good system in place for the maintenance to ensure sustainability. Improving the health of kids in school and the community.

#### SOUTH TARAWA DEPARTMENT OF LANDS AND NATURAL RESOURCES 17/9/19

- GoK land rates are set and reviewed every 3 years.
- Process for getting lease is:
  - 1. Identification of correct landowner with the Island Councils Court Clerk
  - 2. Consultations with landowner.
  - 3. Landowner works with the islands magistrate to determine the boundary of the land to be leased.
  - 4. Court Clerk minute the boundary determination and Island Council writes to LNR to request a land survey.
  - 5. Land surveyors sent to the island to do the survey on the identified subdivision (AUD\$34 per landowner parcel). The survey is normally paid for by the landowner but MISE or the project can expedite the survey process by paying for the survey

- team travel and daily allowance (pre-determined rate set by LNR) and the survey itself.
- 6. Land surveyors also record all food bearing trees on the subdivision which might be removed as part of the construction. LNR has the set rate for the different species.
- 7. Survey team pass the coordinates to the cartography to produce map.
- 8. Lease is issued for signing and needs to be sent to the Island Council to be certified and returned to LNR to be lodged.
- 9. Land payment clerks calculate lease rate and enter into automated system for annual payment to the landowner.
- Once the survey team returns to LNR, it normally takes 2-3 weeks to process but it is best for the project to allocate around 4 months from the time the survey team arrives on the island for the whole process, just to be sure.
- The same lease process applies to MISE if they want to establish a water reserve.
- Best to maximise efficiency by getting the survey team out when all required boundaries have been defined so the survey team can do all of them in one go.
- Island councils can also lease lands. Island Councils can enter into lease agreements for public spaces such as sports fields. Use the same process as described above but the lease holder is the Island Council and they pay the rates.
- Retrospective leases that were discussed in parliament for water security leases are the responsibility of MISE to process and must go through the same process.
- Voluntary donation has been done formally for water security before through KAPIII in North Tarawa. Same process as above but at the 'lease issued' stage, there is a modified agreement (maybe like an easement?) signed instead. It would still need to be formally signed and lodged, maybe with the Island Council Court Clerk. Check with the WB KAPIII project to see the actual template they used for the voluntary donation agreement.
- The water reserve in South Tarawa is a paid lease system rather than voluntary donation.

### UNICEF KIRIBATI AND UNICEF NZ 19/9/19

- UNICEF led the sanitation elements of KIRIWATSAT I which we have hear good things about in the outer islands during this mission.
- The main approach they adopted was to create triggers within the community and with individuals so that the community can identify their own problem areas that need solutions.
- Triggering was done by mapping areas of open defecation that families use in relation to their household to demonstrate that people were using a very large area to defecate. They also used walking transects on the beach to record human faeces.
- These are very important and very visual tools for helping to open people's eyes to the reality of the extent of the problem.
- After seeing the extent of the problem and being triggered to solve it, UNICEF sat with the community to come up with action plans.
- Liked the mapping and transects to food and water contamination through some very emotive experiments that triggered disgust at the current situation which is critical to starting to achieve behavioural change.
- UNICEF then provided the communities with chainsaws and local engineers made their own designs for toilets.
- They gave the communities the tools and the knowledge to create their own toilets.

- Community action plan also includes hand washing basin in the toilet areas
- After 3 to 4 months of use by extended family, the pit latrines start to fill up, so they need to dig another one. After a year or two, without continual support and follow up from the project, they slipped back into their old habits.
- Colour coding and environmental parameter tools were provided to help the communities select the appropriate solution for them.
- Some villages realised that composting toilets were the only option for them, but this brings about a lot of questions and potential failures.
- There is a preference for pit toilets with a pour flush system.
- For this project there was a suite of tools produced: toilet risk management tools, rainwater harvesting, etc.
- Engagement was undertaken on all these manuals they didn't realise that they rainwater harvesting system was a 'living' system.
- Some communities started to develop their own rainwater committees. This led to them starting to make rules about management of rainwater during times of drought e.g. no bucket collection, only teapots.
- UNICEF were also involved with KIRIWATSAN II in training. Lesson learned from that project is continuous training and engagement is critical. Follow up is needed and must be continual.
- Training for SCT on Xmas island but after 10 years only one of those toilets is still in use. No person was mandated to follow up on them. Behaviour change must be continually followed up on.
- Lesson is that they weren't there to support the community throughout implementation.
- Sanitation change needs someone to have this role and responsibility on each island.
- Using leaves as the bulking agent on some islands.
- New project is branching out to other support systems and is using a 3 start criteria rating, one of which is no open defecation and WASH governance run through the Island Council.
   Trying to establish focal point on the islands to fill that gap in responsibility.
- There is a Pacific WASH Resilience Guidelines which have just been launched in Suva. Water Safety Plan tool
- MoH/GEF on Kiribati have a joint project which has seen 3 porta-labs purchased to support Public Health
- UNICEF have a small component about bringing various ministries water quality monitoring together.
- UNICEF are doing some retraining with MoH.
- UNICEF are also setting up a steering committee with many of the same members as ours would have.
- There are online tools that we can access for this project: Community Led Total Sanitation and Water & Faeces Tools

# **Annex D. Risk Management Plan**

Project:	Enhancing the resilience of	the outer islands of Kiribati								·	Project Number:				
Date of Development / Last Review:				Di	ate of Next Revie	ew:	September 2020				Country:	Republi	of Kiribati		
Program Manager:	TBC										Sector/s:				
Objective/s:															
•			Has this risk		ting before any	controls			Proposed Treatments	Person(s) Responsible	Implementation Date	Target rating when Proposed			Does this risk
Risk Event - what could happen	Risk Source - what could cause the event to happen	Risk Impact - what would happen if the event occurs?	occurred in this program?	Likelihood (refer to matrix)	Consequence (refer to matrix)	Risk Rating (refer to matrix)	Existing Controls (what's currently in place?)	Overall Control Effectiveness	(If no further treatment required or available, please explain why)	for Implementing Treatment/s	for Proposed Treatment/s	Likelihood (refer to matrix)	Consequence (refer to matrix)	Risk Rating (refer to matrix)	need to be escalated?
Institutional Risks															
Delay in recruiting appropriately skilled staff and continuity of staff	Lack of skilled professionals in the country	Project may be delayed in commencement due to lack of resources	No	Likely	Moderate	High	No existing controls, however recruitment processes follow Government of Kiribati guidelines	Partly effective	Additional advertisements in a number of different countries in both employment sites and industry associations. Also utilise advertising through LinkedIn and ask contacts to promote job through their networks.	Executing Agency	Depends on allowable commencement date of project team	Likely	Moderate	High	Yes
High turnover of staff members in project management unit may negatively impact on the delivery of project activities	Lack of resources to deliver role requirements; better job offers elsewhere	Reduced capacity of Project team; Loss of project knowledge; Delayed delivery on Project activities	No	Possible	Minor	Moderate	All project-related staff positions are recruited at rates outside of Government of Kiribati staff rates	Effective	Positions are recruited at rates as per Government of Kiribati project staffing guidelines; incentives e.g. training and development provided to personnel	Executing Agency	Ongoing	Possible	Moderate	Moderate	No
enable the Project to work effectively on the outer islands	Constraints in the political environment and coordination at national and island level, and / or poor relationship building between the project and national and island level	Project delays; inability of the project to undertake evidence base and implement interventions	No	Likely	Major	High	GoK mechanisms for working in the outer islands i.e. Ministry of Internal Affairs are in place. There is no coordination / relationship mechanism for the project at this time	Partly effective	Project will work through the GoK and Outer Island mechanisms; community engagement and participation will be a priority	Executing Agency	Ongoing	Possible	Moderate	Moderate	No
Reputational risk for the Executing Agency and Implementing Agency	Poor implementation of project activities in the outer islands; lack of proper and effective community engagement; political agendas change	Project delays; loss of faith from the GoK and Outer Islands in the project; Project mentioned in Parliament	No	Possible	Moderate	Moderate	MISE is experienced in working on the Outer Islands and understands the internal systems; relationships at the national and outer island level are in place	Partly effective	Project will establish and maintain continual feedback processes between the outer islands and GoK; joint decision-making framework is being developed under the project; outer islands are to be involved / consulted in all aspects of the project	Project Management Unit	Ongoing	Possible	Minor	Moderate	No
Government level	New Government and/or change in Government priorities	Reduced support from Ministries and outer islands for the Project	No	Possible	Moderate	Moderate	The project currently has the support of the GoK and strong communication channels are in place between the relevant Ministries and Cabinet; the project is assisting the GoK to meet the KV20 vision	Effective	The project will ensure Cabinet is provided with regular updates on progress; the findings from the project (e.g. socio-economic benefit analysis) will provide core evidence of the importance of such projects in the outer islands	Project Executing Agency / Project Management Unit	Ongoing	Possible	Minor	Moderate	No
challenging due to inputs from	Change in policies, increased interest in the project from sectors	Project implementation could be delayed or slowed whilst decisions are made	No	Possible	Moderate	Moderate	There are no current controls for this risk	Uneffective	Open communication pathways between the project and Ministries / Government provide regular updates. Project Steering Committee is established and provides an avenue for inputs from sectors and interested parties	Project Manager	Ongoing	Possible	Minor	Moderate	No
	Poor quality partner M&E systems; partner competency deficits prevent the timely establishment of relevant baselines	Project is unable to validate results in a manner that demonstrates progress against targets	No	Possible	Minor	Moderate	Systems are currently not in place for the project	Uneffective	M&E plan is developed as part of the project plan and will be ne/wew upon implementation during the inception phase. Greater engagement between the IA and EA to build M&E capacity. Establishment of M&E Officer position within the Project Coordination Unit. Project is designed to include baseline and regular tracking and reporting.	Project Manager and M&E Officer	Ongoing	Possible	Minor	Moderate	No

	1			DI-	Risk rating before any controls							Target rating when Proposed			
Risk Event - what could happen	Risk Source - what could cause the event to happen	Risk Impact - what would happen if the event occurs?	Has this risk occurred in this program?	Likelihood (refer to matrix)			Existing Controls (what's currently in place?)	Overall Control Effectiveness	Proposed Treatments (If no further treatment required or available, please explain why)	Person(s) Responsible for Implementing Treatment/s	Implementation Date for Proposed Treatment/s	Likelihood (refer to matrix)	Consequence (refer to matrix)	Risk Rating (refer to matrix)	Does this risk need to be escalated?
Project Risks		•													
Project roll-out in the outer islands is delayed	Government of Kiribati fails to agree on the target outer islands in a timely manner	Delays across all activities	No	Possible	Major	High	Cabinet will determine which of the three outer islands the project will be implemented across; the project design incorporates a 12-month scoping period to allow for delays and for the project to build the platform needed for effective implementation	Partly effective	The GoK will determine the islands, however the Project will support the GoK in the decision-making through provision of information including possible selection criteria	Executing Agency	Ongoing	Possible	Major	High	Yes
	A natural disaster or inclement weather	Potential delays to the whole project depending on the impact of the disaster and location. Delays across activities due to weather conditions delaying transport or ability to undertake fieldwork	No	Possible	Moderate	Moderate	GoK has an early warming system in place however there are no controls in place for the project if this leads to delays	Uneffective	The project will work closely with KMS to monitor any events and provide mitigation actions at the time	Project Management Unit	Ongoing	Possible	Moderate	Moderate	No
Failur to engage effectively with stakeholdern and achieve stakeholdern and achieve implementation of activities	The activities in the outer slands are developed and implemented without appropriate input from relevant stakeholders	Lack of stakeholder "buyin' into the evidence-based findings and water and sanisha to the stake of the sanisha to the stake into the stake of the stake of the activities, procedures etc.	No	Likely	Major	High	The project has consuled with three outer lained stakeholders during the planning process. Further stakeholder consultations are also built so the scoping phase under implementation. Furthermon, a Community Engagement Plan will be developed for each island outling how developed for each island outling how a community of the control of	Partially effective	In addition to existing controls, strengthened coordination mechanisms and engagement as outlined in the project logframe and as per the existing controls	Project Management Unit	Ongoing	Possible	Major	High	No
Endorsement of interventions in outer islands may take longer than expected	The island and national political environment does not enable the tumaround time for approval of interventions or any necessary policies and procedures	Interventions are not agreed to with communities; Policies and procedures are not endorsed; delay in implementation of activities	No	Possible	Major	High	There are no current controls for the project	Uneffective	The priject is designed to ensure at sectors of the community are engaged in consultations and decision-making as per the cultural appropriateness through the Community Engagement Plans. Gender Action Plans, ESM Plan and in the project activities work programmes. The national Government will be kept informed of progress via regular communications from the Executing Agency	Project Management Unit	Ongoing	Unlikely	Moderate	Moderate	No
Training is not customised for outer island audiences	Off the shelf" training courses do not address cultural issues and practicality of systems and available services in the outer islands, so are inappropriate and do not achieve desired project outcomes	Reputational damage to the project; wasted investment in trainings; outer island people have time away from other duties without any practical advantage or value	No	Possible	Moderate	Moderate	The project has no current controls in place	Uneffective	The project will ensure any training is appropriately framed for the audience. Training and mentoring will be ongoing throughout the fise-of-the project and not based on one-offs. The training will also focus on train-the-trainer to ensure sustainability	Project Management Unit	Ongoing	Unlikely	Minor	Low	No

			Has this risk		ting before any				Proposed Treatments	Person(s) Responsible	Implementation Date for Proposed Treatment/s	Targe	t rating when Propo	sed	Does this risk
	Risk Source - what could cause the event to happen	Risk Impact - what would happen if the event occurs?	occurred in this program?	Likelihood (refer to matrix)	Consequence (refer to matrix)	Risk Rating (refer to matrix)	Existing Controls (what's currently in place?)	Overall Control Effectiveness	(If no further treatment required or available, please explain why)	for Implementing Treatment/s		Likelihood (refer to matrix)	Consequence (refer to matrix)	Risk Rating (refer to matrix)	need to be escalated?
Financial Risks															
Funds misappropriation, comupted procurement, contract and human resource management processes	Poor contract determination processes; poor financial management systems and processes	Reputational damage to partner and the project. Resources applied to achieving project objectives reduced. Undemining in AF confidence in working with delivery partner and country partner. Possible ineligible expenses	No	Unlikely	Major	Moderate	Engagement with known partners with good reputation; Government of Kirbati financial management and procurement systems and controls are in place confirming appropriate management capacities and controls; budgets and program deliverables designed to ensure effective procurement; budget categories clearly defined; proactive monitoring of programs, budgets and acquitatis.	Very effective	No further treatment required; current arrangements appropriate to feasibility of risk management in current context	Project Manager / Finance Manager	Ongoing	Unlikely	Major	Moderate	No
Financial audits are not provided in a timely manner or show discrepancies		A lack of appropriate financial management reduces reputation of the project and Executing Agency	No	Unlikely	Moderate	Moderate	Government of Kiribati audit processes are in place	Very effective	No further treatment required; current arrangements appropriate to feasibility of risk management in current context	Project Manager / Finance Manager	Ongoing	Unlikely	Moderate	Moderate	No
Complaints on inappropriate procurement of work packages	No procurement process is in place or implemented	Reputational risk; poor delivery of services	No	Unlikely	Moderate	Moderate	Government of Kiribati procurement processes are in place	Very effective	No further treatment required; current arrangements appropriate to feasibility of risk management in current context	Project Manager / Finance Manager	Ongoing	Unlikely	Moderate	Moderate	No
Project is delayed due to delays in contracts	Contractual negotiations are slow	Project implementation delays	No	Likely	Moderate	High	No existing controls are currently in place	Uneffective	SPREP and the Government of Kiribati are experienced in contract administration and will work closely to ensure contractual negotiations are undertaken in a timely manner.	Implementing Agency & Project Executing Agency	Ongoing	Unlikely	Minor	Low	No
Activities are under-budgeted or costs increase (e.g. transportation costs)	Activities may not be able to commence or be undertaken fully	The project does not successfully meet its objectives	No	Unlikely	Major	Moderate	The project budget has been planned out in detail and the scale and scope of the project has been reduced during the development phase. Budgets have been developed to allow flexibility within the activities and the funds allocation	Effective	In addition to the existing controls, the IA and EA will work closely together during the scoping phase to realign the budgets against activities as more detailed information comes through. Ongoing discussions throughout the life of the project will also occur	Implementing Agency & Project Executing Agency / Project Management Unit	Ongoing	Unlikely	Moderate	Moderate	No

## **Annex E. Key Evaluation Questions**

#### Menu of Indicative Baseline/Situation Analysis Questions

How are Government of Kiribati and Outer Island councils currently monitoring and managing water resources in targeted OIs?

- How are Government of Kiribati and local communities currently using evidence in their management of water resources and sanitation on outer islands?
- What are the current governance arrangements?
- How are decisions currently made by Government of Kiribati, Outer Island Councils and villages?
- What are the coordination mechanisms in place among responsible ministries? What is working well and less well?

What are the existing practices in different OI contexts and among different demographic and GSI groups and categories?

- For water protection and use
- To ensure equity of access to water
- · For use of sanitation facilities
- To ensure equity of access to sanitation

What are the current knowledge levels of Government of Kiribati, Outer Island water technicians and other relevant community members related to:

- Water quality monitoring?
- The management of water and sanitation assets
- Drought response management
- · Ensuring water safety

#### Menu of Indicative Real time Analysis Questions

How effective are the processes for sharing results of scientific assessments with key stakeholders? (OI decision makers, communities, Government of Kiribati)

How effective are the community consultation and feedback processes? What worked well and less well for different groups?

What is working well and less well in activities for changing targeted behaviours? Related to ensuring safe, potable water supplies? Related to sanitation?

What is working well and less well in the early interventions/quick win solutions to secure village water safety from current infrastructure?

How effective are the quick win solutions for providing drought-vulnerable villages with access to rainwater harvesting?

How effective are the quick-win solutions?

How well is the coordinated water quality monitoring approach established by the project and involving MHMS, MELAD and MISE working? What is working well and less well? What changes are needed to improve effectiveness?

How well is the centralised data storage system for water quality monitoring working? What is working well and less well? What changes are required to improve usability?

How successful are the piloted sanitation facilities installed by the project? (see specific questions about use, operation and maintenance, benefits and changes in water quality of freshwater lenses in main proposal text)

For sectors of the community not reached through UNICEF/MWYSA-led WASH: How well are the mechanisms working for reaching these members of the community? What is working well and less well? What could be improved?

#### Menu of Indicative Real time Analysis Questions

How consistent is the messaging on WASH promoted by the alliance partners (UNICEF/MYWYSA and the project)? How could the consistency be improved?

What worked well and less well in the development of the drought response, water safety and asset management plans

In the development of these plans, how useful were the guidelines in the Community Engagement Plans and the Gender Action Plan? What worked well and less well in translation of the plans into appropriate formats, in and training on the Plans for communities and Government of Kiribati, and on linkages to the WASH program for the water safety plan?

How well are project approaches working for increasing capability of KMS to use historic, current and real-time weather and climate information to determine trends and analyse rainfall, and determine drought indicators and triggers

How well are project approaches working for increasing MISE and island water technician capability in assessing groundwater resources status and drought risk status using salinity monitoring?

How well are project approaches working for addressing skills shortages in the water and sanitation sector?

How well is the Gender Action Plan being implemented?

- What is working well and less well?
- What is going well and less well with implementation of the gender and social inclusion strategies and tools identified Gender Action Plan?
- How effectively are project activities (consultations, trainings etc.) facilitating the participation of women, youth ad vulnerable groups?
- How well are decisions related to water resource and sanitation interventions reflecting the perspectives of women, youth and vulnerable groups?

How useful was the gender inclusion training provided to key Government of Kiribati ministries (MELAD, MHMS, MISE) and other stakeholders?

How well are the Outer Island Liaison officers performing in their roles? What is going well and less well? How effectively are they engaging with women, youth and vulnerable groups? How could their roles and responsibilities be adjusted to improve effectiveness and efficiency? What further training and support do they require to improve their effectiveness and efficiency?

How appropriate and useful are the knowledge strategies and objectives and the knowledge products? How effective are the delivery mechanisms and channels? How could these be improved?

How well is the ESMP being implemented? What is working well and less well?

- How useful was the training provided to PMU and outer island community members on the Environmental and Social Management Plan (ESMP)?
- How effectively is the project handling grievances reported through the Grievance Redress Mechanism?

# Menu of Indicative Questions for End of program evaluation of outcomes and readiness for scale-up

What key lessons can be been drawn from the implementation of water harvesting and supply interventions in the 3 outer islands to inform scaling up?

- How appropriate and useful were the village and island selection criteria?
- How well did the engineering designs reflect community needs, cultural sensitivity, gender considerations, Government of Kiribati standards and ESS?
- Were the training and resources provided by the project sufficient to support ongoing operation and maintenance?

Is the project ready to scale up?

- How well have sustainability mechanisms been incorporated into the design of infrastructure?
- How well has the project supported and/or strengthened existing governance structures?
- How effective are the measures advocated/promoted by the project to protect ground water resources?

• How effective were the frameworks established for monitoring and responding adverse events (drought, water supply contamination)

To what extent has the project responded to the priorities identified through Kiribati's water harvesting and storage consultations?

How relevant and appropriate were the success factors used to guide the design of the project? Were there gaps? Based on the experience of the project, how should the success factors be reframed to help guide the scaling-up to the remaining OIs in the Gilbert Group?

How effective are the long-term options for water harvesting and supply implemented by the project likely to be?

What key lessons can be been drawn from the development and implementation of the drought management, water safety and asset management plans in the 3 outer islands to inform scaling up? What key lessons can be been drawn from project approaches for 1) increasing weather data analysis and use and groundwater salinity data monitoring and use capability of KMS and MISE and 2) addressing skills shortages in the water and sanitation sector to inform scaling up?

How have MELAD, MHMS, and MISE and other stakeholders benefitted from the gender inclusion training? What difference has it made to their work in climate change adaptation?

What are the strengths and weaknesses of data management system? What enhancements and additional functionalities will it need to support scaling up?

What is the likely return on investment on the Kiribati Outer Island Water Security Project? (A project-level cost effectiveness analysis could be used as part of the readiness assessment to support/justify scaling up).

## **Annex F. Indicative Methods for Complexity-Aware Monitoring**

#### Sentinel indicators

#### Relevance:

Sentinel indicators are the most basic way to complement a results framework-based performance monitoring system with a complexity-aware approach. The concept of sentinel indicators is borrowed from ecology where it refers to an indicator which captures the essence of the process of change affecting a broad area of interest and which is also easily communicated. For example, ecologists may designate a species as a sentinel of the overall health of an ecosystem. Plants or lichens sensitive to heavy metals or acids in precipitation may be used as indicators of air pollution. A sentinel indicator facilitates monitoring and communicating about complex processes that are difficult to study. As a proxy, however, this type of indicator provides incomplete information, and judgments about complex processes or entire social systems based on a single indicator can be dangerous. Therefore, a sentinel indicator should be used to trigger further observation or probes.

#### **Characteristics:**

The identification of sentinel indicators begins with constructing a holistic picture of the project or strategy and the system that includes results, as well as causal factors and pathways not represented in the logic model's single causal pathway. One way of developing that holistic picture is to map the multiple causal pathways and feedback loops that link the project with actors and factors in the broader context. The system map should include a diverse array of actors and influencing factors, with special attention paid to alternative perspectives and descriptions of how things work. At the strategic level, a system map might start with the narrative description of the development hypothesis underlying a development objective. The level of detail used for this will likely be greater than that included in the results framework. Special attention should be paid to assumptions underlying the theory of change because these capture the interactions between a project or strategy and the system in which it is embedded.

Sentinel indicators are placed at critical points in a system map to help monitor and inform the mutually influencing relationship between the program and its context. Several methods can be used to select or place sentinel indicators. These critical points are similar to leverage points—another systems thinking concept useful for operating effectively in a complex system. Leverage points are places within a complex system where a small shift in one thing can produce big changes in everything. There are no quick or easy formulas for finding leverage points, and many are counterintuitive. Ongoing engagement with and study of a system is critical to identifying leverage points. Sentinel indicators may not require targets and their effect on the system is not predetermined.

#### Stakeholder Feedback

**Relevance**: Monitoring approaches that privilege feedback from stakeholders or make use of participatory methods are particularly valuable in complexity. Complex aspects of systems are characterized by a diversity of perspectives about desired results and pathways to achieve results. Diverse perspectives are important for at least two reasons. First, in complexity, knowledge of the system is partial and predictability is low. Second, how actors perceive a situation motivates their behaviour. Understanding the system from different perspectives will help any single actor create a more holistic and useful picture.

**Characteristics:** Stakeholder feedback may involve a one-time measurement or an ongoing process. Examples of stakeholder feedback include citizen report cards, community scorecards, client surveys or other forms of collecting opinions. Feedback systems might track the changes

in the beneficiaries and partners that the intervention works with most directly. Alternatively, feedback may target those excluded from or marginalized by the program as a means of questioning whether the boundaries of a strategy or project have been drawn in the most useful way. It is particularly worthwhile to involve partners, beneficiaries, and other stakeholders in redefining indicators or criteria of success.

Collecting stakeholder feedback can be challenging. Sampling errors may include failure to properly identify the relationship between a respondent and an intervention, or capturing the responses of dominant individuals or groups only. Obtaining feedback may be costly and logistically or technically difficult to achieve. Measurements can be misunderstood and misreported. For example, when citizens report reduced corruption, does it mean that incidents of corruption have actually declined, or that corruption has simply gone underground or shifted to new practices? Despite these challenges, the collection of stakeholder feedback is worthwhile because it provides information that is especially valuable for dealing with complexity.

#### Sources:

DFID. 2015. Beneficiary Feedback in Evaluation. <a href="http://r4d.dfid.gov.uk/pdf/outputs/Evaluation/Beneficiary">http://r4d.dfid.gov.uk/pdf/outputs/Evaluation/Beneficiary</a> Feedback in Evaluation.pdf

USAID. 2016. Discussion Note Complexity Aware Monitoring. <a href="https://www.usaid.gov/sites/default/files/documents/1865/201sad.pdf">https://www.usaid.gov/sites/default/files/documents/1865/201sad.pdf</a>

#### **Outcome Mapping**

**Relevance:** Outcome Mapping (OM) is more comprehensive than stakeholder feedback for capturing the complexity overlooked by logframes and results frameworks and can identify changes in practice and behaviour before these would be apparent in a corresponding performance indicator. OM recognises that a project's influence lasts only for as long as the project is running, making it difficult to attribute resultant change in those influenced directly to the actions of the project itself.

**Characteristics:** OM is essentially about identifying progressive changes in practices and behaviours considered relevant for the achievement of results and, monitoring whether these are actually taking place, while also scanning for unexpected changes. OM provides a set of tools that can be used stand-alone or in combination with other planning, monitoring and evaluation systems to:

- identify individuals, groups or organisations with whom you will work directly to influence behavioural change;
- identify and monitor behaviour and practice change and the strategies that support these changes;
- monitor internal practices of the project or program to remain effective;
- create an evaluation framework to examine particular issues more closely.

OM involves three stages: intentional design, outcome monitoring and evaluation planning. OM is modular and can be adapted to a wide range of contexts. It enhances team and program understanding of change processes and promotes realistic and accountable reporting. Comprehensive use of OM modules requires skilled facilitation as well as dedicated budget and time.

#### Sources:

Smutylo T. Outcome mapping: A method for tracking behavioural changes in development programs. ILAC Brief 7.

http://ageconsearch.umn.edu/bitstream/52517/2/ILAC Brief07 mapping.pdf

Earl, S., Carden, F., Smutylo, T. 2001. Outcome Mapping. International Development Research Centre. http://www.outcomemapping.ca/download/OM English final.pdf

The Outcome Mapping Practitioner Guide (online at <a href="http://www.outcomemapping.ca/outcome-mapping-practitioner-guide">http://www.outcomemapping.ca/outcome-mapping-practitioner-guide</a> )

#### **Most Significant Change**

**Relevance:** Most Significant Change (MSC) is a participatory monitoring and evaluation technique that involves the collection and analysis of stories describing the most important project outcomes. The method works well when adaptive management practices in different or dynamic contexts lead to diversity of implementation and outcomes. The method captures differences in development outcomes across sites and time, as well as different perspectives on the same outcomes. MSC is particularly useful when different interpretations of significant change are considered valuable.

Characteristics: Instead of measuring indicators, the method collects and analyzes qualitative data on broadly defined "domains of change." Domains of change allow people to come to a general agreement about what to track without being too prescriptive. Domains of change point to where to look for change, but not exactly what change will look like. Project staff most directly involved with each domain of change collect stories from beneficiaries, partners, or participants. Story collectors ask questions such as the following: "During the last period, in your opinion, what was the most significant change that took place for participants in the project?" Respondents describe both the change and the reasons they consider it significant. During analysis, different groups are assigned to review the stories and select those they consider most representative of significant change in a given domain of change. The group's selection criteria and analysis are appended to each story selected. The results of the first round of analysis are shared among all the groups participating in analysis, so that all groups come to understand the others' selection criteria. The process may involve another round of analysis to further reduce the stories and refine selection criteria. When used as an evaluation method, the process is capped by a meta-analysis of the selected stories and the selection criteria.

As originally conceived, MSC operates within hierarchical organizational structures. In this case, only the stories selected by the group(s) at the top of the hierarchy are ultimately designated as representing the most significant change. However, the technique can be adapted for more collaborative arrangements across various organizational structures. MSC supports critical thinking at the field level (closest to the domain of change) and encourages discussion and feedback among levels and functions in the organization, or among the various stakeholders collaborating to achieve a common objective. Selected stories are verified, often by a second site visit, before final analysis is completed. When it is not feasible to verify all selected stories, a sample may be used. Stories may be quantified in several ways to provide information on the generalizability of individual stories. Quantification may take into account relevant performance monitoring indicators. MSC is compatible with a systems thinking lens. The technique draws on the diversity of perspectives and backgrounds of those involved in a project or the context in which it is effecting change. The values and perspectives of different stakeholder groups are represented in the criteria for determining a significant change, and the analysis process makes

explicit the different perspectives on a project and its results. Boundaries are considered at two stages: when defining the domains of change and during analysis. During analysis, groups may critically consider the boundaries of the domains of change as they reflect on what constitutes the most significant outcome. The meta-analysis stage generates insights about how groups operating in the system related to the project's development objective can adjust and align their relationships to achieve significant outcomes.

#### Sources:

USAID. 2016. Discussion Note Complexity Aware Monitoring. https://www.usaid.gov/sites/default/files/documents/1865/201sad.pdf

Davies, R. and Dart J. 2005. The Most Signficant Change Technique: A Guide to Its Use. https://mande.co.uk/wp-content/uploads/2018/01/MSCGuide.pdf

Lennie, J. 2011. The Most Significant Change Technique: A manual for M&E staff and others at Equal

Access. <a href="http://betterevaluation.org/sites/default/files/EA\_PM%26E\_toolkit\_MSC\_manual\_for\_publication.pdf">http://betterevaluation.org/sites/default/files/EA\_PM%26E\_toolkit\_MSC\_manual\_for\_publication.pdf</a>

#### **Outcome Harvesting**

**Relevance:** Like MSC, Outcome Harvesting is a participatory monitoring and evaluation method that enables users to identify, verify, and make sense of outcomes with or without reference to predetermined objectives. Outcome Harvesting puts more emphasis than MSC on verification and on identifying and describing contribution. Outcome Harvesting emphasizes utilisation-focused practice, engaging the primary user – the one who requires the findings to make decisions or take action – throughout the process.

Characteristics: The design stage of the process focuses on defining actionable questions, the answers to which will be useful for such purposes as improving or modifying the intervention being monitored. On the basis of the selected questions, both the primary user and those conducting the Outcome Harvest agree on what information is to be collected and included in outcome descriptions. Each outcome description explains how a specific change agent contributed to changes in the behaviour of particular individuals, groups, organizations or institutions, and describes what changed in these social actors' actions, relationships, policies or practices. Data collection is an iterative process that involves reviewing secondary sources, collecting new evidence, drafting outcomes, and engaging with the key informants – the change agents. Monitors succinctly describe changes that have occurred in social actors and how the change agent contributed to these changes. In these preliminary outcome descriptions, they include questions for review and clarification by the change agent.

After collecting evidence of outcomes (positive and negative), the monitor works backward to establish a plausible cause-effect explanation of how the project or intervention contributed directly or indirectly, partially or (rarely) wholly, intentionally or unintentionally, to each change. The methods used are analogous to those used in forensics, criminal justice, epidemiology, anthropology, archaeology, and geology. To ensure that the harvested information is credible enough for the intended uses, as well as to enrich it with other perspectives, the monitor validates or substantiates the outcomes with knowledgeable, independent sources.

When using Outcome Harvesting as a monitoring tool, outcomes can be collected and verified as they occur. Change agents can alert monitors when significant behaviour changes become

evident. A cursory analysis of substantiated outcome descriptions may be sufficient for monitoring purposes. When used in evaluation, outcome descriptions are analyzed thoroughly and interpreted through the lenses of mission, goals, or strategies and used to answer the actionable evaluation questions. Outcome Harvesting employs systems thinking concepts. The method considers multiple perspectives about who and what has changed, when and where change has occurred, and how the change was influenced. The initial actionable questions represent the perspective of primary intended users and thus initially define what will be monitored. The perspective of the primary user is then compared with that of the change agent in the outcome description, and with the account of the substantiators. In the final stages, all three perspectives are considered in analysing and interpreting outcomes to answer the actionable questions agreed with the primary users. Relationships between actors and factors in a system are considered when determining plausible contribution of social change agents to outcomes. The boundaries drawn to delineate an outcome and its relevant context may be considered and reflected upon. Sources:

USAID. 2016. Discussion Note Complexity Aware Monitoring. <a href="https://www.usaid.gov/sites/default/files/documents/1865/201sad.pdf">https://www.usaid.gov/sites/default/files/documents/1865/201sad.pdf</a>

Wilson-Grau, R. and Britt, H. 2013. Outcome Harvesting. Ford Foundation MENA Office. <a href="http://www.managingforimpact.org/sites/default/files/resource/wilsongrau\_en\_outome\_harvesting">http://www.managingforimpact.org/sites/default/files/resource/wilsongrau\_en\_outome\_harvesting</a> prief revised nov 2013.pdf

https://www.betterevaluation.org/plan/approach/outcome harvesting

https://www.outcomemapping.ca/download/Patton-et-al\_DE-Exemplars\_OH-tool-for-DE\_ch-10%20(1).pdf

https://www.amazon.com/Outcome-Harvesting-Evaluation-Society-Wilson-Grau/dp/1641133899

#### **Institutional History**

**Relevance:** Originally developed in the context of agricultural R&D, an institutional history (IH) is a narrative that records key points about how new institutional arrangements (i.e., new ways of working) have evolved over time and have created and contributed to more effective ways to achieve project or program goals. The strength of IH is the introduction of institutional factors into the legitimate narrative of success and failure

**Characteristics:** An IH is generated and recorded in a collaborative way by stakeholders. Histories can be written by using interviews and 'writeshops' to construct a timeline, gain a clear understanding of roles and relationships, enquire into what triggers successful innovations and reflect on failures. Lessons drawn from this analysis can be used to improve performance. The dialogue that is promoted between the actors during the preparation of institutional histories can promote learning and capacity building.

When used as an evaluative study, an institutional history can be used to:

- document institutional changes and innovations in programs and projects
- · diagnose the system of innovation of which the particular project or program is a part
- highlight barriers to and mechanisms that assist change.

A good institutional history draws out and synthesizes lessons for implementing organizations and partners involved as well as for others in similar, comparable circumstances and hence

contributes to knowledge From an evaluation perspective, the essential outcome of an institutional history is a sound and insightful diagnosis of the overall system of innovation of which the particular project or programme is a part. IH can be useful for uncovering issues by:

- Describing the implementation environment
- Describing participant characteristics
- Describing implementation
- Analysing and synthesising
- Describing/ measuring outcomes and impact
- Understanding perceptions of causes
- Documenting unintended consequences
- · Checking alignment with program theory
- Self-assessment

While there is no set formula, an institutional history can usefully employ the following broad stages.

- Constructing institutional timelines
- Partner/actor inventory and roles and/or Institutional Network Mapping and analysis of how networks have changed over time
- Reviewing themes related to institutional Innovations to explore changed patterns of working.

IH often focus on innovation themes such as:

- changed patterns of working within and between organisations and other stakeholders
- changed patterns of communication among partners
- conflicts and conflict management in partnerships
- learning mechanisms.

#### Sources:

http://betterevaluation.org/resources/tool/institutional history

Prasad., CS, Hall, A. and Thummuru,. Engaging Scientists Through Institutional Histories. ILAC Brief 14 http://ageconsearch.umn.edu/bitstream/52523/2/ILAC Brief14 institutional.pdf

#### **Longitudinal Case Studies**

**Relevance:** Longitudinal case studies track, repeatedly observe and measure change in the same individuals over a period of time. Because of this they are exceptionally powerful in helping to reveal causes of problems and drivers of change.

**Characteristics:** Central to carrying out longitudinal case studies is the identification of a purposeful sample and an appropriate framework for assessing change in capabilities and capacity in these over time. An indicative framework consisting of eight dimensions is: Scanning, Planning, Focusing, Organising, Aligning/mobilising, implementing, inspiring, Monitoring and Evaluating.

#### Sources:

LeMay, N and Ellis, A. 2008. Leadership can be learned, but how is it measured? Occasional Paper 8. Management Sciences for Health.

https://www.msh.org/sites/msh.org/files/how can leadership be measured.pdf

#### **Purposeful Sampling**

Purposeful sampling involves selecting information-rich cases to study. These are cases that by their nature and substance will illuminate the evaluation question being investigated. Qualitative Research and Evaluation Methods (Patton, MQ., 2002, 2014) presents and discusses a wide range of options.

#### **Other Useful Resources**

The Evaluation Infographic: <a href="http://www.odi.org/sites/odi.org.uk/files/odi-assets/publications-opinion-files/9685.pdf">http://www.odi.org/sites/odi.org.uk/files/odi-assets/publications-opinion-files/9685.pdf</a>

Better Evaluation Website: <a href="http://betterevaluation.org/">http://betterevaluation.org/</a>

Monitoring and Evaluation News Website: <a href="http://mande.co.uk/">http://mande.co.uk/</a>

## **Annex G. Indicative Reporting Template**

## Assessment of progress against outcomes

Colour	Progress
	Exceeded
	Achieved
	Partially achieved
	Not achieved or data not available
	Not applicable or too early to initiate assessment

## **End of Program Outcomes**

Outcome	Pı	ogr ou	ess	to\ me	<b>var</b> (	ds	Summary of Achievements/Progress for Current Reporting Period <sup>120</sup>	Sources of Evidence
	1	2	3	4	5	6		

### **Intermediate Outcomes**

Outcome	Pı		ess		ware e	ds	Summary of Achievements/Progress for Current Reporting Period	Sources of Evidence
	1	2	3	4	5	6		

<sup>&</sup>lt;sup>119</sup> For each reporting period <sup>120</sup> This field can also be used for explanations, including flagging of unintended outcomes, factors which may be constraining emergence of an intended outcome etc.

# Annex H. Government of Kiribati 'No objection letter'



#### REPUBLIC OF KIRIBATI

#### MINISTRY OF FINANCE & ECONOMIC DEVELOPMENT

Phone: 686 740 21806 Facsmilie: 686 740 21307, Address PO Box 67, Tarawa Kiribati

File Ref: 2/22 Date: 20/12/2019

To: The Adaptation Fund Board

c/o Adaptation Fund Board Secretariat Email: Secretariat@Adaptation-Fund.org

Fax: 202 522 3240/5

Subject: Endorsement for Enhancing the Resilience of the Outer Islands of Kiribati

In my capacity as designated authority for the Adaptation Fund in Kiribati, I confirm that the above national project proposal is in accordance with the government's national priorities in implementing adaptation activities to reduce adverse impacts of, and risks, posed by climate change in the Republic of Kiribati.

Accordingly, I am pleased to endorse the above project proposal with support from the Adaptation Fund. If approved, the project will be implemented by the Secretariat of the Pacific Regional Environment Programme (SPREP) and executed by the Ministry of Infrastructure & Sustainable Energy.

Sincerely,

Hon. Teuea Toatu PhD

Vice President and Minister of Finance &

**Economic Development** 

#### **BIBLIOGRAPHY**

- 1. Alexander, K.S., M. Moglia, G. Tjandraatmadja, M. Nguyen, S. Larson, N.H. Trung, and R.A. Barkey. *Evaluation of Water Needs Index case studies*. in *MODSIM 2011 19th International Congress on Modelling and Simulation Sustaining Our Future: Understanding and Living with Uncertainty*. 2011. Perth, WA.
- 2. Alexander, K.S., M. Moglia, and C. Miller, *Water Needs Assessment: learning to deal with scale, subjectivity and high stakes.* Journal of Hydrology, 2010. **388**(3-4): p. 251–257.
- 3. Dahlqvist, P.S., K.; Lindhe, A.; Rosén, L.; Nisell, J.; Hellstrand, E.; Holgersson, B., Sweden. *Potential Benefits of Managed Aquifer Recharge MAR on the Island of Gotland.* Water 2019. **11**(10): p. 2164.
- 4. Dray, A., P. Perez, N. Jones, C. Le Page, P. D'Aquino, I. White, and T. Auatabu, *The AtollGame Experience: from Knowledge Engineering to a Computer-Assisted Role Playing Game.* Journal of Artificial Societies and Social Simulation, 2006. **9**(1).
- 5. Dray, A., P. Perez, C. Le Page, P. D'Aquino, and I. White, *AtollGame: A Companion Modelling Experience in the Pacific*, in *Complex Science for a Complex World*, D. Batten and P. Perez, Editors. 2006, ANU Epress: Canberra, Australia.
- 6. Dray, A., P. Perez, C. Le Page, P. D'Aquino, and I. White, *Who wants to terminate the game?* The role of vested interests and metaplayers in the ATOLLGAME experience. Simulation and Gaming, 2007. **38**(4): p. 494-511.
- 7. Falkland, T., *Kiribati Water Resources Assessment Report.*, in *Promotion of Effective Water Management Policies and Practices*2003, Asian Development Bank,.
- 8. Falkland, T., ed. Chapter 2: Climate, Hydrology and Water Resources of the Cocos (Keeling) Islands. Atoll Research Bulletin. Vol. 400. 1994, National Museum of Natural History, Smithsonian Institution: Washington D.C., U.S.A.
- 9. Falkland, T., *Tropical Island Hydrology and Water Resources Current Knowledge and Future Needs*, in *Second International Colloquium on Hydrology and Water Management in the Humid Tropics*, J.S. Gladwell, J. Fischer, and R. Vargas, Editors. 1999, International Hydrology Programme: UNESCO: Paris, France.
- 10. Falkland, T., Theme 1 Overview Report. Water Resources Management. From Vision to Action Towards Sustainable Water Management in the Pacific, in Proceedings of the Pacific Regional Consultation on Water in Small Island Countries, C. Carpenter, J. Stubbs, and M. Overmars, Editors. 2002, Asian Development Bank and South Pacific Applied Geoscience Commission: Sigatoka, Fiji.
- 11. Falkland, T., *Promotion of Effective Water Management Policies and Practices. Kiribati Water Resources Assessment Report.*, 2003, Asian Development Bank.

- 12. Government of the Republic of Kiribati, *KV20*, in *Kiribati 20-Year Vision 2016-2036*2016: Tarawa, Kiribati.
- 13. Government of the Republic of Kiribati, *2015 Population and Housing Census*, 2016, National Statistics Office, Ministry of Finance: Tarawa, Kiribati.
- 14. Government of the Republic of Kiribati, *Kiribati Development Plan 2016-19*, 2015, Minister for Finance and Economic Development: Tarawa, Kiribati.
- 15. Government of the Republic of Kiribati, Kiribati Integrated Environment Policy, 2013, MELAD.
- 16. Hejazian, M., J.J. Gurdak, P. Swarzenski, K.O. Odigie, and C.D. Storlazzi, *Land-use change and managed aquifer recharge effects on the hydrogeochemistry of two contrasting atoll island aquifers, Roi-Namur Island, Republic of the Marshall Islands*. Applied Geochemistry, 2017. **80**: p. 58-71.
- 17. Jones, P., *Estimates of proportion of land owned by the Government of Kiribati by island*, M. Moglia, Editor 2008: Melbourne.
- 18. Jones, P.R., Towards an understanding of the role of the socio-cultural order on urban management in the Pacific islands: A case study of the atoll of South Tarawa, Republic of Kiribati, Central Pacific, in Department of Geographical Sciences and Planning1997, University of Queensland: Brisbane, Australia.
- 19. James P. Terry and Tony Falkland, *Responses of Atoll Freshwater Lenses to Storm-Surge Washover in the Northern Cook Islands.* Hydrogeology Journal 2010. **18**(3): p. 749-759.
- 20. Moglia, M. and P. Perez, *Participatory assessment of water developments in an atoll town*, in *Adaptive and Integrated Water Management: Coping with Complexity and Uncertainty*, C. Pahl-Wostl and J. Möltgen, Editors. 2007, Springer Verlag: Berlin. p. 381-403.
- 21. Moglia, M., P. Perez, and S. Burn. *How complex is water service delivery in a small atoll town?* in *Pre-Proceedings of the 1st International Workshop on Complexity and Organizational Resilience*. 2007. Pohnpei, Federated States of Micronesia: ISCE.
- 22. Moglia, M., P. Perez, and S. Burn, *Urbanization and water development in the Pacific Islands*. Development, 2008. **51**(1): p. 49-55.
- 23. Moglia, M., P. Perez, S. Pope, and S. Burn, *Small Town Water Governance in Developing Countries: the Uncertainty Curse*, in *MODSIM 09. 18th World IMACS/MODSIM Congress.*, R.S. Anderssen, R.D. Braddock, and L.T.H. Newham, Editors. 2009, IMACS: Cairns, Australia. p. 3018-3024.
- 24. Moglia, M., P. Perez, and S. Burn. *Strategic and Adaptive Small Town Water Management,*. in *Proceedings of Enviro 06*. 2006. Melbourne, Australia: Quitz Pty Ltd.
- 25. Moglia, M., P. Perez, and S. Burn, *Modelling an urban water system on the edge of chaos.* Environmental Modelling & Software, 2010. **25**(12): p. 1528-1538.

- 26. Moglia, M., Water management in the developing town: a complex systems perspective, in Crawford Schoolf Government and Economics2010, The Australian National University: Canberra, Australia.
- 27. Moglia, M., P. Perez, and S. Burn, *Assessing the likelihood of realizing idealized goals: The case of urban water strategies.* Environmental Modelling and Software, 2012. **35**: p. 50-60.
- 28. Moglia, M., P. Perez, and S. Burn, *Water troubles in a Pacific atoll town.* Water Policy, 2008. **10**(6): p. 613-637.
- 29. National Sanitation Policy, *National Sanitation Policy*, 2010, Government of Kiribati,: Tarawa, Kiribati.
- 30. National Water Resources Policy, National Water Resources Policy: Water for Healthy Communities, Environments and Sustainable Development, 2008, Government of the Republic of Kiribati.
- 31. National Water and Sanitation Committee, *National Water Resources Implementation Plan*, 2010, Ministry of Public Works and Utilities,: Tarawa, Australia.
- 32. SOPAC, Report of Visit to Kiribati Islands, in SOPAC Trip Report 271 Bower, M. Overmars, Editor 2000, SOPAC: Suva, Fiji.
- 33. Thomas, F.R., *Kiribati: "Some aspects of human ecology", forty years later.* Atoll Research Bulletin, 2003. **501**.
- 34. White, I., T. Falkland, and D. Scott, *Droughts in small coral islands: Case study, South Tarawa, Kiribati*, in *IHP-V 1 Technical Documents in Hydrology 1 No.26*1999, UNESCO International Hydrological Programme: Paris, France.
- 35. White, I., A. Falkland, M. Rebgetz, M. Overmars, M. Katatia, and T. Metutera, *Development of National Water Resources Policy and Implementation Plans for the Kiribati Adaptation Program*, in *H2009: 32nd Hydrology and Water Resources Symposium, Newcastle : Adapting to Change*2009, Asia Pacific Association of Hydrology and Water Resources (APHW): Newcastle, Australia.
- 36. White, I., *Tarawa Water Master Plan: 2010-2030*, 2010, Kiribati Adaptation Programme Phase II Water Component 3.2.1, World Bank, AusAID, NZAID: Tarawa, Kiribati.